

# North Western Flood Risk Management Plan





You can get a copy of this document in other formats, such as:

- Large print
- Braille
- Audio CD
- Computer disk
- Other languages

To get a copy of this document in another format contact Rivers Agency at:

Tel: (028) 902 53355

Fax: (028) 902 53455

Email: Rivers.Registry@dardni.gov.uk Version 1: 22 December 2015

# **Foreword**

There have been a number of very significant flood events during the last ten years which have had severe impacts on homes and businesses throughout the Province highlighting the vulnerability of many communities to flooding. These are clear reminders of our reliance on our critical infrastructure so the finalisation of these Flood Risk Management Plans is to be warmly welcomed. Climate change projections indicate that we should expect more heavy rain in the future and so flood risk is also likely to increase. Add to this the fact that sea levels are rising and it can be quickly concluded that flood risk must be proactively managed across government, with meaningful engagement with communities that are vulnerable to flooding. If the weather events we have experienced recently become more common, then planning for flooding is critically important.

The EU Directive on, "the Assessment and Management of Flood Risk" was introduced in 2007 and is widely referred to as the 'Floods Directive'. This legislation has been transposed into local regulations and it sets out a systematic approach to managing flood risk. Firstly it requires Member States to carry out a national risk assessment to understand the flood hazards and, using this information, to identify the most vulnerable areas. It then requires the production and publication of flood hazard and flood risk maps for those areas. Thirdly, and most importantly for those adversely affected by flooding, is the production and publication of these Plans which set out objectives and measures to manage the risks of flooding in a sustainable way. The Directive then requires these steps to be repeated on a six yearly cycle so that there is a process for refreshing our understanding of the risks and demonstrating where improvements to reduce such risks have been made.

A Preliminary Flood Risk Assessment was completed in 2011 and this identified twenty 'Significant Flood Risk Areas'; Flood Hazard and Risk Maps for these areas were published in 2014. These two steps have considerably enhanced our understanding of flood risk and this information is already being used to educate those communities at greatest risk about their vulnerability. The focus on 'Significant Flood Risk Areas' has highlighted the need for works to enhance flood protection within a number of our principal towns and cities and this is currently shaping our construction programme and informing our bids for capital funding. Planning policies together with the detailed flood maps are key to taking informed decisions on land use planning. These Plans also outline improvements in the emergency response to flooding and how flood warning and informing engagement activities with those at known flood risk, will help communities become more resilient to flooding.

The process of developing these Flood Risk Management Plans has also been important. It has provided numerous opportunities for information on flood risk to be shared with others for discussion to take place on alternative methods of flood mitigation and for the wider impacts on the environment to be better understood.

These discussions have led to this very comprehensive document which will underpin the ongoing management of flood risk during a period when public expenditure is likely to be under continual downward

pressure.

Extensive engagement with both the public and interested parties through a number of stakeholder groups and flood forums has also enabled those whose job it is to manage flood risk on a daily basis, to understand

specific local needs. We have worked closely with the Department of Environment as the Flood Risk

Management Plans need to have regard to the environmental objectives of the Water Framework Directive

(2000/60/EC) so that both Plans achieve a wise use of resources.

Close working with colleagues in the Department for Regional Development has been required as we have

developed a shared understanding of flood risk from different sources. This has also refined our collective

understanding of the various roles and responsibilities in managing this risk. There is more work required in

this area but we have started and the formation of the new Department for Infrastructure containing Rivers

Agency, Transport NI and NI Water can only improve how we address and manage flood risk.

Importantly, we share two of our 3 river basins, North Western and Neagh Bann, with the Republic of Ireland

and the Plans have been coordinated with the Office of Public Works (OPW) in the Republic of Ireland,

through a structured programme of engagement.

We fully recognise the importance of the water environment in which we work and a Strategic Environment

Assessment (SEA) and Habitats Regulatory Assessment (HRA) have been carried out on the Flood Risk

Management Plans. This is a necessary requirement and the attached Environmental Report, SEA and

HRA documents and Appendices set out the findings.

I hope that readers find these first Flood Risk Management Plans informative and I look forward to seeing

the benefits of their implementation and further development over this initial 6-year Planning cycle.

**David Porter** 

**Chief Executive** 

**Rivers Agency** 

4

# Acknowledgments

Rivers Agency is grateful to all of the organisations that have supported, contributed to and helped develop these Flood Risk Management Plans. These include:

- Floods Directive Steering Group
- Flood Investment Planning Group (FIPG)
- Northern Ireland Water (NIW)
- DRD Transport NI
- DRD Water Policy Division
- DOE Northern Ireland Environment Agency

The Agency acknowledges the support and contribution made by members of the following consultative groups and organisations:

- Local Flood Forums
- Floods Directive Stakeholder Group
- Critical Infrastructure Stakeholder Group
- Respondents to the draft Flood Risk Management Plans

# List of Abbreviations

AEP Annual Exceedance Probability

ASSI Area of Significant Scientific Interest

AOD Above Ordnance Datum
BRA Belfast Royal Academy

CPD Central Procurement Directive

DARD Department of Agriculture and Rural Development

DRD Department for Regional Development

DOE Department of Environment

FIPG Flood Investment and Planning Group

FRMP Flood Risk Management Plan

FRISM Flood Risk Metric Tool

GIS Geographical Information System

HEC-RAS Hydrologic Engineering Center - River Analysis System

ICM Integrated Catchment Model

IPPC Integrated Pollution Prevention and Control
ISIS Integrated Spectrographic Innovative Software

LFMA Local Flood Management Area
LGD Led Government Department
LiDAR Light Detection and Ranging
LMA Local Management Area

NIEA Northern Ireland Environment Agency

NPV Net Present Value

Nr Number

PFRA Preliminary Flood Risk Assessment

PPS 15 Planning Policy Statement 15

RBD River Basin District

RCRG Regional Community Resilience Group

RRA Reservoir Risk Area

SAAR Standard Annual Average Rainfall

SFRA Significant Flood Risk Area

SOF Standard of Protection

WFD Water Framework Directive

## **Table of Contents**

			Page No	
1.	1.1	duction Flood Risk Management Plans	13	
2	Back	ground/Context		
	2.1	Sources of flooding	17	
	2.2	Flood Risk Information	19	
	2.3	Legislative Context	19	
	2.4	Broader Legislative and Policy Context	22	
3	Objectives and Measures for Managing Flood Risk			
	3.1	The Flood Risk Management Plan Objectives	31	
	3.2	The Flood Risk Management Plans – Measures	32	
4	Floods Directive Implementation			
	4.1	Preliminary Flood Risk Assessment (completed 22 December 2012)	45	
	4.2	Flood Maps	53	
	4.3	Communication and Engagement	59	
	4.4	Flood Risk Management Organisations	65	
	4.5	Flood Risk Management Groups	69	
5.	North West			
	5.1	River Basin Overview	<b>75</b>	
	5.2	Areas of Significant Flood Risk	75	
	5.3	Omagh Significant Flood Risk Area – Strule LMA	77	
	5.4	Strabane Significant Flood Risk Area – Finn, Deele, Burndennet	102	
	5.4	and Foyle LMA	102	
	5.5		101	
	5.5	Londonderry Significant Flood Risk Area – River Foyle and River Faughan LMAs	121	
6	Imple	mentation		
O	-		153	
		Prevention		
	6.2	Protection	154	
	6.3	Preparedness	156	
7.	Overview of Measures and Costs of Implementation			
	7.1	Regional Measures – An Overview	159	
	7.2	Costs of implementing Flood Risk Management Plans	167	
8	8.1	Monitoring	179	
	8.2	Reviewing	179	
9.	9.1	Next Steps	183	
	9.2	Conclusion	183	

# **Appendices**

Appendix A	List of Consultees	187
Appendix B	Consultation Response Form	190
Appendix C	Equality and Human Rights Screening Template	194
Appendix D	Flood Waning and Informing initiatives for Northern Ireland	208
Appendix E	Regional Community Resilience Group and Outline of Group Activities	210
Appendix F	Reservoirs Bill – Background and Legislative Development	212
Appendix G	Civil Contingencies Multi-Agency Preparedness Structures with a role in Flooding Emergencies	216
Appendix H	Flood Risk Management Plans – Objectives and Measures Template	218
Appendix I	Areas considered suitable for a programme of community	220
Appendix J	engagement to deliver Flooding Warning and Informing Rivers Agency Capital Works Programme (2015-2021)	221

# Section 1

### 1. Introduction

Flooding in Northern Ireland in recent years has had significant impacts on communities, businesses, infrastructure and the environment. With a changing climate, there could be more extremes in the weather which may lead to more frequent and severe flooding. The management of this flood risk is most effectively approached by identifying areas where potential significant flooding may occur and developing plans that contain a broad range of measures which will reduce this risk. These Flood Risk Management Plans (FRMPs) highlight the flood hazards and risks from rivers, the sea, surface water and reservoirs and set out how the relevant authorities will work together, and with communities, to reduce flood risk.

### 1.1 Flood Risk Management Plans

Flood Risk Management Plans (FRMPs) are a key requirement of the Floods Directive (Directive 2007/60/FC on the assessment and management of flood risks) and are aimed at reducing the potential adverse consequences of significant floods on human health, economic activity, cultural heritage and the environment. The FRMPs are coordinated at the River Basin District level to align with the Water Framework Directive's River Basin Management Plans and focus on managing the flood risk in the twenty Significant Flood Risk Areas (SFRAs) identified through the Preliminary Flood Risk Assessment (PFRA) for Northern Ireland that was completed by the Department in December 2011. In practice, the FRMPs provide the information and evidence necessary to support risk management decision making. The Plans also help promote greater awareness and understanding of the risks of flooding amongst the public, Government Departments, local authorities and other organizations. This creates the opportunity for a more proactive and co-operative approach to flood risk management.

The Floods Directive encourages the active involvement of interested parties in the production of the FRMPs. The steps taken to provide opportunities for the general public, statutory consultees and other interested parties to participate in the exchange of information or views in preparing the Plan, including through formal consultation on the draft Flood Risk Management Plan, is detailed in section 4.3.2.

The FRMPs address all aspects of flood risk management, focusing on prevention, protection and preparedness and take into account the characteristics of the particular river catchments in which the SFRAs are located. Key elements contained within the FRMPs include:

- A description of the objectives set for the management of flood risks.
- Identification of structural and non-structural measures for achieving those objectives within each SFRA and their priority.

 A summary of the information and consultation measures taken in connection with the preparation of the FRMPs and a description of the coordination process with the Republic of Ireland's Office of Public Works in relation to our shared International River Basin Districts.

#### **Alternative formats**

Copies of this document can be made available on request in alternative formats e.g. in large print, Braille disc, audio cassette and other languages.

# Section 2

## 2. Background/Context

### 2.1 Sources of flooding

Flooding is a natural process that cannot be entirely prevented. It can happen at any time and there is a consequent risk to people, property, infrastructure and the natural environment. There are four main sources of flooding:-

- Flooding from rivers, also known as fluvial flooding, occurs when the river channel capacity is exceeded and water is conveyed and stored within the natural flood plain of the river. Northern Ireland has one of the largest rates of run-off per unit area in the British Isles. Much of the country is low-lying and many of its rivers and streams have gentle gradients in their lower reaches. With lowland soils that are mostly clay rich and of low permeability there is the widespread potential for localised flooding.
- Coastal flooding occurs when inundation from the sea takes place along coastal areas and estuaries as a result of a combination of high tides, storm surge and wave action. Significant coastal flooding is a relatively infrequent occurrence in Northern Ireland. However coastal flooding is often characterised by flows that are more rapid and dynamic than for other sources of flooding and therefore the consequential risk to public safety and property is relatively high. Also, the long term economic and environmental damage is generally higher due the effects of saltwater inundation. In order to reflect the relatively high potential impacts from coastal flooding the Flood Hazard and Risk Maps on the Flood Maps NI, webpage indicates the likelihood of coastal flooding occurring with a medium probability as a 200 year event, or an event with 0.5% chance of occurring in any one year.
- Surface water, also known as pluvial flooding, occurs as a result of rainfall which overwhelms natural or man-made drainage systems resulting in water flowing overland and ponding in depressions in the ground. It is a particular problem in urban areas, which are often dominated by non-permeable surfaces (i.e. roofs, roads and car-parks). As a consequence of the predicted increase in the frequency and intensity of extreme rainfall events urban areas are susceptible to an increasing risk of this type of flooding. It is estimated that in Northern Ireland, surface water flooding accounts for around 50% of recent flood events. Belfast has a long history of pluvial flooding and there are extensive reports of major flooding in the city as far back as the early 1900s. Responsibility for surface water flooding is cross departmental and is shared between DARD (Rivers Agency) and DRD (NI Water and Transport NI). The surface water flood map indicates that around 20,000 or 2.5% of the properties in Northern Ireland are sited in an area where the likelihood of flooding is greater

than or equal to a 1 in 200 year event and at a depth greater than 300mm deep. Many of these properties would also already be at risk of flooding from fluvial and/or coastal flooding.

Flooding from reservoirs. Flooding from water impounding structures such as reservoirs, constitute a potential source of flood risk. Flooding of surrounding areas can occur if the reservoir either fails structurally or by an unusually high release of water, via spillways. Although the likelihood of flooding is low, the impact on communities is high due to the sudden release and rapid inundation of flood water. The Department is acutely aware of the importance of managing the risk of flooding from reservoirs. It is for this reason that the Department sought, and obtained, the agreement of the NI Executive to bring forward primary legislation to regulate reservoirs in Northern Ireland capable of holding 10,000m<sup>3</sup> or more of water. The primary legislation, known as the Reservoirs Bill, was introduced in the Assembly in January 2014 and completed the legislative process on 24<sup>th</sup> June 2015. The Reservoirs Bill received Royal Assent on 24<sup>th</sup> July 2015 and has received the title Reservoirs Act (Northern Ireland) 2015. While the precise number will not be known until the registration process is completed, it is considered that approximately 130 reservoirs in Northern Ireland will be regulated by this Act. This will ensure that those responsible for managing and operating reservoirs capable of holding 10,000m3 cubic metres or more of water do so to industry standards thereby reducing the risk of flooding from an uncontrolled release of water due to dam failure. More information on the Reservoirs Bill is available at Appendix F.

It is generally accepted that we are likely to experience more regular flooding in the future. In urban areas, surface water flooding may increase due to the development of green spaces and the paving of gardens and driveways. Most urban drainage systems are designed to cope only with a 1 in 30yr (3.3% AEP) rainfall event. In addition, deforestation, together with agricultural drainage and changing land management practices has, as a consequence, increased conveyances and flows in watercourses and increased flood risk in urban areas lower down the catchment areas. Climate change predictions also suggest a rise in sea level, an increase in winter precipitation and an increase in the frequency and intensity of extreme rainfall events.

A fundamental reason why many people and property are at risk of flooding is that many towns and cities are located within functional flood plains. Historically, people chose to select locations for settlement close to rivers based on the need for drinking water, foul drainage, transport, commerce and fishing. The pressure for development within towns and cities that have a known flood risk has continued largely unabated until the introduction of relatively recent planning policies such as PPS 15, "Planning and Flood Risk".

Flood risk has historically been addressed through a reactive approach by providing local engineered solutions to solve repeated flooding. However, this approach, particularly on a larger scale can cause increased flooding elsewhere through the removal of valuable flood storage areas.

#### 2.2 Flood Risk Information

Flood risk information is currently presented through the use of the Flood Risk and Hazard maps on the Flood Maps NI webpage. The extent of the floodplains for river and coastal flooding for the significant risk areas included in the Plans have been estimated by using predictive computer modelling techniques. Each of the floodplains highlighted in the maps is associated with a flood event which has a particular chance of occurring. For example, the area highlighted within the 1% AEP floodplain outline for rivers has a 1% or greater chance of flooding in any year. The Flood Hazard and Risk Maps, Flood Maps NI, indicate 3 levels of flood risk:

- 1,000 year event Flood Event with low likelihood of occurrence.
- 100 year event Flood Event with medium likelihood of occurrence.
- 10 year event Flood Event with high likelihood of occurrence.

It is estimated that around 5.5% or 46,000 properties in Northern Ireland are within either the 100 year fluvial floodplain or the 200 year coastal floodplain. One third of these properties currently have some level of protection.

The extent of surface water flooding is hard to predict, as small changes to the height of ground surfaces can markedly change the direction of surface water flows and it is difficult to predict with certainty the exact route along which surface water will flow and pond. It is for this reason, therefore, that the surface water maps are strategic in nature and use the 0.5% AEP or 1 in 200 year flood event to predict flooded areas.

## 2.3 Legislative Context

#### 2.3.1 The Floods Directive

The FRMPs have been produced as a key requirement of <u>Directive 2007/60/EC on the assessment and management of flood risks</u> which was brought into force on 23 October 2007. This Directive known as the Floods Directive was introduced in response to recent catastrophic floods that occurred across Europe. It is estimated that over 213 major floods have occurred between 1998 and 2009 and that these have caused some 2016 deaths, displaced about half a million people and cost at least £52 billion in insured losses. The Floods Directive is designed to help Member States establish a framework for managing flood risk an aims to reduce the adverse consequences of flooding on human health, the environment, cultural heritage and economic activity.

In August 2009 the Department consulted with the public on its proposed legislation for implementing the Floods Directive in Northern Ireland and in November 2009 the legislation was introduced and is known as the Water Environment (Floods Directive) Regulations (Northern Ireland) 2009.

The main requirements of the legislation and the dates for their completion are as follows:

- Carry out at Preliminary Flood Risk Assessment for each River Basin 22 Dec 2011
   District and on the basis of this assessment identify areas for which potential significant flood risks exist or might be considered likely to occur.
- Prepare flood hazard maps and flood risk maps for each Significant 22 Dec 2013
   Flood Risk Area (SFRA) identified,
- Consult the public on draft Flood Risk Management Plans that contain 22 Dec 2014 objectives and measures to reduce the flood risk within the SFRA and focus on prevention, protection and preparedness.
- Produce final Flood Risk Management Plans that take account of the views and representations received through the publication.

The Directive requires these deliverables to be reviewed, and if necessary updated, on a six yearly cycle.

#### 2.3.2 The Water Framework Directive

The Water Framework Directive 2000/60/EC, which was introduced in 2000 has a number of links with the EU Floods Directive. Its primary focus, however, is improvement in water quality, rather than flooding. Its approach is based around the same River Basin Districts as the Floods Directive and this provides a number of opportunities for Government to dovetail the activities of both Directives.

# 2.3.2.1 Synergies between Flood Risk Management Plans and River Basin Management Plans

In December 2009, the Department of Environment (DoE), as competent authority for the EU Water

Framework Directive (WFD), published the first River Basin Management Plans (RBMPs) for Northern Ireland under the WFD. DoE Northern Ireland Environment Agency (NIEA) was responsible for delivery of these first RBMPs in conjunction with a number of Northern Ireland Executive Departments including the Department of Agriculture and Rural Development (DARD). This recognised the important roles DARD and Rivers Agency had in managing aspects of the water environment and in implementing WFD requirements.

The RBMPs identified the condition of the water environment and set out objectives for the improvement, or the prevention of deterioration, of individual water bodies for the next three river basin planning cycles ending in 2015, 2021 and 2027. A Programme of Measures was published in the RBMPs setting out actions required to meet the objectives of improving the status of all water bodies. An interim update on the measures was published in 2012. The WFD requires that RBMPs are reviewed and updated every 6 years. Consequently the Department of Environment published its 2nd cycle draft Plans for public consultation between December 2014 and June 2015, aiming to publish new Plans by December 2015. In parallel with this timescale, DARD Rivers Agency published its first draft Flood Risk Management Plans (FRMPs) for public consultation again aiming to publish final FRMPs by December 2015.

The importance of coordination of FRMPs with the RBMPs is recognised by, and is a requirement of, the EU Floods Directive. To this end, the geographical coverage of the FRMPs in Northern Ireland is directly aligned with WFD's River Basin Districts of Neagh Bann, North Western and North Eastern, two of which (North Western and Neagh Bann) are International River Basins shared with the Republic of Ireland.

There is continued engagement between Rivers Agency, the competent authority for the Floods Directive and NIEA, the competent authority for the WFD through the interdepartmental Floods Directive Steering Group and the local Flood Forums. Rivers Agency is reciprocally engaged on the corresponding groups for WFD at interdepartmental, interagency and catchment stakeholder group level; this engagement has been on-going for many years and pre-dates the preparatory phase of the first cycle of RBMPs. In particular, the work of the Inter-agency group on River Restoration and Continuity (now the Catchment oversight Group) provides a sound basis for developing catchment based projects in future. This group aims to develop projects at the catchment and local level, through partnership working. In this way, both funding and benefits can be shared, providing better value for money, and developing the idea of adapting and delivering measures that have a number of drivers. Membership of the Catchment Oversight Group includes statutory fisheries groups, and DARD Countryside Management Division, thus providing excellent opportunities to develop partnership working and synergies in the long term.

The Flood Risk Management Plans focus primarily on areas which have been identified as being at potential significant flood risk. As these are predominately urban areas, any reduction in flooding as a result of implementing measures, may also reduce the risk of pollution incidents given the fact that flooding often results in pollution problems from oil tanks, sewerage overflows, etc. The development and implementation of measures proposed under the FRMPs also provides potential opportunities for more natural flood risk management e.g. improving floodplain storage, re-establishing connectivity, fish passage, sediment continuity, morphological and other enhancement of watercourses etc. during capital works. Collaborative working by personnel and stakeholders implementing the FRMPs could potentially both reduce flood risk and help to manage the adverse consequences that flooding has on the environment, human health, cultural

heritage and economic activity, thus satisfying the requirements of both Directives. Where the sites of such measures overlap with 'Natura 2000' sites (under the Habitats and Birds Directives), or are hydrologically connected, there are opportunities to seek benefits through liaison and information sharing.

Measures within the draft RBMPs highlight the need for multi-agency working at a catchment level to deliver benefits for water status, morphology, flooding and fisheries through a coordinated, joined up approach. Similarly, the FRMPs identify the need to achieve the objectives of the WFD in terms of good status through the Environmental Objectives as set out in Section 3.1 of the FRMPs. The coordination of river basin planning and flood risk management planning is therefore important in delivering the objectives and measures of both Directives.

#### 2.3.3 Strategic Environmental Assessment Directive, (SEA)

The SEA Directive, 2001/42/EC provides a framework for assessing the effects that certain plans and programmes may have on the environment. The Floods Directive promotes coordination with the Water Framework Directive, particularly in relation to sustainable land use practices, the retention of natural flood storage areas and the potential adverse consequences of flooding on the environment. It was considered that the Flood Risk Management Plans, are "likely to have significant environmental effects" and therefore a SEA assessment should be included as part of the development of the Plans.

#### 2.3.4 Habitats Regulatory Assessment, (HRA)

The Council Directive 92/43/EEC on the Conservation of Natural Habitats and of Wild Fauna and Flora, (the Habitats Directive), provides the framework for the legal protection for species and habitats of European importance. Although the Habitats Directive has a narrower focus than the SEA, it has been deemed prudent to undertake an appropriate assessment of the Flood Risk Management Plans in order to determine whether they will have a "likely significant effect" on sites designated at an international level (European Designated Site) for their nature conservation value.

## 2.4 Broader Legislative and Policy context

In addition to, but outside the direct legislative requirements of the Floods Directive, it should be noted that work is ongoing on a number of other policy/legislative initiatives which will, over time, contribute to the longer term management of flood risk in Northern Ireland. As well as legislative requirements, we need to continue to meet our long term obligations and challenges for managing flood risk by developing policies and strategies that can be delivered in the longer term. Some of these, amongst others, include:-

- Long Term Water Strategy: this is led by DRD and extends beyond flooding issues. However it highlights the need to manage flood risk in relation to integrated drainage systems, including funding and delivery arrangements.
- Floods Bill: work needs to commence on a Floods Bill to enable the effective delivery of all components of Flood Risk Management. This will add clarity to organisational roles and responsibility and encompass broader Flood Risk Management approaches.
- Reservoirs Act: as indicated in the Preliminary Flood Risk Assessment and Identification of Areas of Potential Significant Flood Risk report, legislation to regulate reservoirs was required. This legislation was enacted in July 2015 as the Reservoirs Act (Northern Ireland) 2015. The Act is similar to that which is in place elsewhere in the UK and it is proposed to commence the implementation of the Act in 2016. The Act places a legal responsibility on the managers of controlled reservoirs (i.e. 10,000 cubic meters or more capacity above the natural level of the surrounding land) to effectively manage controlled reservoirs and therefore any associated flood risk. Detailed inundation maps for each controlled reservoir will be published by the Department in 2016. These maps show the areas that could be flooded if controlled reservoirs were to fail and release the water they hold. The maps will be used by reservoir managers, government bodies, organisations and others dealing with flood risk from reservoirs, particularly those engaged in planning and emergency response.
- Water Bill: DRD is seeking to introduce a Water Bill to improve how water and sewerage services
  are delivered. One strand of this is to consider reducing the volume of surface water entering the
  public combined sewerage system by placing restrictions on the right to connect to public sewers
  and promoting the use of Sustainable urban Drainage Systems (SuDS)
- Northern Ireland Climate Change Adaptation Programme: As a result of the first Northern Ireland
  Climate Change Adaptation Programme, published early in 2014, a range of adaptation activities
  and actions has been identified for each Government Department with a role in flood risk
  management.
- Building Regulations Engagement with Department of Finance and Personal (DFP) is necessary
  for the inclusion in the Building Regulations of flood resistance/resilience construction techniques for
  those properties within flood risk areas.
- Countryside Management Strategy Opportunities need to be identified to build on the links between sustainable agricultural land use and managing flood risk. A catchment based approach,

and practical linkages will be sought over the life cycle of these Plans. Other opportunities in relation to fishing measures and forestation will be explored as appropriate.

The use of Flood maps NI will be essential in determining areas of focus in terms of conveyance routes and areas with the potential to retain flood water.

The use of informed Agricultural and Forestry land use practice will also contribute to reduced run off and sediment control. Opportunities throughout the cycle of this plan will be explored to embrace this approach.

#### 2.4.1 Stormwater Management and Sustainable Drainage Systems (SuDS)

The spread of urbanisation has increased the risk of flash flooding occurring after heavy downpours. Such flooding is becoming more frequent, with recent notable events occurring during 2007 and 2012 in Belfast and other towns. As areas of vegetation (green land) are replaced by impermeable concrete, bituminous macadam, roofed or paved areas (a process known as 'urban creep') the land loses its ability to absorb rainwater. In some instances, rainfall may be directed into combined sewers, often overloading them resulting in out-of-sewer flooding and pollution.

The probability of surface water flooding can be reduced by the use of sustainable drainage systems (SuDS) and surface water management, each of which is described below.

SuDS are systems designed to reduce the quantity and / or rate of runoff into drainage systems and watercourses; there are two broad types of SuDS:

- Hard SuDS: attenuation tanks, enlarged pipes and flow control devices within chambers
- Soft SuDS: systems that are open to the atmosphere. Examples of this type of system are:
  - retention basins (shallow landscape depressions that are dry most of the time when it's not raining);
  - o rain-gardens (shallow landscape depressions with shrub or herbaceous planting);
  - o swales (shallow normally-dry, wide-based ditches);
  - o filter drains (gravel filled trench drain);
  - bio-retention basins (shallow depressions with gravel and/or sand filtration layers beneath the growing medium);
  - o reed beds and other wetland habitats that collect, store, and filter dirty water along with providing a habitat for wildlife. Sometimes when soft SuDS contain vegetation as a key working element they are called 'vegetative' SuDS.

Soft SuDS is preferred as it can provide a wide range of other benefits, including: aquifer recharge, provision of visually attractive amenity areas, provision of habitat for flora and fauna, and the removal of silt and pollutants carried by the stormwater before discharge.

SuDS can be used in a number of locations, such as:

- source control which is the control of water before it enters any drainage pipes. For example water butts, rain water harvesting, permeable paving, small buried attenuation tanks (stormcells) and rain gardens.
- site control which is the control of water before it leaves the boundary of the development site, for example filter strips, permeable paving (infiltration), permeable paving (retention), infiltration trenches, swales and geocelluar systems.
- system control which is the control of water through the provision of systems that mimic the natural process such as ponds and lagoons, before discharge to streams and water courses.

The cost of building SuDS may be similar to conventional drainage whilst delivering a range of wider environmental benefits including the management of flood risk.

#### **Surface Water Management**

Surface water management is the use of other options to manage surface water. Techniques include the removal of surface water from combined sewers (which is called 'storm separation'), and the creation of preferential flood pathways to direct flows away from areas of high consequence when the capacity of the infrastructure has been exceeded (which is called 'design for exceedance').

#### **Policy Development**

Stormwater Management options are endorsed under the Department for Regional Development's (DRD's) draft strategy entitled 'Sustainable Water - A Long-Term Water Strategy for Northern Ireland (2014-2039)' with proposed measures to make SuDS the preferred drainage option, clarify long term maintenance issues and establish arrangements to deliver SuDS policy in new developments. To support implementation of this, DRD is currently developing 'Guidance for Implementation of Storm Water Separation' for use by NI Water and Transport NI. DRD believes that actively managing surface water and making provision for flood storage in urban areas is key to helping reduce the risk of urban flooding and the risk of pollution of rivers and groundwater sources. In addition, DRD's proposed Water Bill will require the consideration of SuDS for both residential and non-residential development.

A cross-Departmental Stormwater Management Group (SMG) was set up in April 2012 to examine a range of approaches to develop more integrated Stormwater Management. The SMG is co-chaired by NI Environment Agency and DRD Water Policy & Shareholder Division. Membership includes, NI Water,

Transport NI, DARD Rivers Agency, DoE Planning Division and DoE Environmental Policy. The SMG has been working on developing policy and increasing awareness to promote Stormwater Management and the use of Sustainable Drainage in Northern Ireland. This includes the development of a NI SuDS Planning Process Protocol which will set out how a number of progressive changes in planning and development control processes could greatly assist the wider implementation of SuDS. One of the outcomes flowing from a pilot project developed by the SMG in Ballyclare, is now influencing a stormwater separation strategy for Greater Belfast, in order to mitigate diffuse pollution, reduce 'out of sewer', Combined Storm Overflow (CSO) events and reduce flood risk. The SMG is currently considering how to promote the more widespread use of SuDS during the forthcoming Flood Risk Management Plan period and will be engaging with planners and local government to ensure that opportunities for its promotion are maximised following the reform of local government and planning and the forthcoming Departmental re-organisation.

Planning for the integration of SuDS and Natural Flood Risk Management techniques on a catchment scale, will be taken forward during this Flood Risk Management Plan cycle (2015-21) with a view to increasing the pace of implementation in the next Flood Risk Management Plan cycle.

#### 2.4.2 Natural Flood Management Measures

The traditional approach to flood risk has been to protect people and property by building flood defences, usually close to the locations at risk. As the construction of flood defences can be very expensive and may defend only specific localised areas, there is widespread interest in examining more closely, the potential for changing land management practices and other non-structural measures to deliver flood risk management benefits. This approach, often referred to as Natural Flood Management (NFM), is referenced within the EU Water Framework Directive and the EU Floods Directive.

NFM is most often defined as 'Working with or restoring natural flooding processes with the aim of reducing flood risk and delivering other benefits.' NFM aims to reduce the downstream maximum water height of a flood (the flood peak) and/or delay the arrival of the flood peak which could increase the time available for communities to prepare for possible flooding. It also aims to reduce the amount of water reaching the river channel at a range of stages within the catchment. These aims are achieved by storing and restricting the progress of water throughout the catchment by the introduction of a range of measures including for example:

- Restoring natural catchment 'sponges' such as bogs
- 2. Creating new wetland habitats
- 3. Planting native forests in upland areas of catchments
- 4. Planting native woodlands in buffer strips
- 5. Recreating meanders and placing obstructions in watercourses
- 6. Adopting agricultural practices that reduce soil compaction.

Within the last decade or so, there have been a large number of research projects and studies undertaken within the UK and beyond to examine the effectiveness and potential benefits of NFM. The majority of this research has focused on small scale catchments.

The effects of NFM techniques at a large catchment scale have proven difficult to establish because they are the result of aggregating many local scale effects, which are of themselves hard to quantify and are also dependent on the individual and often very different physical characteristics of catchments. This does not necessarily mean that there are no large scale effects or changes but simply they are often difficult to isolate and measure.

Whilst NFM measures by themselves may not provide a reliable and measurable method of managing more extreme flood risk events, they may however have a role in managing the 'unknown' aspects of flooding likely to arise from climate change. NFM measures may also have other tangible benefits, for example, biodiversity, reduction of soil loss, recreational opportunities and landscape benefits. They should be considered for their overall benefits and not for flood risk management alone. This range of benefits will require partnership involvement and a range of potential funding streams.

In September 2015 the Department hosted Northern Ireland's first workshop aimed at Planning for Natural Flood Management. The workshop, run as part of the Blue Green Cities project, provided a forum for a range of regulators and authorities within Northern Ireland, to get an appreciation of the range of potential measures which are available to contribute towards natural flood management. Whilst acknowledging that the measures alone are unlikely to entirely solve significant flooding issues, it was acknowledged they have a tangible role to play in managing any potential increase in flood risk, as well as providing other benefits to water quality and biodiversity.

NFM measures may offer potential for flow attenuation to improve flood warning times and also for mitigating increasing flood risks due to climate change. In Northern Ireland, the Department will build on the foundation of the recent Blue Green Cities workshop and look to develop studies (catchment planning) and projects through a partnership approach.

There is no doubt that NFM measures provide important wider benefits including water quality improvements, carbon sequestration, habitat restoration, biodiversity and recreation, among others. As things currently stand, much of the evidence suggests that the catchment scale flood risk reduction from NFM may be modest compared with the potential environmental and recreational benefits. Therefore, until we have evidence to the contrary, the key driver for land use changes may be to secure environmental benefits, and the changes should be deployed within priority catchments where the greatest benefits can be achieved. In selecting and prioritising such catchments, flood risk should be a factor but only as a part of a multi-criteria

decision analysis that takes proper account of the relative importance of flood mitigation benefits in conjunction with the more significant wider environmental and recreational benefits. Due to the potential range benefits of such measures, it is likely that this area of work will be developed on an inter-agency basis, to share costs and benefits. Currently, there is an inter-departmental study underway, based on the Moyola river catchment in Co Londonderry, which will identify key players and issues.

In relation to the implementation of NFM for flood risk management, it should be recognised that such measures would involve changes to land management practices which may impact on landowners in parts of catchments which may be unaffected by flooding problems. This poses a challenge to incentivise landowners potentially in the upstream, rural parts of catchments, to change how they manage their land in order to benefit those at flood risk in the lower parts of a catchment. For this reason, it is necessary to look at multiple benefits and partnership working/funding for the implementation of such measures - these may be better considered under the heading, 'catchment management' rather than 'Natural Flood Management' as this better reflects the more holistic nature of the benefits. NFM measures also take considerable time to implement e.g. planting out new forest or undertaking regeneration of peat bog to create the desired attenuation, all takes time. The extended timescales for implementing NFM measures may not be acceptable to communities at flood risk. Therefore, while NFM measures may be introduced over time to mitigate against other gradual changes which may occur in a catchment, they should not be seen as an immediate solution to an urgent flooding problem.

It is acknowledged that there are many stakeholders promoting the widespread use of NFM, research to date indicates that NFM measures may complement, but are unlikely to replace, traditionally engineered solutions such as hard defences and built flood storage which have more predictable and reliable outcomes. Consequently, the Department sees the development of NFM measures at a catchment level, as an interdepartmental process which is aimed to deliver multi-benefits and not just flood risk management. The Department also sees NFM measures as part of an overall package of flood risk management tools which will include structural and non-structural measures.

The Department will consider the use of NFM measures where appropriate in its options appraisals for the flood studies that it undertakes through its capital works programme. These may include solutions such as upstream flood storage, removal of existing flood banks to reconnect rivers with their natural flood plains, removing (daylighting) existing culverts to restore natural river channels and the creation of wider and more environmentally sensitive two-stage channels, as opportunities may arise. The Department will also build on the success of the Blue green Cities workshop, and will seek to work with other departments and groups to examine catchment management measures which include those which are considered to have a flood risk management benefit.

# Section 3

## 3. Objectives and Measures for Managing Flood Risk

## 3.1 The Flood Risk Management Plan Objectives

This Flood Risk Management Plan contains a number of objectives for the management of flood risk from all sources of flooding. The Objectives set out what needs to be achieved and, in accordance with the requirements of the Floods Directive; the Plan should give consideration to:

- Reducing the likelihood of flooding; and,
- Reducing the adverse consequences of flooding for human health, economic activity and the environment including cultural heritage.

The objectives set, in relation to each area of impact are:

#### **Economic Activity**

- To reduce the cost of potential future flood damages to properties and infrastructure;
- To reduce the economic costs caused by the disruption to essential infrastructure and services; and,
- To optimise the economic return on flood risk management investment.

#### **Human Health and Social**

- To reduce the risk to life, health and wellbeing.
- To increase awareness and understanding of flooding and its adverse consequences and improve community resilience.
- To reduce the impact on people caused by the disruption to essential infrastructure and services.
- To improve recreation and public amenities.

#### **Environmental**

- To consider the impact of Climate Change across all areas of impact;
- To support the objectives of the Water Framework Directive and contribute to the achievement of good ecological potential/status for water bodies;
- To protect and enhance the natural environment.

## 3.2 The Flood Risk Management Plan - Measures

The Flood Risk Management Plan identifies Measures that are the specific actions which will deliver the Flood Risk Management Plan Objectives. In setting the Measures, the Floods Directive requires that these Flood Risk Management Plans should give consideration to:

- Prevention of increased flood risk through appropriate land use planning.
- Protection of communities and the environment by provision of schemes and approaches to reduce the likelihood of flooding.
- Preparedness arrangements to improve dealing with flooding when it occurs.

A table detailing the links between the Objectives and Measures is included at Appendix H.

In determining the proposed measures these Flood Risk Management Plans must have regard to:

- the Preliminary Flood Risk Assessment;
- the conclusions that can be drawn from the Flood Hazard Maps and Flood Risk Maps;
- the environmental objectives of the Water Framework Directive;
- the cost and benefits of the various options for managing flood risk;
- the opportunity for natural flood plain management; and
- the impacts of Climate Change.

The measures adopted are:-

#### 3.2.1 Prevention

The Regional Development Strategy provides the strategic planning framework for sustainable development throughout Northern Ireland. It is therefore important that land-use planning decisions do not increase flood risk. Planning Policy Statement, PPS 15, "Planning and Flood Risk", which has been revised recently, adopts a precautionary approach to development with the primary aim of preventing future development that may be at risk of flooding or that may increase the risk of flooding elsewhere. The policy takes account of climate change and emerging information relating to flood risk through the implementation of the EU Floods Directive. The new "Flood Maps NI" are therefore an important tool in identifying and assessing flood risk from the four main sources of flooding, at both the Development planning and Development application stages.

The key approaches in terms of Prevention are:-

#### Keep new development outside Flood Risk Areas

- Inform the development planning process to ensure, as far as possible, that new zonings within local development plans are located outside flood risk areas.
- Input to the development control process to ensure, as far as possible, that individual applications are located outside flood risk areas.

#### Ensure new development within Flood Risk areas is suitably constructed

- In accordance with PPS 15 ensure that any development which has to be located, "by exception", in flood risk areas is built in the appropriate manner with adequate flood resistance/resilience measures commensurate with the flood risk to the development and that the development does not cause increased flood risk elsewhere.
- Ensure that all proposed development applications within flood risk areas are accompanied by a flood risk or drainage assessment.

#### 3.2.2 Protection

Flood protection is required where existing property is already located within flood risk areas. Structural measures, such as flood defence walls /embankments or culvert diversion channels are utilised where there is an economic benefit to society that will allow the works to be financed. Environmental measures can also be factored into the scheme, as appropriate.

The key approaches in terms of Protection are:-

#### Maintenance of the Existing Drainage and Flood Defence Network

- Continue to inspect and maintain designated watercourses and grilles as appropriate;
- Continue to regularly inspect the condition of all drainage and flood defence assets;
- Continue to implement a prioritised programme of works for the maintenance of all drainage and flood defence assets: and.
- Continue to implement a prioritised programme of maintenance of public sewer and drainage infrastructure.

#### **New Flood Alleviation Schemes**

- Continue to carry out feasibility studies to identify cost beneficial flood alleviation schemes in relation to property and communities at flood risk;
- Continue to implement a prioritised programme of flood alleviation schemes;
- Continue to implement a prioritised programme of works for integrated surface water drainage schemes; and,
- Continue to implement a prioritised programme of works to separate surface water systems from combined sewer systems.

#### **Catchment Based Management**

• Create opportunities to work with others, through partnership arrangements, to deliver sustainable flood risk management measures at a catchment level. These measures potentially include reduction in run-off through wetland creation and tree planting. Fishery enhancement works and improvements in water quality by lengthening flow paths and filtration techniques could also be considered as appropriate. These measures are likely to have a number of benefits that whilst unquantifiable, are still significant.



Photo 3.2.2 – River Bush Fishery Enhancement Measures

#### Surface Water Management

Promote the use of SuDS in all new development to ensure that the post development runoff is no
greater than the pre development run off rate. Legislation which endorses the use of SuDS, as
noted earlier, is essential in underpinning this approach. Design for exceedance needs also to be
considered.

#### 3.2.3. Preparedness

It is not possible to prevent or protect against all flooding. Even where flood defences exist, in an extreme event, it is possible that these could be over-topped and flooding could still occur. Consequently there is a need to be prepared for flooding. There will also be situations where a flood protection scheme is not economically viable or not yet in place and therefore it is critical that preparatory activity is undertaken.

The provision of an effective emergency response from Government is a key feature of Preparedness. It needs to be recognised that communities at risk also have a key role in working with Government in order to be better prepared to deal with flooding when it occurs.

The key approaches in terms of preparedness are:-

#### Flood Emergency Response

- Government Departments, Councils and the emergency services need to continue to maximize the
  effectiveness of a coordinated emergency response;
- Responders need to continue to share Information and resources in order to streamline the approach to emergency response;
- Emergency response plans need to be used to bring clarity and focus to emergency response.

#### **Exercising**

Regular emergency planning exercises need to continue as part of responders' work programmes to
facilitate learning and provide opportunities to test capacity and capability. Roles and responsibilities
need to be clearly established and understood by all responders.

#### Lead Government Department - for the Coordination of Flooding Emergencies

- DARD must ensure that its role as Lead Government Department (LGD) is clearly understood, both internally and among other key responder organisations;
- DARD will continue to undertake such activity as is necessary to ensure that this role adds value to emergency response. This will include the development of emergency planning events,

coordination of communications and provision of technical expertise to inform the overall emergency response from Government Departments and other organisations.

Civil Contingencies Multi-Agency Preparedness Structures with a role in Flooding Emergencies can be found at **Appendix G**.

#### Flood Warning and informing

Rivers Agency will continue to monitor and refine the approach to the provision of flood warning and informing, which has been developed in response to the PEDU report of 2012. Northern Ireland does not have a flood forecasting centre, unlike the rest of the UK. The reason for this is that catchments here are smaller and any warning time would be much shorter. This would greatly reduce the benefit of such a centre in Northern Ireland. However there are improvements in this area that have been be made.

In addition, Rivers Agency currently operates an internet web-based system which is able to provide government users and the general public with access to water level information. The link to this 'Netview' website is below:-

http://netview.ott.com/Rivers\_Agency\_Hydrometric\_Network/

This Netview link will enable any user to gain access to water level information at over 30 locations in the Rivers Agency network of hydrometric and text alert stations.

At an early stage in this cycle of Flood Risk Management Plans, Rivers Agency intends to provide improved hydrometric information on-line to the general public through a new web site. This will include better information on river and lough levels as well as information on river flows.

The Agency considers that by making water level and river flow information more widely available, public users who are at risk of flooding, may be able to access this information easily to be better informed about river conditions during periods of heavy rainfall. This will help them decide if they should take action to be prepared for flooding.

Further details of Flood Warning proposals suitable for Northern Ireland are included at **Appendix D.** 

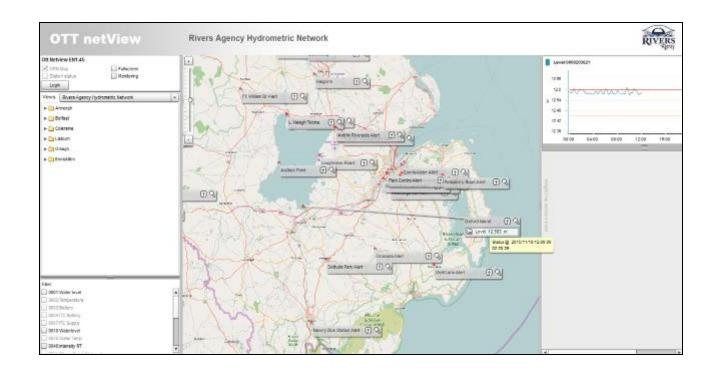


Figure 3.2.3 – Rivers Agency web page for water level information (Netview)



Photo 3.2.3 – Rivers Agency Text Alert Station

# **Community Engagement – Informing and Building Resilience**

- Rivers Agency will continue to work with the other Drainage Agencies, the Emergency Services, Local Government, NIHE, Red Cross, Consumer Council, Met Office, etc, to develop and establish a consistent approach to flood warning and informing activities across Northern Ireland.
- The Regional Community Resilience Group (RCRG), which was established in 2013, will continue to co-ordinate self-help activities, (Through the auspices of this group the co-ordination of self help activities is facilitated. This includes the pre-deployment of sandbags at areas known to flood and the use where appropriate of river level text alerts).
- During this first Planning cycle, Rivers Agency intends to install more Text Alert stations on some watercourses adjacent to communities at known flood risk. This forms a part of the Agency's plans to improve Community Resilience under the remit of the Regional Community Resilience Group and to extend the resilience programme to 20 new communities during the first cycle of Plans. As well as providing text alerts to communities at risk of flooding and to emergency responders, information generated by the new alert stations will be linked to the proposed new on-line website

Further details on the role of the RCRG can be found at **Appendix E**.

# Flooding Emergency Communications

Rivers Agency will:-

- Continue to engage with communities to facilitate the informing aspect of 'Flood Warning and Informing' activities.
- Continue to update and improve flood risk information on Flood Maps (NI).
- Continue to improve information on flooding on the NI Direct Website.
- Continue to work with NI Direct in the development of the Flooding Incident Line (FIL).
- Continue to consult and hold flood forums with stakeholders and others to make them aware of their role and responsibilities in managing flood risk.
- Seek to issue timely media messages to inform the Public of significant flooding events.

# **Individual Property Protection**

Within the first year of the Flood Risk Management Plans, the Department proposes to commence the first Grant Scheme for Property Level Flood Protection in Northern Ireland. Funding has been made available for this Scheme which will be piloted over a period of 2 to 3 years. The Scheme is supported by a Business Case which has received approval from the Department of Finance & Personnel N.I. Funding for the Scheme over the 3 financial years spanning 2015-18, will be approximately £950k.

The Scheme which is entitled the 'Homeowner Flood Protection Grant Scheme (Northern Ireland)' is a government scheme being operated by the Department. It is designed to encourage the owners of <u>residential properties</u> that have flooded before and/or are located within known flood prone areas, to modify their properties through the installation of Property Flood Protection products, to make them more resistant to flooding. The Grant Scheme is specifically aimed at residential properties that have flooded internally in the past and which continue to be exposed to frequent flooding. Tenants of rental properties are not eligible to apply.

The Grant Scheme will cover 90% up to a maximum of £10,000, of the total survey and estimated installation costs. Homeowners, who successfully apply, will therefore be required to make a contribution of 10%, plus any additional cost that may be incurred above £10,000. This contribution must be paid before any installation work will commence. The cost of installing a package of flood protection measures varies from property to property but is typically £3,500 to £7,500 and therefore, the Homeowner contribution is likely to be between £350 and £750. The Grant will be paid directly to the Scheme's appointed building surveyor and building contractor so no monies will be paid directly to the Homeowner.

For each successful application, a building surveyor will be appointed to conduct a water entry survey of the Homeowners' property. The building surveyor will then develop a design for appropriate property flood protection measures. Once the Homeowner is content with the design and formally agrees this with the Department, an experienced building contractor will install the flood protection measures in accordance with the surveyor's agreed design and specifications.

On completion of the work to a property, it will be tested, in the presence of the Homeowner, to check its resistance to flood water. The Homeowner will also be provided with an instruction pack on how to maintain any equipment supplied and shown how to fit it in advance of threatened flooding. Should a Homeowner move house, the equipment installed must remain with the property.

While this type of installation is successful in reducing flood damage to individual properties, there is still no guarantee that it will exclude all flood water.

Information on the Homeowner Flood Protection Grant Scheme is available from:-

The Flood Protection Grant Scheme Manager DARD Rivers Agency Hydebank 4 Hospital Road Belfast BT8 8JP Flood Recovery, Welfare and Insurance Issues

In the aftermath of flooding, which extends well beyond the actual damage to property, Rivers Agency with

others will-

Continue to carry out and contribute to post flood investigations to gather information and improve

knowledge and action on future flood events.

• Continue to report significant flood events to the European Commission as required by the Floods

Directive.

Continue to work with Councils and local communities at risk of flooding in providing advice and

information to aid recovery after a flood event.

Continue to engage and work with voluntary section organisations such as the Red Cross in

providing Welfare Support.

Continue to work with the insurance industry to assist them in introducing FloodRe to NI to help

address long term flood insurance affordability issues.

**FloodRe** 

The Flood Re scheme is a not-for-profit flood reinsurance fund, owned and managed by the insurance

industry, and established to ensure that those domestic properties in the UK at the highest risk of flooding

can receive affordable insurance cover for the flood element of their household property insurance.

Reinsurance is a way for insurers themselves to insure against large scale losses with other insurers.

Insurers sell policies to their customers in the usual way, but then may pass the risk carried by those policies

to a reinsurance company, or reinsurance vehicle like Flood Re, where those risks are pooled into a fund

which pays out to the insurer if claims are made. The contractual responsibility for paying out to the

customers if a claim is made still rests with the original insurer but they have their own back-up from the

reinsurance pool which they can claim against. This helps insurers take on more risk as the consequences

of large claims are more widely spread.

In 2011, the Insurance industry formally agreed to Flood Re as a long-term flood insurance solution; an

outline agreement between the Government in GB and the insurance industry was reached in June 2013. In

GB, subsequent Water Bill legislation and regulation has paved the way for 'Flood Re' to be designated as

the scheme administrator of the Flood Re scheme.

The Flood Re website contains more information on the scheme and can be accessed via the following

link: www.floodre.co.uk/

40

# Northern Ireland Climate Change Adaptation Programme

Northern Ireland's commitment to address the impact of climate change is set out in the UK Climate Change Act 2008 which requires Northern Ireland government departments to develop a climate change adaptation programme to address the findings identified in the Climate Change Risk Assessment (CCRA) for Northern Ireland, which was published in January 2012 as part of the overall UK CCRA.

(http://www.doeni.gov.uk/climate change risk assessment ni 2012.pdf).

The first Northern Ireland Climate Change Adaptation Programme (Adaptation Programme) was published by Department of the Environment NI in January 2014.

(http://www.doeni.gov.uk/index/protect\_the\_environment/climate\_change/climate\_change\_adaptation\_programme.htm).

It contains a number of actions and activities committed to by all government departments under 4 Priority areas:

- Water,
- Flooding,
- Natural Environment and
- Agriculture & Forestry,

to address the identified risks in the CCRA. Progress on the high level actions and key activities is being reported to the Executive through a Cross Departmental Working Group (CDWG) Annual Progress Report. Following the publication of a second UK CCRA (due in January 2017), a second NI Adaptation Programme will be laid before the Northern Ireland Assembly which will also contain an assessment of the progress made towards implementing the objectives, proposals and policies set out in the first Adaptation Programme.

#### **Flooding**

The CCRA for NI identifies flooding as potentially one of the most significant and urgent risks. A range of activities set out in the NICCAP to address these risks, include the preparation of flood hazard maps & flood risk maps for potential Significant Flood Risk Areas and the development of Flood Risk Management Plans. These are activities for which the Department (through Rivers Agency) is responsible and which are designed to mitigate identified flood risks.

# Section 4

# 4. Floods Directive Work to Date

This section of the document provides details of the Flood Directive's key deliverables and actions that were completed in the lead up to the preparation of the FRMPs. It also describes the main activities taken to involve interested parties, including the public in the preparation of the FRMPs and the role of the groups and organisations that have influenced its development and will contribute to its implementation.

# 4.1 Preliminary Flood Risk Assessment (completed 22 December 2012)

The Floods Directive required each Member State to undertake a Preliminary Flood Risk Assessment (PFRA) for its respective territory by 22 December 2011. The PFRA is a high level screening exercise that uses available or readily derivable information, to assess the adverse consequences of potential future flooding for human health, economic activity, the environment and cultural heritage. The assessment covered all of the main flood sources, which for Northern Ireland has been determined to be rivers, the sea, surface water and reservoirs.

The principle objective of the PFRA was to identify those geographical areas where 'potential significant flood risk exists or might be likely to occur'. The identification of these areas, known as Significant Flood Risk Areas (SFRAs), is a critical milestone in the implementation of the Floods Directive as these are the only areas for which the later requirements to produce detailed flood risk maps and flood risk management plans apply.

The assessment of potential future flood risk required a detailed understanding of the flood mechanisms for each source of flooding, the magnitude and statistical probability of flood events and the scale of the potential adverse consequences arising from these events. The extent of the potential future flood hazards from rivers, sea and surface water for a range of return periods was predicted using digital flood models developed by Rivers Agency. To support the process a GIS application was developed to combine the various flood outlines produced for each of the flood sources with a wide range of readily available receptor datasets. Using this application, a broad range of 'Flood Fisk Indicators' were generated within 1km grid squares covering the whole of the Province. These Flood Risk Indicators were used in whole, or in part, to assess the potential adverse consequences on human health, economic activity, cultural heritage and the environment. By computing the Flood Risk Indicators at this spatial scale it was possible to compare and contrast the flood risk across the whole of the province at a broad community scale. Examples of Flood Risk Indicators used in the assessment include the:

- Number of different property types flooded;
- Economic damage arising from flood damage;
- Number of people at risk;
- Vulnerability of people at risk;
- Number of key infrastructure assets flooded;
- Areas of designated environmental sites flooded;
- Number of Industrial Pollution Prevention Control Sites flooded, and
- Lengths of roads/railways flooded.

Full details of the PFRA for Northern Ireland can be found in Rivers Agency's report 'Preliminary Flood Risk Assessment and Methodology for the Identification of Significant Flood Risk (December 2011)' and is available on its website.

The Preliminary Flood Risk Assessment and Identification of Areas of Potential Significant Flood Risk Report (Dec 2011), indicated that management of the risk of flooding associated with reservoirs would be addressed through the introduction of legislation to regulate reservoir safety. This legislation, the Reservoirs Act (Northern Ireland) 2015, was enacted in July 2015 and is similar to legislation that is in place elsewhere in the UK. It is proposed to commence the implementation of the Act in 2016. The Act places a legal responsibility on the managers of controlled reservoirs (i.e. those with a capacity to hold 10,000m³ or more above the natural level of the surrounding land) to effectively manage them to reduce any associated flood risk. Detailed flood maps that illustrate the potential areas that could be inundated from an uncontrolled release of water from for each controlled reservoir will be published by the Department in 2016. These maps show the areas that could be flooded if controlled reservoirs were to fail and release the water they hold. The maps will be used by reservoir managers, government bodies, organisations and others dealing with flood risk from reservoirs, particularly those engaged in emergency planning.

#### 4.1.2 Significant Flood Risk Areas (SFRA)

Based on the PFRA, the Department determined that there are 20 SFRA within Northern Ireland and the details of these SFRA have been reported to the European Commission. The names of the SFRA along with the relevant the River Basin District in which they are located are listed below in Table **4.1** and their geographical extents are illustrated in Map **4.1**.

The stacked bar chart in Figure **4.1** uses the combined flood risk index to illustrates the variability in the level of flood risk between the 20 SFRAs and the degree to which each of the flood sources contributes to the overall flood risk in an area.

#### 4.1.3 Areas for Further Study (AFS)

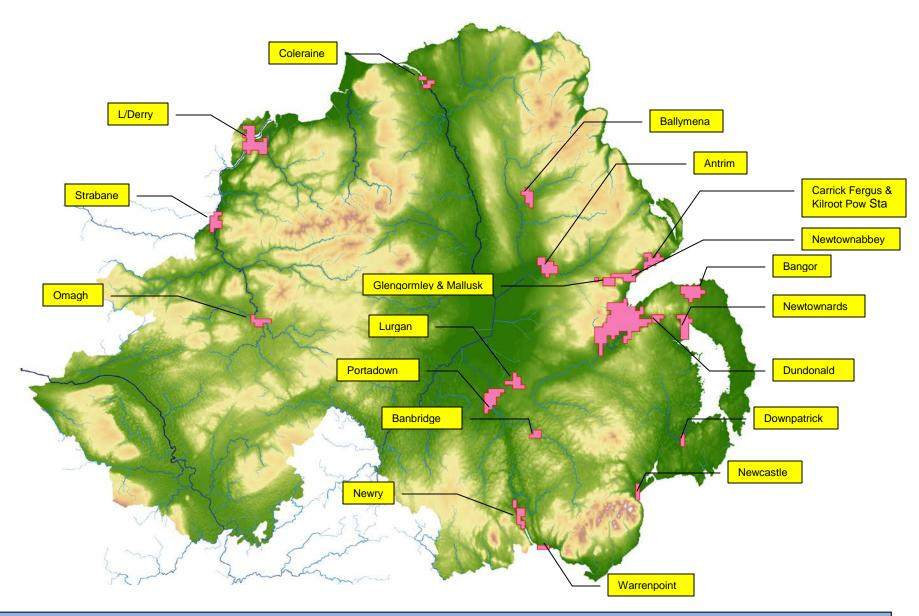
At the time the PFRA for Northern Ireland was undertaken in 2011, the only flood mapping available on which to assess the flood risk to communities was the Strategic Flood Maps (NI). This 'strategic level' mapping was produced for the purposes of highlighting general areas that may be prone to flooding from rivers, the sea and surface water and it is acknowledged that there is a degree of uncertainty with the accuracy of this mapping. As a consequence of the uncertainty it was entirely possible that the risk to some areas could have been substantially higher or lower than estimated through the PFRA.

In view of this uncertainty the Department determined that, in addition to identifying the SFRAs, any area which was estimated to have a moderate risk of flooding would be classified as an Area for Further Study (AFS). In total, 49 AFS were identified through the PFRA process. The names of the AFS along with the relevant the River Basin District in which they are located are listed below in Table **4.1** and their geographical extents are illustrated in Map **4.1.1**. Detailed flood models for all of these AFS have been developed to the same standard as those produced for the SFRAs and these have been used to prepare flood hazard and flood risk maps which are available alongside those for the SFRA through Flood Maps NI.

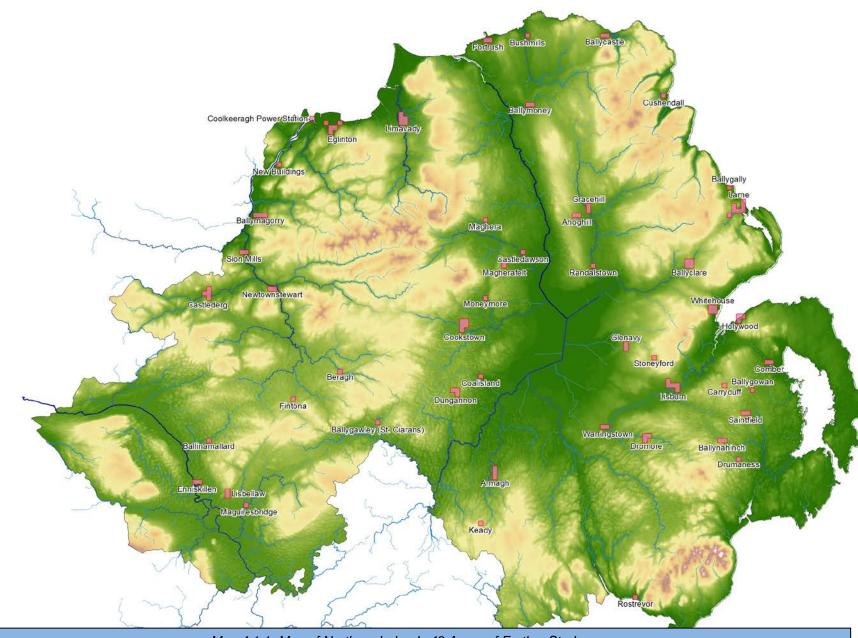
Although the flood risk to these AFS is not specifically addressed within the FRMPs, this approach has provided the information necessary for a more robust assessment of the flood risk regionally. Where it is justifiable, this assessment may lead to the development of a flood alleviation scheme which may be taken forward through the normal business of the drainage authority responsible. The detailed flood maps produced for the 49 AFS will also be used for the purposes of development planning and emergency planning and response. They also serve to increase awareness among the general public, local authorities and other organisations, of the likelihood of flooding and to encourage them to take appropriate action to manage the risk.

	Significant Flood Risk Areas	Areas for Further Study	
Neagh Bann Int. River Basin District	Newry	Magherafelt	Dungannon
	Portadown	Randalstown	Warringstown
	Warrenpoint	Glenavy	Coalisland
	Banbridge	Ballyclare	Keady
	Lurgan	Gracehill	Castledawson
	Glengormley & Mallusk	Cookstown	Rostrevor
	Antrim	Stoneyford	Armagh
	Ballymena	Moneymore	Ballygawley
	Coleraine	Ballymoney	Ahoghill
		Maghera	
North Western Int. River Basin District	Londonderry	Eglinton	Castlederg
	Omagh	Enniskillen	Ballinamallard
	Strabane	Lisbellaw	Coolkeeragh
		Newtownstewart	Sion Mills
		Ballymagorry	Fintona
		New Buildings	Maguiresbridge
		Beragh	Limavady
North Eastern River Basin District	Belfast	Larne	Ballynahinch
	Newtownards	Comber	Lisburn
	C'fergus & Kilroot Power St.	Ballygowan	Saintfield
	Bangor	Holywood	Ballygalley
	Newcastle	Dromore	Drumaness
	Newtownabbey	Bushmills	Carryduff
	Downpatrick	Whitehouse	Cushendall
	Dundonald	Ballycastle	Portrush

Table 4.1 Northern Irelands 20 Significant Flood Risk Areas and 49 areas of further study



Map 4.1 - Map of Northern Irelands 20 Significant Flood Risk Areas



Map 4.1.1- Map of Northern Irelands 49 Areas of Further Study

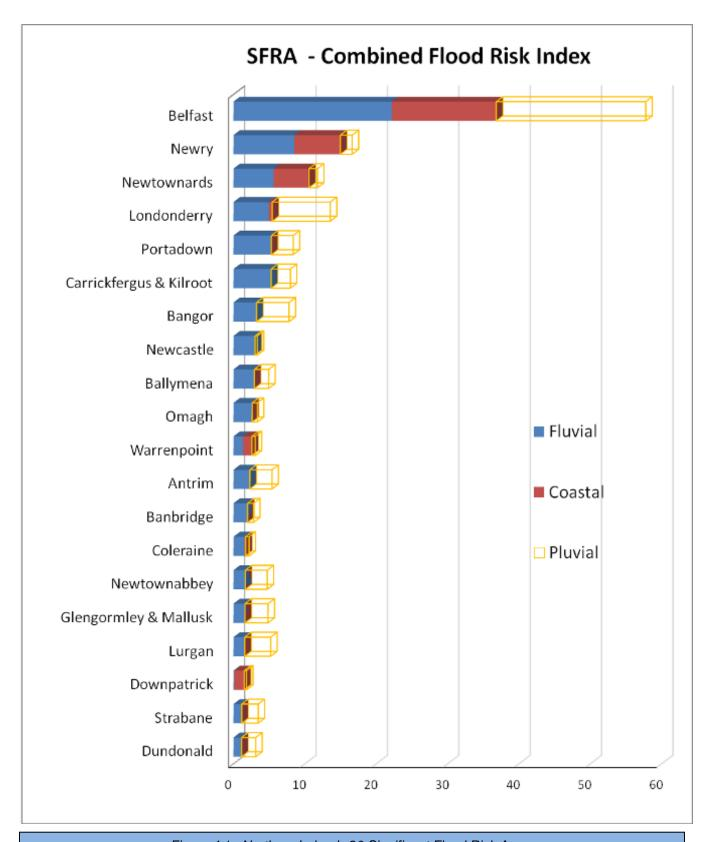


Figure 4.1 - Northern Irelands 20 Significant Flood Risk Areas

# 4.1.4 Flooding in New Areas

Every effort has been made to ensure that the Flood Risk Management Plans (FRMPs) have been based on the best available up to date information at the time of publication. The FRMPs focus on the 20 most significant flood risk areas in Northern Ireland and also mention 49 areas for further investigation. While flood mapping and assessment methodologies provide a high degree of certainty that the areas identified to be at significant risk have been assessed correctly, there is still the chance that future incidences of serious flooding could possibly occur in areas outside those 69 areas. Therefore, it must be recognised that should major flooding occur elsewhere in Northern Ireland outside of those 69 areas, new objectives and measures to address such flooding may be developed and prioritised ahead of those currently included within the FRMPs. Any necessary re-prioritisation of objectives and measures will be included within progress reports on implementing the FRMPs.

# 4.2 Flood Maps

Rivers Agency in conjunction with Planning NI, published the online **Strategic Flood Maps** for NI in October 2008. This first generation of indicative maps was developed to provide a general indication of the areas that may be at risk of flooding from rivers and the sea and used mainly to inform the development planning process. A strategic surface water flood map was added subsequently published in December 2011. Due to the onerous requirement to produce flood maps that cover the whole of the province, it was necessary to develop the strategic flood models using a broad-scale modeling methodology and techniques that had clear limitations. These limitations meant that the estimated floodplain outlines and inundation areas were not considered sufficiently accurate to determine the flood risk to particular properties or point locations.

This strategic level mapping was used for the PFRA and the identification of SFRAs. To facilitate a more robust assessment of the flood risk within the SFRA and inform the development of the development of the FRMPs the Floods Directive requires the preparation of more detailed flood mapping for each of the SFRA. As stated above in section 4.1.3 – Areas of Further Study, the Department has identified an additional 49 AFS and has prepared similarly detailed maps for these areas.

The Floods Directive's requires the preparation of Flood Hazard Maps and Flood Risk Maps, to cover the geographical areas within each of the SFRAs that could flood i low, medium and extreme event scenarios. Within Northern Ireland the following flood return periods have been used for preparing the maps for this range of probability scenarios.

Flood Source	Event Scenario		Model Type		
	<u>High</u>	Medium*	Low	Strategic or Detailed	
Rivers	1 in 10 year	1 in 100 year	1 in 1000 year	Detailed	
	10% AEP	1.0% AEP	0.1% AEP		
Sea	1 in 10 yr	1 in 200 year	1 in 1000 year	Detailed	
	10% AEP	0.5% AEP	0.1% AEP		
Surface Water	1 in 30 year	1 in 200 year	1 in 1000 year	Detailed	

<sup>\*</sup> Flood Hazard Maps are also available for the Climate Change 2030 epoch. These illustrate the estimated floodplains for the year 2030 and are based on the best available predictions for the meteorological conditions and sea levels for that time.

Table 4.2 - Flood Hazard & Risk Map Scenarios

By comparison with the strategic flood maps the accuracy and scope of the information provided by the Flood Hazard and Flood Risk Maps is greatly improved. Most importantly, this mapping is now considered suitable for identifying the level of risk to individual properties and specific point locations.

It should be noted that the surface water mapping for the SFRA continues to be strategic in nature. The surface water maps simply highlight the low spots and depressions in the landscape that may fill with water if the local natural and engineered drainage systems are overwhelmed. These maps are suitable for the purposes of emergency planning and are used by the planning authority to advise applicants of potential water surface flood risk to proposed developments that must be considered and mitigated were appropriate. Importantly, the surface water maps within Flood Maps (NI) are not suitable for decision making in regard to capital investment on infrastructure for the purposes of flood alleviation. Areas that are at high risk of flooding from surface water will continue to be identified through historical flood records and not through broad-scale predictive flood models.

# 4.2.1 Flood Hazard Maps

Flood Hazard Maps essentially describe the characteristics of the predicted flood for each of the flood event scenarios and include information such as the:

- Geographical extent of the estimated flood inundation areas;
- The floodwater depth and height; and
- The flow and velocity of the floodwater.

The Flood Hazard Maps for the 20 SFRA and 49 AFS are available to general public through Flood Maps (NI) which is an interactive online map-viewer that enables users to access the latest flood hazard information available from government. Flood Hazard Map coverage throughout Northern Ireland is extensive and continues to increase. Flood Maps (NI) will continue to display the strategic flood maps for the geographical areas that are not covered by the Flood Hazard Maps. The difference in the uncertainty between the 'strategic' and detailed 'hazard' maps is reflected in how they are displayed within Flood Maps (NI). The hazard maps are published at 1 in 5000 scale to enable the identification of individual properties at risk of flooding, whereas strategic maps are displayed at 1 in 10,000 scale which is more appropriate for assessing the risk at a street/community level.

The publication of the flood maps is designed to:

- Enable flooding agencies, infrastructure providers and others to manage their work to reduce flood risk.
- Encourage people living and working in areas prone to flooding to take appropriate action.
- Inform anyone applying for planning permission if flooding is likely to be a material consideration.

A sample copy of the Flood Hazard Maps available through Flood Maps NI is shown in Figures **4.2.2** and **4.2.2.1**. This map shows the 1 in 100 yr (medium probability) fluvial flood plain for the Westwood Development in Lurgan.

# 4.2.2 Flood Risk Maps

The Flood Risk Maps essentially describe the main adverse consequences of the predicted flood for each of the scenarios listed in Table **4.2**. The specific information that is required to be included in Flood Risk Maps is:

- The number of inhabitants that could be affected;
- The effect on economic activity;
- The areas within nationally important environmental areas that could be flooded, particularly those which could be accidentally polluted from an Industrial Pollution Prevention Control Site.

The Flood Risk Maps prepared for Northern Ireland collate and display this information on a 250m grid. A sample copy of the Flood Risk Maps available through Flood Maps NI is shown in Figure **4.2.2.2.** This map shows the 1 in 100 yr (medium probability) fluvial flood plain for Lurgan. The Department has published Flood Risk Maps for fluvial (river) and coastal flood risks on the Department's website.

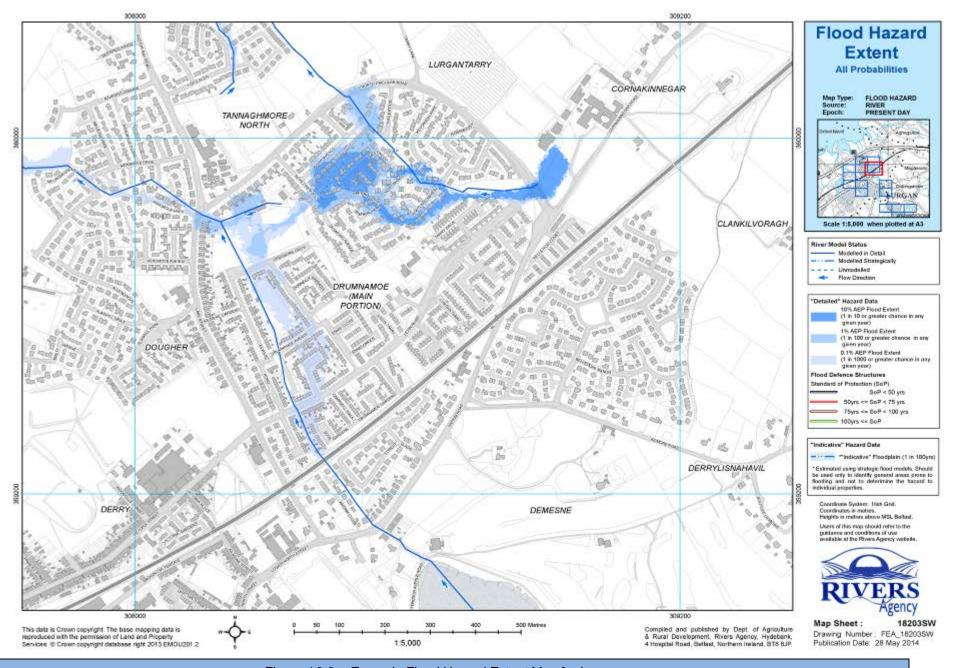
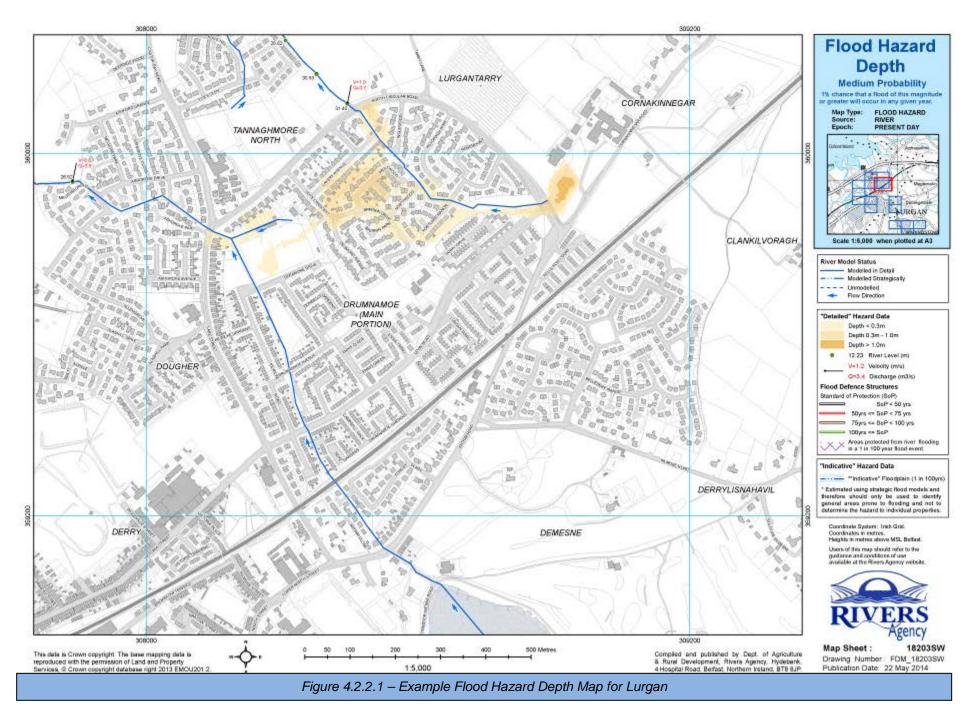


Figure 4.2.2 – Example Flood Hazard Extent Map for Lurgan



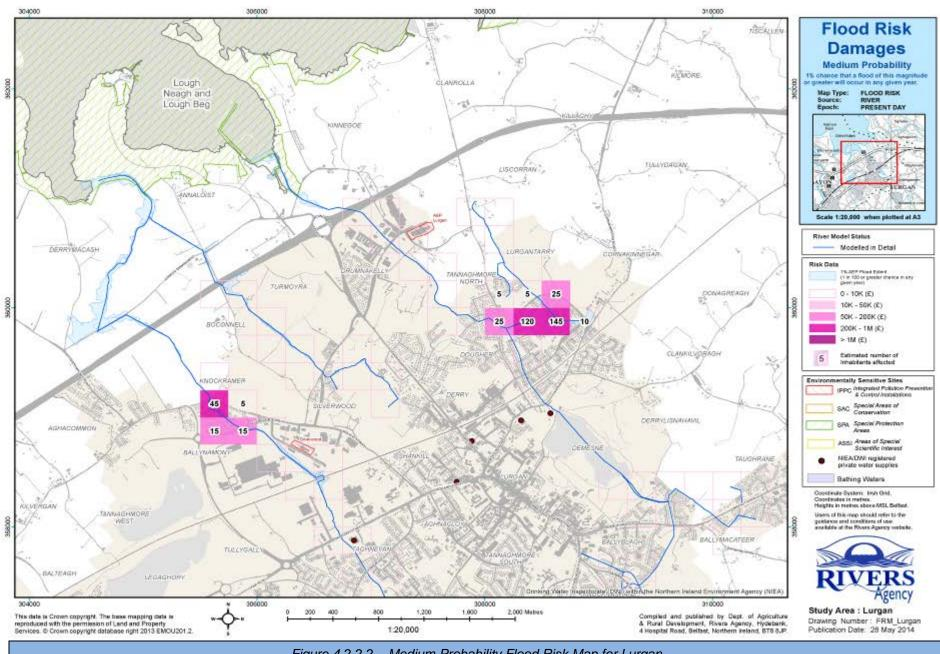


Figure 4.2.2.2 – Medium Probability Flood Risk Map for Lurgan

# **Mapping for Climate Change**

The Floods Directive does not specifically require the preparation of flood maps that take account of climate change. However, it is widely accepted that our climate is changing and that with the passage of time, extreme rainfall events may become more frequent and intense and the sea around our coastline will rise and become stormier. The Department recognises that that the long-term flood risk management decisions that are taken today, will only be sustainable if they are future proofed and take into account the potential increased flood risk from climate change. This is particularly important for decisions in relation to the provision of flood defences and development planning. Therefore, to inform these important decisions the Department has prepared a range of climate change flood hazard maps. These maps illustrate the estimated flood plains for the year 2030 and are based on the best available predictions for the meteorological conditions and sea levels for that time. The medium probability climate change (2030 year) epoch flood maps for each of the main flood sources are available through Flood Maps (NI).

# **Reservoir Inundation Maps**

Reservoir inundation maps are not available at the time of the publication of the FRMPs. Rivers Agency is developing predictive flood models for each of the Controlled Reservoirs that have been identified. This will facilitate the implementation of the Reservoirs Act (Northern Ireland) 2015. It is anticipated that maps highlighting the potential flood inundation areas resulting from an uncontrolled release of water from these reservoirs will be available in early 2016 and will be published in Flood Maps (NI).

# 4.3 Communication and Engagement

The Floods Directive Regulations place a general duty on government departments and other public bodies to execute and coordinate their relevant functions 'in a manner which secures compliance with the requirements of the Floods Directive.' It also requires that appropriate steps are taken 'to provide opportunities for the general public and public bodies to participate in discussion and the exchange of information or views in relation to the preparation of the plan and, in particular, shall give access to the documents and information used in such preparation.'

# 4.3.1 General Arrangements for Stakeholder Involvement

The general arrangements that were established to secure compliance with the requirements of the Directive in relation to communication and engagement are outlined in the Timetable and Work Programme for the Preparation of Flood Risk Management Plans which was published for public consultation on 20 December 2012.

The consultation network that was set up to ensure that all relevant stakeholders had an opportunity to participate in discussion and the exchange of information and views in the preparation of Flood Risk Management Plans is illustrated in Figure 4.3. The roles of the main groups in this process are as follows.

#### **Floods Directive Steering Group**

The successful implementation of the Floods Directive requires effective communication, cooperation and coordination across a number of government departments, agencies, councils and a government owned company NI Water. To ensure that there is an appropriate level of engagement and commitment within government, DARD Rivers Agency, as Competent Authority for the Floods Directive, set up the cross-departmental Floods Directive Steering Group in January 2008. This group, which comprised senior representatives from all of the key government stakeholders with an interest flood risk management, was responsible for providing the strategic direction for the implementation process and ensured that each organisation undertakes its functions and aligned its policies in a manner that supports the effective implementation of the Directive in Northern Ireland.

#### Floods Directive Stakeholder Group

The Floods Directive Stakeholder Group was established in June 2009 to satisfy the Directive's requirement to encourage the active involvement of interested parties in the development of the Flood Risk Management Plans. This Group includes representatives from both statutory and non-statutory organisations with broad range of interests including the environment, fisheries, navigation, transportation networks, essential services (such as water, sewerage and telecommunications), insurance, flood emergency planning/response, business and health and social care. This Group is an effective conduit for the transfer of relevant information to and from knowledge holders and ensures that key stakeholders have an opportunity to identify and consider all issues, challenges and opportunities associated with potential flood mitigation measures within a catchment based flood risk management framework.

#### **Flood Forum Groups**

A Flood Forum Group has been established for each the three River Basin Districts (i.e. one for each FRMP area) since March 2013. However, the North East Forum has essentially grown through an expansion of the membership of the Belfast Flood Forum which has been in existence since May 2010. The aim of the Flood Forums is to create the opportunity for local community groups, relevant NGOs and the public, through their elected representatives, to influence and contribute to the development of the Flood Risk Management Plans. The aim of the Forums is to:

- raise the general awareness of flooding at the local community level and to input into the aims and objectives of the Flood Risk Management Plans;
- create the opportunity for all groups, organisations and individuals to share their knowledge and experience of local flooding with decision makers and;
- contribute to the development of flood mitigation solutions that are affordable, appropriate for the local area and support the environmental objectives of the Water Framework Directive.



Photo 4.3 – Local Flood Forum 20<sup>th</sup> January 2015, Greenmount, Antrim

# 4.3.2 Public Consultation on the Draft Flood Risk Management Plan

The Directive requires that draft Flood Risk Management Plans are published not less than one year before the beginning of the period to which they relate and that the public and statutory consultees are invited to make representations on the Plans.

In accordance with this requirement, the draft Flood Risk Management Plan was published for consultation on Rivers Agency's website on 22 December 2014 with hard copies available on request. Details of the

consultation were advertised in the main local newspapers and on the Department's website and representations on the Plan were invited throughout a six month consultation period which ended on 22 June 2015. The timing of the consultation on the draft FRMPs was coordinated with the Northern Ireland Environment Agency's public consultation on its Draft River Basin Management Plans that were produced in compliance with the Water Framework Direction. The coordination of these consultations is a requirement of the Floods Directive and aims to secure efficiency in obtaining the active involvement of parties with a common interest in the objectives of both Directives. In total the Department received twenty eight responses to the public consultation on the draft FRMPs which included:

8 from Councils / Local Government

5 from Government bodies

5 from environmental organisations

4 from fishing organisations

2 from blue light responders

1 from farming Industry

1 from a political party

1 from and independent consumer organisation

1 from a professional engineering organisation

The Response to the Consultation on the draft Flood Risk Management Plan was published week commencing 30<sup>th</sup> November 2015 and is available on the DARDNI website via the link: <a href="https://www.dardni.gov.uk/publications/response-consultation-draft-flood-risk-management-plan">https://www.dardni.gov.uk/publications/response-consultation-draft-flood-risk-management-plan</a>.

The Department has taken into account all of the views and representations that it received on the draft Plans and made appropriate changes to the Plans were it has determined that this was justified. A summary of the substantive changes that were made to the FRMPs as a consequence of the representations received from the consultation exercise can be found in Appendix B.

#### 4.3.3 Other Public Information Measures

In addition to the Directive's requirements to actively involve and consult with interested parties in the production of the FRMPs it was also necessary to make available to the public, the preliminary flood risk assessment and the flood hazard maps and flood risk maps.

The Preliminary Flood Risk Assessment for Northern Ireland was published and made available for public inspection through the Department's website on 22 December 2011 with hard copies available on request.

The flood hazard and flood risk maps for each of the 20 Significant Flood Risk Areas were prepared and made available to the public on 22 December 2013. Initially maps were available only for specific locations on request and supplied on paper or as digital PDFs. Public accessibility to the flood hazard maps was significantly improved on 2 June 2014 when Rivers Agency launched its web-based interactive flood map service for Northern Ireland, Flood Maps (NI). Through Flood Maps (NI) the public have direct access to the detailed flood hazard maps for each of the 20 SFRA and the 49 Areas for Further Study. Public awareness of the flood maps was generated through a publicity campaign which involved local television, radio and newspapers and was supported by the DARD Minister.

#### 4.3.4 Cross-Border Coordination in International River Basin Districts

In recognition of the fact that many river catchments throughout Europe cross national boundaries, the Floods Directive requires that Member States coordinate their flood risk management practices in shared river basins and shall in solidarity not undertake measures that would increase the flood risk in neighbouring countries. Northern Ireland shares 3 (International) River Basin Districts (RBD) with the Republic of Ireland; the North Western IRBD, Neagh Bann IRBD and Shannon IRBD. In the case of the Shannon IRBD, only 3.5km² of its 18,000km² is located within Northern Ireland and therefore for practical purposes the responsibility for the preparation of the FRMP for this RBD rests solely with the RoI.

To ensure that a coordinated approach is adopted for the two substantive IRBDs, and building upon a longstanding history of cooperation between the two organisations, working groups on the implementation of the Directive have been established between the OPW and the Rivers Agency. These groups have taken into account the catchment areas, their flood history, topography and the significant flood risk areas within them, in order to assign and plan work between the two jurisdictions.

It was been decided that Rivers Agency and the Office of Public Works will develop their FRMPs separately within their own jurisdictions but will closely coordinate on all technical matters and proposed flood mitigation measures. There is no likelihood that any measures will be taken in one jurisdiction that will increase the flood risk in the other.

The two main cross- border groups set up to coordinate the activities and share information are the Cross Border – Floods Directive Implementation Group and the Cross Border – Floods Directive Technical Coordination Group. The specific aims of these groups are described in the Figure **4.3**.

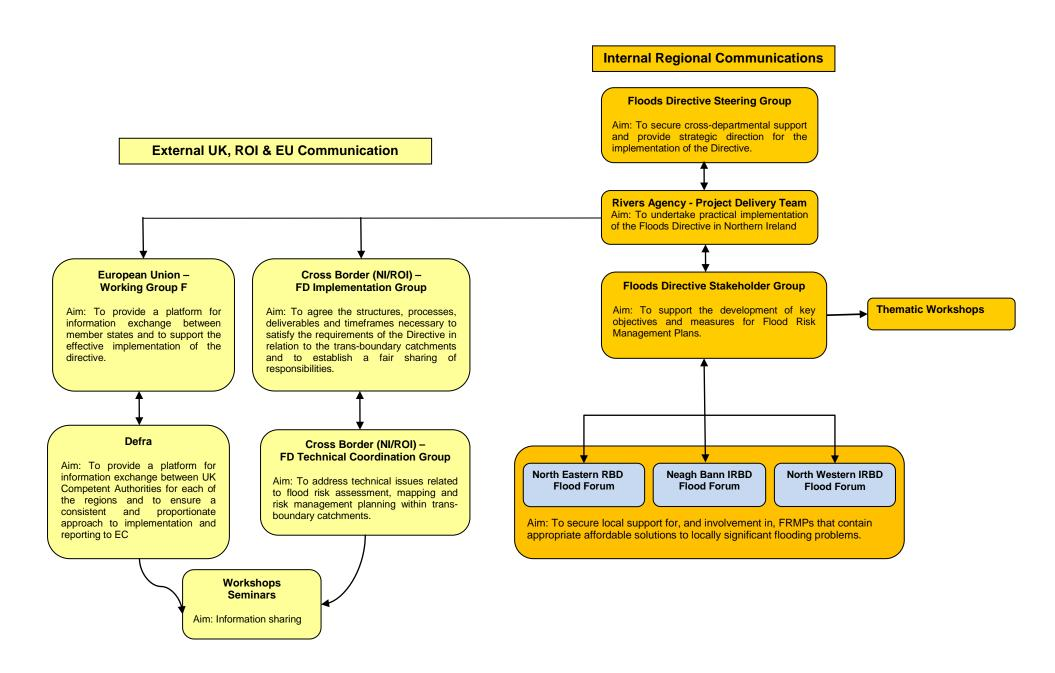


Figure 4.3 – Floods Directive Communication/Engagement Network

# 4.4 Flood Risk Management Organisations

The management of flood risk is the responsibility of a number of organisations, mainly Rivers Agency, Transport NI, NI Water, Planning NI and Local Councils. Their respective roles and functions in relation to flood risk management are described below.

# **River Agency**

The Department of Agriculture and Rural Development (DARD) is the statutory drainage and flood defence authority for Northern Ireland. The Department is also the competent authority in Northern Ireland for the implementation of the EU Floods Directive, which reinforces the legislative basis for the Agency's flood risk management role.

Under the terms of the Drainage (Northern Ireland) Order 1973, the Department has permissive powers to:

- Maintain watercourses and sea defences which have been designated by the Drainage Council for Northern Ireland.
- Construct and maintain drainage and sea defence structures.
- Administer advisory and enforcement procedures to protect the drainage function of all watercourses.

In addition to its role under the Drainage Order and Floods Directive, the Agency is also has a responsibility for:

- Taking forward legislation on reservoirs safety;
- Maintaining flood defence and drainage infrastructure assets;
- Constructing new flood infrastructure to provide enhanced flood protection to people and property;
- Providing a flood emergency response service during flooding events;
- Fulfilling the role of Lead Government Department for the Co-ordination of Flooding Emergencies;
- Providing advice on flood risk;
- Providing advice to business, developers and the public on drainage and flood related issues;
- Providing advice to Planning NI on the flood related aspects planning policy and to Local Councils
  on Local Development Plans and planning applications.

Further information on Rivers Agency can be found on the NI Direct web site, Rivers and flooding.

# **Northern Ireland Water (NIW)**

NI Water is a Government Owned Company, set up in April 2007 to provide Northern Ireland's water and sewerage services including the collection of surface water. As owner of the key urban drainage infrastructure, NI Water has a major role to play in cooperation with the other drainage agencies, Rivers Agency and Transport NI, to manage the risk from surface water flooding. NI Water is committed to:

- Work with Rivers Agency, Transport NI, Councils and other relevant stakeholders to develop and contribute to the implementation of integrated solutions to manage surface water flood risk in urban areas (for example, the Living with Water Programme);
- Contribute to the development and implementation of sewerage recommendations and policies arising from the Stormwater Management Group in relation to future sustainable drainage planning;
- Implement drainage and sewerage related measures set out in FRMPs;
- Contribute to the delivery of an efficient and effective coordinated response from Government during flooding incidents; and
- Implement the inspection and maintenance requirements of the Reservoir Bill to reduce the flood risk from Controlled Reservoirs.

NI Water also maintains a register of properties at risk of sewer flooding (DG5 Register) and delivers a prioritised programme of works to remove properties from this register in accordance with targets agreed with the Utility Regulator.

The Department for Regional Development has responsibility for the policy on water and sewerage services in Northern Ireland under the Water and Sewerage Services (Northern Ireland) Order 2006. This responsibility will pass to the Department for Infrastructure when established in May 2016.

#### **Transport NI**

Transport NI is the sole Roads Authority in Northern Ireland. It has responsibility for over 25,000 km of public roads, together with 9,000 km of footpaths and a substantial number of bridges, street lights and public car parks.

Transport NI deals with the impacts of roads-related flooding. They maintain road drainage systems, organise road closures and traffic diversions, clear blockages during flooding and remove debris once the flood has receded. They will also take action to protect property that may be affected by road flooding.

Transport NI applies Sustainable Drainage Systems (SuDS) solutions to schemes costing in excess of than £1 million.

# **Planning NI**

From 1 April 2015 the Northern Ireland planning system was reformed and restructured from a unitary system, where all powers rested with the Department of the Environment, to a new two-tier model of delivery whereby local councils have primary responsibility for the implementation of the following key planning functions:

- preparation of local development plans;
- development management (excluding regionally significant applications); and
- planning enforcement.

DOE, Planning NI retains responsibility for planning legislation, regional planning policy and the determination of regionally significant and called-in applications. It also provides oversight, guidance for councils, governance and performance management functions.

The DOE's Strategic Planning Policy Statement for Northern Ireland (SPPS), published in September 2015, sets out the regional planning policies for securing the orderly and consistent development of land under the reformed two-tier planning system. The SPPS is consistent with the Executive's Regional Development Strategy 2035 (RDS 235) which sets out the framework for the spatial development of Northern Ireland.

The SSPS produced by Planning NI must be taken into account by councils in the preparation of their Local Development Plans and are material to all of their decisions on individual applications and appeals. Included within the SSPS are the policies that describe how potential flood risks must be taken into account and in essence these are designed to prevent inappropriate new development that will be at risk of flooding or which may increase the flood risk elsewhere.

Planning NI's strategic policy functions will transfer from DOE to the new Department for Infrastructure which is to be formed in May 2016.

Further information on Planning NI can be found on the website Planning NI.

#### **Local Government**

As mentioned earlier, from 1 April 2015, the responsibility for planning is shared between the 11 local councils and the Department of Environment. Within this two-tier system, councils have a responsibility for the preparation of Local Development Plans for their areas, taking decisions on the majority of planning applications and planning enforcement. Consequently, councils have a key role to play in preventing inappropriate development in areas known to be at risk of flooding or that may increase the risk of flooding elsewhere.

Local Government also has a key role in undertaking co-ordination and support activities to facilitate the emergency response to flooding in conjunction with the statutory authorities. Emergency Planning Coordination Officers (EPCOs), and a Regional Local Government Coordinator continue to have a key role in facilitating emergency response activities in relation to flooding both at a local and regional level.

The interaction between the key organisations, including Local Government, in relation to the co-ordination of the emergency response to flooding is detailed in the OFMDFM 'Framework for the Co-ordination of Flooding Emergencies'.

In addition, Emergency Planning Groups (EPGs) have recently been set up and these provide a forum to focus on flood emergency response action. Councils also have a leading role in the 'recovery phase' after a flooding event has occurred.

In the immediate aftermath of significant flooding within their areas, Councils have a responsibility for the administration of the 'Scheme of Emergency Financial Assistance to Councils '(SEFA). SEFA offers individual householders, who have suffered severe inconvenience due to flooding, immediate practical assistance in the form of a monetary payment, to ensure homes are made habitable as quickly as possible.

# Impacts of Organisational Changes within government on Flood Risk Management Plans

In producing these Flood Risk Management Plans (FRMPs), it should be recognised that major changes in both local and central government in Northern Ireland are underway. These changes may impact on organisations and people responsible for implementing the FRMPs.

In relation to the 'Prevention' aspects of Flood Risk Management `there is a need to ensure that flood risk continues to be given full consideration within the new development planning processes by both DoE and the

11 new council planning departments. Rivers Agency will work with council planning departments to ensure that they have the necessary information to appropriately consider flood risk as part of the planning process.

During the early period of the forthcoming Flood Risk Management Planning cycle, there will be significant changes made to government departments in Northern Ireland. Fundamentally the number of departments will reduce from twelve to nine. In relation to Flood Risk Management, the Department's Rivers Agency is to join up with the DRD infrastructure agencies of Transport NI and NI Water in the formation of a new Department for Infrastructure (DfI). This is recognised as a positive step for managing flood risk as the 3 main providers of drainage infrastructure will be located within the one department from May 2016.

In taking forward the proposed measures, in these Flood Risk Management Plans it should be recognised that the achievement of the objectives within the Plans will depend on resource and capital funding being available.

# Office of Public Works, Republic of Ireland

The Office of Public Works (OPW) is the lead State body for the coordination and implementation of Government policy on the management of flood risk in the Republic of Ireland. The OPW has a long history of working closely with colleagues in Rivers Agency on areas of common interest and, as both organisations are the competent authority for the implementation of the Floods Directive in their respective territories, are sharing information and coordinating activities on the development of FRMPs for shared International River Basin Districts. Further information on the OPW can be found at the following website <a href="https://doi.org/10.1007/jhp.10.2007/jhp.1

# 4.5 Flood Risk Management Groups

A number of groups have been established in recent years to take forward various initiatives, both at strategic and operational level.

# Flood Strategy Steering Group

The Flood Strategy Steering Group (FSSG) was established in 2003 to provide oversight and direction to ensure the co-ordinated multi-agency response to flooding emergencies. The role of the group is to:

- Develop strategies to improve flood response;
- Provide a steer to the Flood Working Groups linked to the Emergency Planning Groups (EPGs) which deal with issues at an operational level;

- Monitor and review the effectiveness of flood response during and following major events; and
- Ensure that there are effective communication channels and processes in place at strategic level among the flood response organizations.

#### Membership

The FSSG comprises membership from the following organisations:-

- Rivers Agency (Chair)
- Transport NI
- NI Water
- Department of Agriculture & Rural Development (DARD) Core
- Department of Regional Development (DRD) Core
- Local Government Emergency Planning
- Police Service Northern Ireland (PSNI)
- Northern Ireland Fire & Rescue Service
- NI Direct

# **Multi-agency Civil Emergencies Preparedness Groups (EPGs)**

Four additional multi-agency Civil Emergencies Preparedness Groups (EPGs) (North, South, East and West) have now been formally established alongside the existing Belfast Resilience Group.

#### Each EPG is responsible for:

- agreeing a joint approach to emergency preparedness and response and co-ordinate the multiagency planning effort;
- conducting local risk assessments to provide a robust basis for planning;
- ensuring that relevant multi-agency plans, procedures, training and exercising are in place to address all local area risks; and
- addressing the implications of regional initiatives and the work/ decisions of the Civil Contingencies
   Group (NI) for the local area.

# Flood Investment and Planning Group (FIPG)

The FIPG was established in the aftermath of the severe flooding which occurred in June 2012 and in response to concerns that greater collaboration between government departments was required to effectively manage the risks from flooding when there is no obvious infrastructure "owner". The causes of flooding are often complex due to hydraulic inter-dependencies between our sewerage and drainage networks, rivers and the sea. The Group comprises members from DRD Water Policy and the three agencies with a drainage responsibility; NI Water, Transport NI and Rivers Agency. FIPG will not be involved in flooding issues which are considered to be the sole responsibility of one of the drainage agencies.

The role of the FIPG is to ensure that there is a coordinated approach to the investigation flood of flooding, agree responsibilities, propose potential solutions, prioritise investment and ensure joint responses including making the case for investment.

# **Living with Water Programme Board**

It is acknowledged that Belfast's drainage infrastructure requires significant future capital investment in order to, enhance the water environment, reduce the risk of flooding and allow for the continued economic growth of the city. To facilitate the development of optimum solutions to address the flooding and environmental risks arising from the drainage network, it was agreed by the NI Executive in July 2014 that the Department of Regional Development (DRD) should set up an inter-departmental group to produce a Strategic Drainage Infrastructure Plan for the city. This plan will be developed through the Living with Water Programme which is being progressed through a series of interlinked work package. The Programme Board includes representatives from DRD water Policy, NI Water, Rivers Agency, Transport NI, Belfast City Council, Department of Environment, NI Environment Agency, Department of Finance and Personnel and the Strategic Investment Board. All of these organisations will contribute to the development of the resulting Strategic Drainage Infrastructure Plan. Further details of the Living with Water Programme can be found in section 7.1.7.

# **DRD Water Policy Division**

Department for Regional Development's Water Policy and Shareholder Division is responsible for advising Northern Ireland Assembly Ministers on policy in relation to the water and sewerage industry and for discharging the DRD's statutory and other duties under the Water & Sewerage Services (NI) Order 2006.

They are responsible for contributing to the health and well being of the community and the protection of the environment by developing and maintaining the policy and regulatory environment to provide a modern, high quality water and sewerage service, at the lowest possible cost.

The main areas of responsibility are:

- legislative framework for the water and sewerage industry
- strategic planning on water and sewerage service related environmental and social matters
- policy advice on water and sewerage issues
- regulatory governance of the water industry
- DRD's regulatory role on water and sewerage services
- coordination of flood investment planning by NI Water, Rivers Agency and Transport NI
- NI Water subsidy and charging policy
- Communication and Co-ordination with NI Water's Stakeholders
- Development of the Long Term Water Strategy and it's delivery Action Plan
- Programme Management for Strategic Drainage Investment Planning

# Stormwater Management Group (SMG)

The Stormwater Management Group (SMG) is an inter-departmental policy coordination and implementation group that was established in 2011 to facilitate the implementation of the NIEA's Strategy for Promoting the Use of Sustainable Drainage Systems within Northern Ireland. It is jointly chaired by NIEA's Water Management Unit (WMU) and DRD's Water Policy Division and has cross-departmental support with representatives from Rivers Agency, NI Water and the Utility Regulator. The fundamental aim of the SMG group is to examine a range of approaches to develop a more integrated, catchment based approach to stormwater management in reducing flood risk.

# Section 5

## **North Western RBD - SFRAs**

# Flood Risk Assessment & Measures

#### 5.1 River Basin Overview

This Flood Risk Management Plan is based on the *North Western River Basin District* (see Figure 5.1.1 below). The North Western River Basin District covers an area of around 4,900 km². It takes in large parts of County Fermanagh, County Londonderry and County Tyrone. The area is very mountainous, with the Sperrins in the east, and this topography contributes to the low average population density in the District. Most of the urban areas are located beside rivers. In rural areas, many people live in small villages or single dwellings.

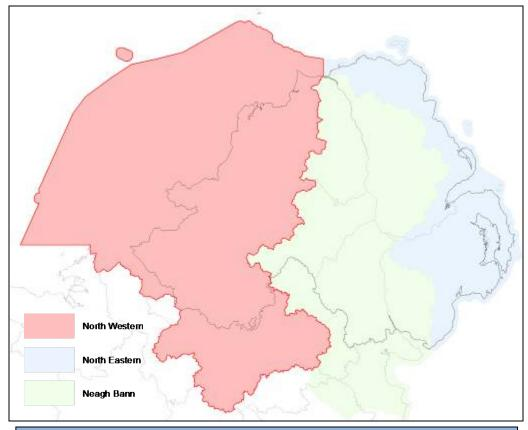
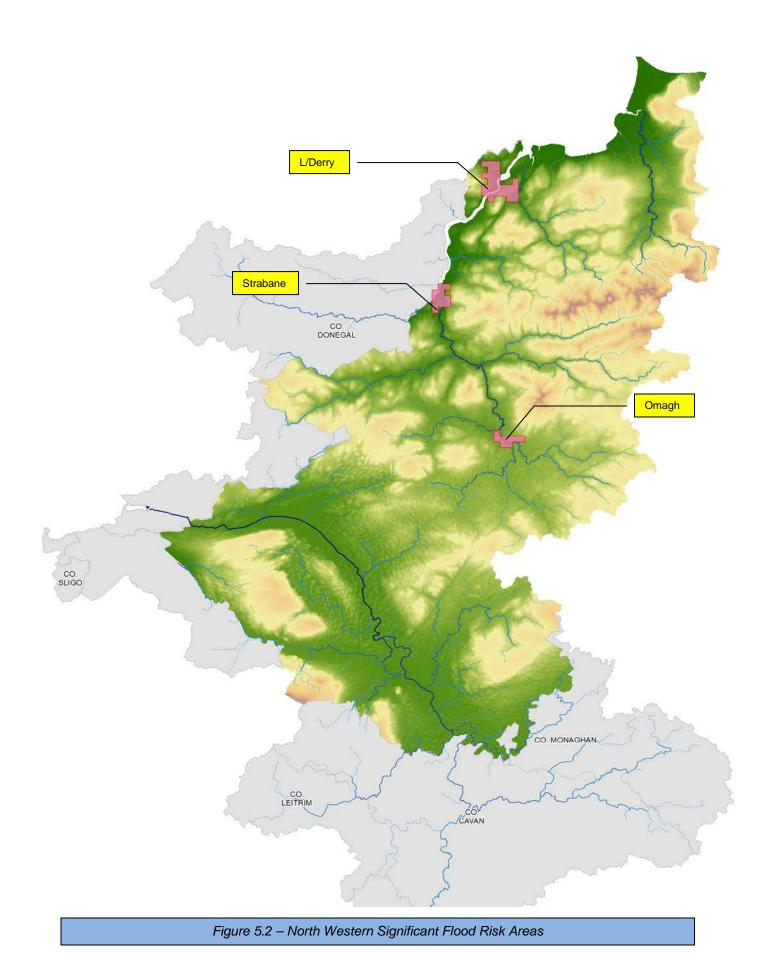


Figure 5.1.1 – North Western River Basin District (N.I. Portion Pink)

#### 5.2 Areas of Significant Flood Risk

Following the Preliminary Flood Risk Assessment (PFRA) in 2009, twenty areas of potential significant flood risk were identified within Northern Ireland. Three of the Significant Flood Risk Areas (SFRAs) are located in the North Western River Basin District and named as follows:-

- Omagh
- Strabane
- Londonderry



### 5.3 Omagh Significant Flood Risk Area – Strule LMA

The core boundary of the Omagh SFRA, which has been determined through the PFRA, is located within the Strule Local Management Area (LMA) and illustrated in Figure 5.3.1 below.

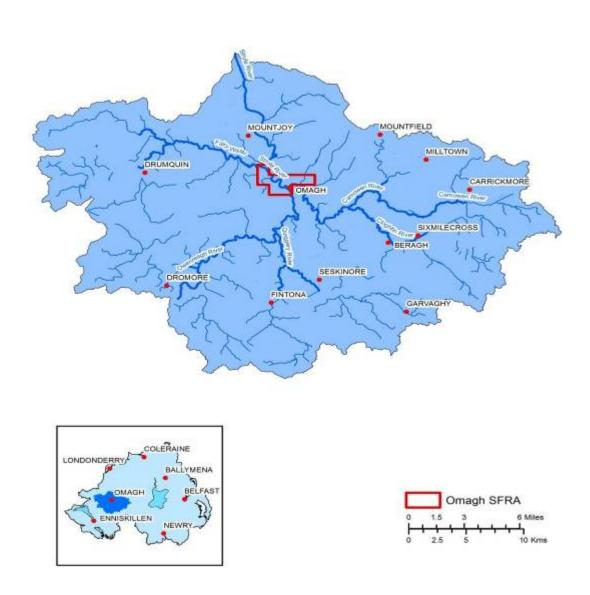


Figure 5.3. - Omagh SFRA and Strule LMA

#### 5.3.1 Flooding History



Photograph 5.3.1 - Upstream of Campsie Bridge on the Drumragh River

Omagh Town has flooded 6-8 times in the last century. This problem is caused by the urban development right at the confluence of two main watercourses, the Drumragh River and the Camowen River. The most recent flood event was October 2011 where the flood walls in Omagh Town came within 200-300mm of over topping. Omagh Town is also susceptible to surface water flooding as the surface water cannot enter the watercourse in flood conditions and, therefore, it is pumped over the flood defences by NI Water pumping stations. Omagh Town currently has 3 NI Water storm pumping stations; all of which have a main pump, assist pump, and a duty standby pump. Many of recent flood reports relate to areas of the town near the confluence of the Drumragh and Camowen Rivers and the reach of the River Strule just downstream of the confluence.

#### 12 June 2007

Intense storms developed across central parts of Northern Ireland from late morning on 12 June 2007. The storms were typically intense and slow moving summer rainfall events. In the Omagh area 95mm of

rain fell in the day and much occurred during a three hour period in the afternoon. This is the highest daily rainfall total recorded in that area since records began in 1872.

#### 17 October 2011

Although there was no major flooding in Omagh on 17 October 2011 the water level in the River Strule was extremely close to the top of the existing floodwalls.

#### Description of some major flood events

The town of Omagh is situated at the confluence of the Drumragh and Camowen rivers which join to form the River Strule. The town has a long history of fluvial flooding and has suffered major flood events in 1909, 1929, 1954, 1956, 1969 and 1987. Many of these flood events have resulted in the inundation of hundreds of properties and it is reported that there was a loss of life due to a drowning as a consequence of the flood in 1929. Flood protection works, which included channel improvements, flood banks, and concrete flood walls, were commenced in the mid 1950s. When completed in 1961 it is estimated that the scheme provided protection to floods with a 50 year return period (2% AEP). These defences failed to protect the town from an estimated 1% AEP flood event which occurred in 1969 and as a consequence further works to improve the defences were undertaken in the 1970s. In 1987 the defences were breached yet again by the largest flood event on record which was estimated at the time to be a 170 year flood. Subsequent to this event a major scheme to upgrade the defences was undertaken in the early 1990s and since that time the defences have not been overtopped by the rivers although there has been some, albeit much reduced, flooding due to surface water drainage problems behind the defences, most notably in 1999 and 2007. In October 2011 there was an extreme flood event in the rivers running through the town that is estimated to have a return period of around 120 years and the defence systems performed very effectively.

#### 5.3.2 PFRA – Identification of Potentially Significant Flood Sources

According to the Preliminary Flood Risk Assessment (Dec 2011) the town of Omagh, in terms of the potential adverse consequences of flooding, is ranked 10th of the twenty SFRA within Northern Ireland (see Figure 4.1). On the basis of this initial assessment, which was undertaken using the strategic flood maps, the predominant flood risk to the town was considered to arise from fluvial flooding.

It should be noted that the PFRA flagged up the potential for significant fluvial flooding at Omagh because this national assessment is based on strategic 'undefended' flood models which ignore the presence of existing flood defence systems such as the Omagh Flood Walls. Therefore, the assessment is in effect based on the worst case scenario, as it assumes there is no benefit from the defences. This precautionary approach has been taken because at the time of the assessment there was a degree of uncertainty about the level of protection that each of the existing flood defence systems provides. By

adopting this approach, the urban areas that are located behind existing flood defence structures were determined to be SFRA by default and as a consequence detailed Flood Hazard/Risk Maps had to be prepared in compliance with the requirements of the EU Directive. This provided the opportunity to undertake the detailed structural assessments and flood modelling necessary to remove the uncertainty and establish the actual level of protection offered by these defences. The detailed flood maps will, therefore, give a more accurate prediction of the flooded areas that may have been over estimated/under estimated or missed by the strategic flood maps.

#### 5.3.3 Catchment Description

The Strule River catchment is mainly rural with Omagh the largest urban area. The main tributaries, the Drumragh River and the Camowen River, rise in the hills to the east of Omagh and flow in a north westerly direction to Omagh to join the River Strule.

To facilitate a more robust assessment of the level of flood risk to Omagh from rivers, Rivers Agency developed detailed predictive flood models. Details of the models and their output are described in the following sections.

#### 5.3.4 Fluvial Flood Risk Assessment

#### **Flood Model**

The model used to assess the fluvial risk to Omagh settlement is an Infoworks ICM 2D model, developed by a Rivers Agency Consultant.

#### Fluvial Flooding Mechanism

#### **Town Centre**

Figures 5.3.4.2 and 5.3.4.3 illustrate the predicted extents of the potential flooding from the River Strule, River Camowen and Drumragh River and details of the impact of the flooding on property and key infrastructure is summarised in Table 5.3.4.1. The main flood risk along these rivers is a result of flood water conveying around the back of the lock keepers cottage at King James Bridge and the overtopping of flood defences. The medium risk 1% AEP (1 in 100 year) flood hazard map indicates fairly extensive flooding to residential and non residential property at the confluence of the Drumragh River and Camowen River with the Strule River. The areas affected include:-

- High Street
- Market Street
- Drumragh Avenue
- Campsie Road
- Mountjoy Road

- Sedan Avenue
- Dublin Road
- Irishtown Road
- Bridge Street.

From the modelling, Standards of Protection (SoP) for Rivers Agency's flood defences have been determined. The Strule has a SoP varying from 1 in 75 year to 1 in 100 year. The section of flood wall between Lisanelly Avenue to Strule Bridge has a SoP of 1 in 75 year. The right hand bank of the Camowen upstream of the Strule Bridge also has this SoP. However, the left hand bank of the Camowen at the same location has only a SoP of 1 in 50 year. The Drumragh also has a SoP of 1 in 50 year upstream of Strule Bridge. The 1% AEP (1 in 100 year) event flood hazard map indicates extensive flooding to residential and non residential property near the confluence of the Drumragh River, Camowen River and Strule River. It should be noted that there are other structures that act as flood defences. From Table 5.3.4.1 flooding from the 1% AEP event is estimated to affect 185 residential and 338 non-residential properties with a damage cost of around £47,876,804.

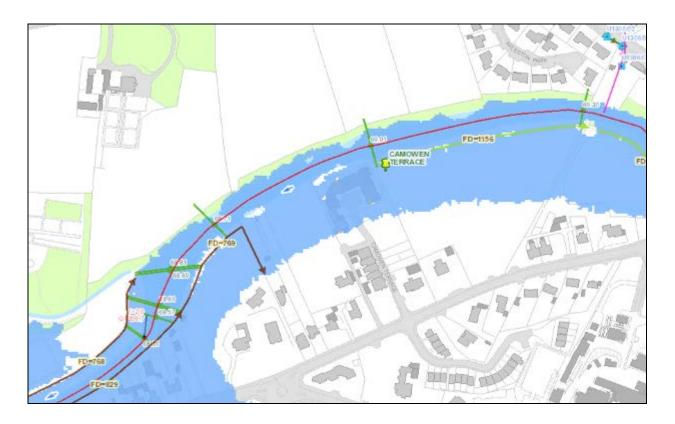


Figure 5.3.4.1 – Nursing home on Camowen Terrace, Omagh, at 1% AEP

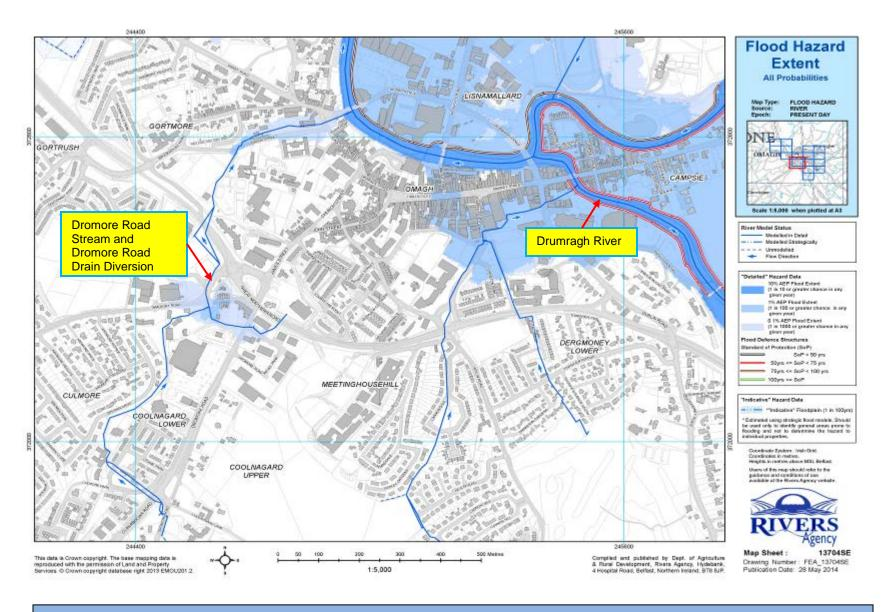


Figure 5.3.4.2 - Flood Hazard Extent Map for Omagh Town Centre - South

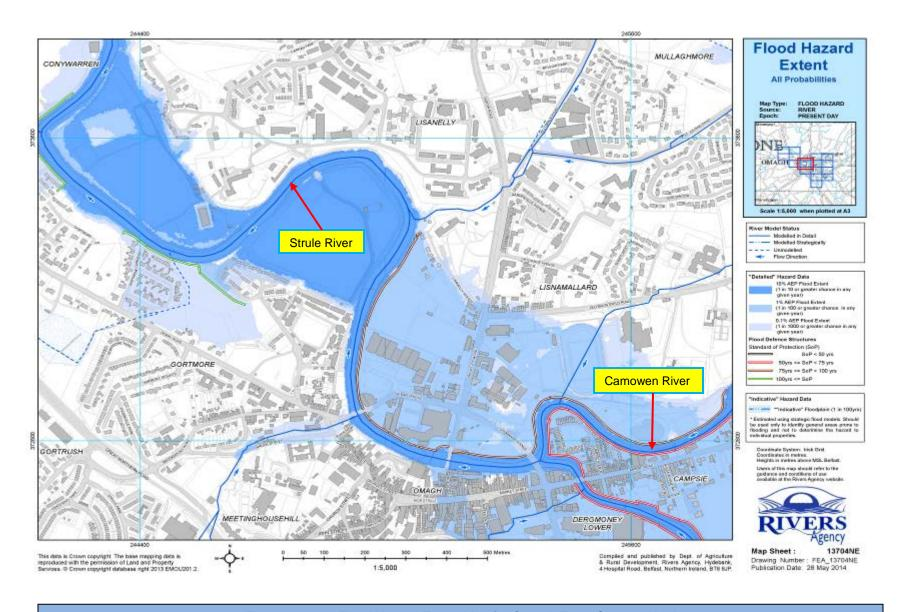


Figure 5.3.4.3 - Flood Hazard Extent Map for Omagh Town Centre - North

Table 5.3.4.1 - Omagh SFRA- Town Centre			
Potential Adverse Consequences – Fluvial Flooding			
	Flood Event % AEP		
	10% AEP	4% AEP	1% AEP
Residential (Nr)	2	9	185
Non Residential (Nr)	18	80	338
Economic Damage (£)	£47,399	£2,713,104	£47,876,804
Annual Average Damage (£)		£1,194,16	0
Present Value (£)		£35,824,80	00
IPPC sites (Nr)	0	0	0
Community Assets (Nr)	0	0	6
2		_	•
Care Homes	0	0	0
GP Surgery's	0	0	4
Fire stations	0	0	0
Hospitals Police Stations	0	0	0
Schools	0	Ö	1
Key Infrastructure (Nr)	1	7	18
NIW Wastewater Treatment Works	0	0	0
NIW Sewage Pumping Stations	0	1	3
NIW Water Treatment Work	0	0	0
NIW Treated Water Pumping Stations	0	0	0
NIE Substation 6to11kV	1	6	15
NIE Substation 33kV	0	0	0
NIE Substation 275kV	0	0	0
NIE Substation 110kV	0	0	0
Road Service - Trunk Road	0	0	0
Environmental Designated sites (Nr)	0	0	0
AONB	0	0	0
ASSI	0	0	0
Environmentally Sensitive Areas	0	0	0
Maritime Nature Reserve	0	0	0
Nature Reserve	0	0	0
RAMSAR SAC	0	0 0	0 0
SAC Sites of Local Nature Conservation Importance	0	0	0
Sites of Local Nature Conservation Importance SPA	0	0	0
RSPB Reserve	0	Ö	0
UWT Nature Reserve	0	Ö	Ö
Built Heritage sites (Nr)	1	2	2
National Trust	0	0	0
Listed Buildings	1	1	1
Sites and Monuments Records	0	1	1
Buildings of Special Architectural or Historical Interest	0	0	0
Areas of Significant Archaeological Interest	0	0	0
Historic Gardens	0	0	0

#### **Mullaghmore Burn**

Figures 5.3.4.4 and 5.3.4.5 illustrate the predicted extents of the potential flooding from the Mullaghmore Burn and details of the impact of the flooding on property and key infrastructure is summarised in Table 5.3.4.2. The fluvial modelling predicts that the culverts at Circular Road and Meadowvale Park overflow at the 50% AEP (1 in 2 year) event – a frequent flood event. Areas upstream and downstream of Circular Road and Meadowvale Park would be flooded with about 21 houses affected at the 1% AEP (1 in 100 year) event. The depths of flooding would be greater than 1m for this event in places. The flooding would appear to be caused by inadequate channel/inlet/culvert capacity. However, there are no recorded flooding complaints. At the 2% AEP (1 in 50 year) event water overflows from a manhole near Castleview Crescent with a depth of up to 1m at the 1% AEP (1 in 100 year) event and a number of houses affected (approximately 5). This would indicate inadequate culvert capacity. At Old Mountfield Road the channel overflows upstream of the culvert at the 2% AEP (1 in 50 year) event. However, no houses are affected. At Oakland Avenue the channel overflows just upstream of a culverted section at the 50% AEP (I in 2 year) event. At the 1% AEP (1 in 100 year) event flooding would spread to the Knocknamoe Road area with depths of up to 1m and a number of houses (13) affected. Flooding at the Knocknamoe Road would be compounded due to the Killyclogher Burn also overflowing at the 1% AEP (1 in 100 year) event.

#### Killyclogher Burn Branch B

Figure 5.3.4.5 illustrates the predicted extents of the potential flooding from the Killyclogher Burn Branch B and details of the impact of the flooding on property and key infrastructure is summarised in Table 5.3.4.2. The fluvial modelling predicts that upstream of Old Montfield Road the watercourse would overflow at the 2% AEP (1 in 50 year) event. At the 1% AEP (1 in 100 year) event the depth of flooding would be up to 1m and about 3 houses would be affected. Upstream of Knocknamoe Road the watercourse would overflow at the 20% AEP (1 in 5 year) event and 3 properties would be affected with the depth of flooding less than 300mm at the 1% AEP (1 in 100 year) event. A section of 450mm diameter concrete culvert is Grade 5 downstream of Knocknamoe Road.

#### Killyclogher Burn Branch C

Figures 5.3.4.5 illustrate the predicted extents of the potential flooding from the Killyclogher Burn Branch C in addition to details of the impact of the flooding on property and key infrastructure is summarised in Table 5.3.4.2. The fluvial modelling predicts that a manhole near Burn View overflows at the 2% AEP event with 1 property affected – there has been a flood report from this property. At the 1% AEP event the depth of flooding would be up to 1m.

#### Killyclogher Burn

Figures 5.3.4.5 and 5.3.4.6 illustrate the predicted extents of the potential flooding from the Killyclogher Burn and details of the impact of the flooding on property and key infrastructure is summarised in Table

5.3.4.2. The fluvial modelling predicts that upstream of Killyclogher Bridge (Old Mountfield Road) the channel would start to overflow at the 50% AEP (1 in 2 year) event. At the 1.33% AEP (1 in 75 year) event at least 2 houses would be affected and depths would be greater than 1m in places at the 1% AEP (1 in 100 year) event. The location of the flooding would suggest that the flow capacity at Killyclogher Bridge is inadequate. Upstream of the Knocknamoe Road there is inadequate channel capacity and one building starts to be affected at the 1.33% AEP (1 in 75 year) event. The depth of flooding would be less than 300mm at the 1% AEP (1 in 100 year) event. At the 20% AEP (1 in 5 year) event the channel overflows just upstream of two culverts at Retreat Avenue and at the 10% AEP (1 in 10 year) event water levels further upstream are affected beyond the entrance to the culvert at Killyclogher Road. Also, at the 2% AEP (1 in 50 year) event overland flow from the Mullaghmore Burn complicates the situation. Water levels in the Camowen River further complicate the situation in this reach of the Killyclogher Drain. Upstream of the Killyclogher Road about 6 houses would be affected along Knocknamoe Road by flooding and depths would be less than 1m near buildings at the 1% AEP (1 in 100 year) event.

#### Fluvial Damages for Mullaghmore Burn, Killclogher Burn Branches B & C and Killclogher Burn

In order to calculate the potential fluvial damages the Killyclogher Burn and its tributaries, including the Mullaghmore Burn, were considered together. From Table 5.3.4.2, flooding from the 1% AEP event is estimated to affect 55 residential and 3 non-residential properties with a damage cost of around £1,088,647.

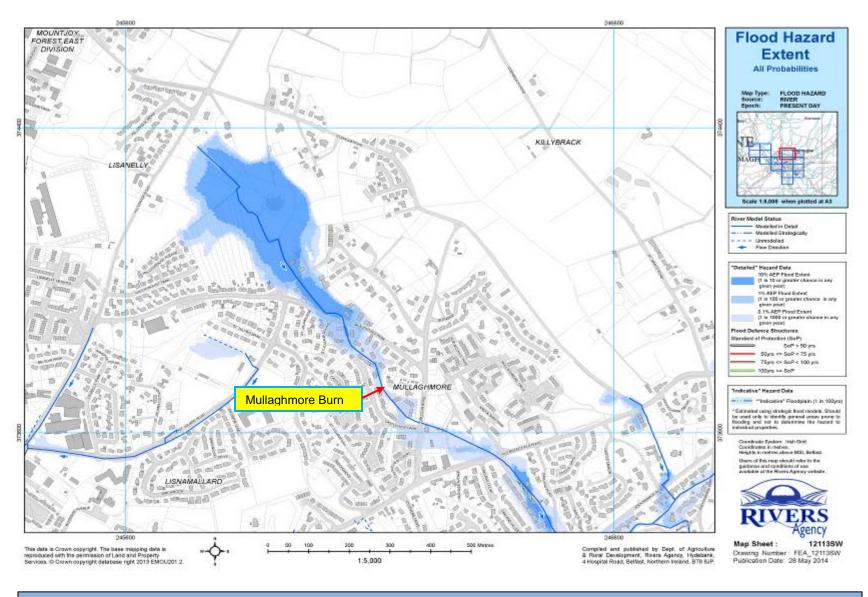


Figure 5.3.4.4 - Flood Hazard Extent Map for Mullaghmore Burn, Omagh

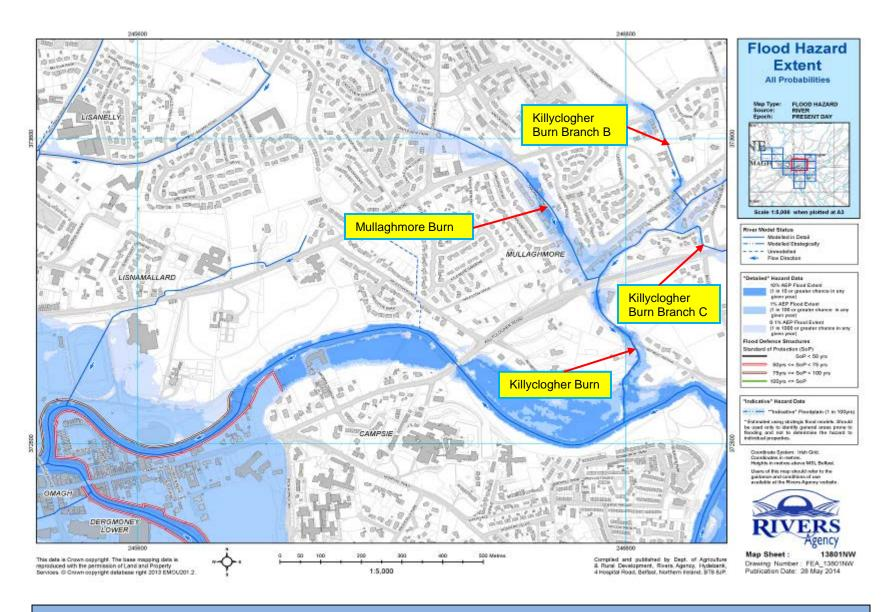


Figure 5.3.4.5 - Flood Hazard Extent Map for Mullaghmore Burn & Killyclogher Burn, Omagh

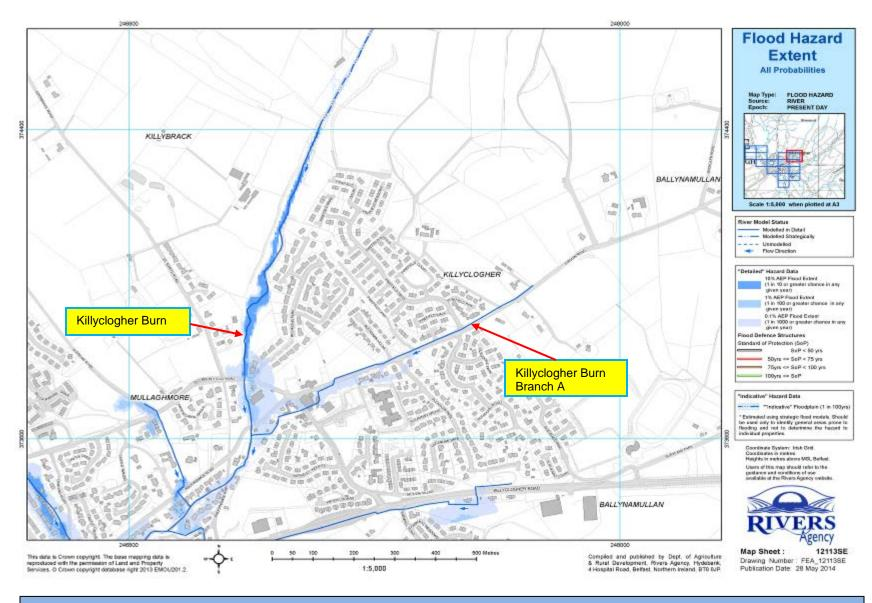


Figure 5.3.4.6 - Flood Hazard Extent Map for Killyclogher Burn, Omagh

Table 5.3.4.2 - Omagh SFRA - Killyclogher Burn + Br	anches B &	C and Mullag	hmore Burn
Potential Adverse Consequences – Fluvial Flooding			
	Flood Event % AEP		
	10% AEP	4% AEP	1% AEP
Residential (Nr)	10	21	55
Non Residential (Nr)	1	2	3
Economic Damage (£)	£108,035	£353,535	£1,088,647
Annual Average Damage (£)	·	£70,870	
Present Value (£)		£2,126,100	
IPPC sites (Nr)	0	0	0
		<u>-</u>	
Community Assets (Nr)	0	0	0
Care Homes	0	0	0
GP Surgery's	0	0	0
Fire stations	0	0	0
Hospitals	0	0	0
Police Stations	0	0	0
Schools	0	0	0
Key Infrastructure (Nr)	3	3	3
NIW Wastewater Treatment Works	0	0	0
NIW Sewage Pumping Stations	2	2	2
NIW Water Treatment Work	0	0	0
NIW Treated Water Pumping Stations	0	0	0
NIE Substation 6to11kV	1	1	1
NIE Substation 33kV	0	0	0
NIE Substation 275kV	0	0	0
NIE Substation 110kV	0	0	0
Road Service - Trunk Road	0	0	0
Environmental Designated sites (Nr)	0	0	0
AONB	0	0	0
ASSI	0	0	0
Environmentally Sensitive Areas	0	0	0
Maritime Nature Reserve	0	0	0
Nature Reserve	0	0	0
RAMSAR	0	0	0
SAC	0	0	0
Sites of Local Nature Conservation Importance	0	0	0
SPA	0	0	0
RSPB Reserve	0	0	0
UWT Nature Reserve	0	0	0
Built Heritage sites (Nr)	0	0	0
National Trust	0	0	0
Listed Buildings	0	0	0
Sites and Monuments Records	0	0	0
Buildings of Special Architectural or Historical Interest	0	0	0
Areas of Significant Archaeological Interest	0	0	0
Historic Gardens	0	0	0

#### **Dromore Road Road Stream and Dromore Road Drain Extension**

Figure 5.3.4.2 illustrates the predicted extents of the potential flooding from the Dromore Road Stream and Dromore Road Drain Diversion. Details of the impact of the flooding on property and key infrastructure is summarised in Table 5.3.4.3. The fluvial modelling predicts flooding in the vicinity of a grille at Tamlaght Road at the 1.33% AEP (1 in 75 year) event. There may be an inlet/culvert capacity problem. There has been historical flooding at this location. The surface water modelling also predicts flooding at this location - so it is a low lying area. From Table 5.3.4.3, flooding from the 1% AEP event is estimated to affect 5 residential and 1 non-residential properties with a damage cost of around £4,417.

Potential Adverse Consequences	- Fluvial F	Flooding		
	Flo	ood Event %	AEP	
	10% AEP	4% AEP	1% AEP	
Residential (Nr)	0	0	5	
Non Residential (Nr)	0	0	1	
Economic Damage (£)	0	0	£4,417	
Annual Average Damage (£)		£1,679	<u>'</u>	
Present Value (£)		£50,370		
IPPC sites (Nr)	0	0	0	
Community Assets (Nr)	0	0	0	
Care Homes	0	0	0	
GP Surgery's	0	0	0	
Fire stations	0	0	0	
Hospitals	0	0	0	
Police Stations	0	0	0	
Schools	0	0	0	
Key Infrastructure (Nr)	0	0	0	
NIW Wastewater Treatment Works	0	0	0	
NIW Sewage Pumping Stations	0	0	0	
NIW Water Treatment Work	0	0	0	
NIW Treated Water Pumping Stations	0	0	0	
NIE Substation 6to11kV	0	0	0	
NIE Substation 33kV	0	0	0	
NIE Substation 275kV	0	0	0	
NIE Substation 110kV	0	0	0	
Road Service - Trunk Road	0	0	0	
Environmental Designated sites (Nr)	0	0	0	
AONB	0	0	0	
ASSI	0	0	0	
Environmentally Sensitive Areas  Maritime Nature Reserve	0	0	0	
Nature Reserve	0	0	0	
RAMSAR	0	0	0	
SAC	0	0	0	
Sites of Local Nature Conservation Importance	0	0	0	
SPA	0	0	0	
RSPB Reserve	0	0	0	
UWT Nature Reserve	0	0	Ö	
Built Heritage sites (Nr)	0	0	0	
National Trust	0	0	0	
Listed Buildings	0	0	0	
Sites and Monuments Records	0	0	0	
uildings of Special Architectural or Historical Interest	0	0	0	
Areas of Significant Archaeological Interest	0	0	0	
Historic Gardens	0	0	0	

#### **Beltany Road**

Figure 5.3.4.7 illustrates the predicted extents of the potential flooding from the Fairy Water/River Strule and details of the impact of the flooding on property and key infrastructure is summarised in Table 5.3.4.4. The fluvial modelling predicts that flooding affects houses on the Beltany Road from the 20% AEP (1 in 5 year) event. In the1% AEP (1 in 100 year) event the depths of flooding would be up to 1m. From Table 5.3.4.4, flooding from the 1% AEP event is estimated to affect 8 residential and 3 non-residential properties with a damage cost of around £395,291.



Figure 5.3.4.7 - Flood Hazard Extent Map for Beltany Road - Fairy Water and River Strule, Omagh

Table 5.3.4.4 - Omagh SFRA – Beltany Road			
Potential Adverse Consequences – Fluvial Flooding			
	Flood Event % AEP		
	10% AEP	4% AEP	1% AEP
Residential (Nr)	2	6	8
Non Residential (Nr)	1	2	3
Economic Damage (£)	£18,695	£42,311	£395,291
Annual Average Damage (£)		£16,634	,,,,,,,,,,,,,,,,,,,,,,,,,,,,,,,,,,,,,,,
Present Value (£)		£499,020	
IDDO sites (NA)			•
IPPC sites (Nr)	0	0	0
Community Assets (Na)		0	0
Community Assets (Nr)	0	0	0
Care Homes	0	0	0
GP Surgery's	0	0	0
Fire stations	0	0	0
Hospitals	0	0	0
Police Stations	0	0	0
Schools	0	0	0
Key Infrastructure (Nr)	0	0	0
NIW Wastewater Treatment Works	0	0	0
NIW Sewage Pumping Stations	0	0	0
NIW Water Treatment Work	0	0	0
NIW Treated Water Pumping Stations	0	0	0
NIE Substation 6to11kV	0	0	0
NIE Substation 33kV	0	0	0
NIE Substation 275kV	0	0	0
NIE Substation 110kV	0	0	0
Road Service - Trunk Road	0	0	0
Environmental Designated sites (Nr)	0	0	0
AONB	0	0	0
ASSI	0	0	0
Environmentally Sensitive Areas  Maritime Nature Reserve	0	0	0
		0 0	_
Nature Reserve RAMSAR	0	0	0 0
SAC	0	0	0
Sites of Local Nature Conservation Importance	0	0	0
SPA	0	0	0
RSPB Reserve	0	0	0
UWT Nature Reserve	0	0	0
Built Heritage sites (Nr)	0	0	0
National Trust	0	0	0
Listed Buildings	Ŏ	0	Ö
Sites and Monuments Records	Ŏ	0	0
Buildings of Special Architectural or Historical Interest	0	0	0
Areas of Significant Archaeological Interest	0	0	0
Historic Gardens	0	0	0
etee Garagne		-	

#### **5.3.5 Proposed Fluvial Flood Mitigation Measures**

#### **Prevention**

As well as managing the existing flood risk to people and properties in Omagh it is important that the flood risk is not increased by new development in areas of known flood risk. Northern Ireland's planning policies adopt a precautionary approach to development that aim to prevent future development that may be at risk of flooding or that may increase the risk of flooding elsewhere.

Reference should be made to Section 4.4 under the headings Planning NI and Local Government regarding the reform and restructuring of the planning system in Northern Ireland. Rivers Agency's Planning Advisory Unit provides advice to Planning NI and Local Councils in relation to the prevention of flooding. In particular Local Councils are advised on Development Plans and at the Planning Application stage. Flood mapping information is used to inform the local Development Plans to ensure, where possible, that new zonings are located outside the identified flood risk areas. In the determination of planning applications any proposed development within a flood risk area will either be advised against or will be further considered if it meets one of the "Exception" rules and is accompanied by a suitable Flood Risk/Drainage Assessment. Applications that relate to "Greenfield" built development in fluvial floodplains are unlikely to be accepted, whereas applications for recreation purposes and amenity open space will usually be accepted.

#### **Development Plans**

In the preparation of new Development Plans for Omagh, Rivers Agency advise against bringing forward sites or the zoning of any land, particularly for built development, that has been identified from the flood maps as being within the 1 in 100 year fluvial floodplain/reservoir inundation area or is susceptible elsewhere to surface water flooding. Rivers Agency shall also review the existing Development Plan for Omagh with a view to addressing flood risk issues which have only recently been identified as a result of the new flood maps.

The main (undeveloped) flooded areas, amongst others, within the Omagh Significant Flood Risk Area are:-

• In the flood plains of the Strule, Camowen and Drumragh Rivers – for example, Conywarren, Lisanelly, Lisnamallard and Campsie areas.

#### **Planning Applications**

#### Fluvial Area at Risk

Rivers Agency shall advise against the development of all sites that are located within the 1 in 100 year fluvial floodplain, irrespective of whether they are located within a current development plan or as a single site application outside the plan area. For those sites within the 1 in 100 year fluvial floodplain where the

principle of development has been accepted by the Local Council as meeting the <u>"Exception Test"</u>, Rivers Agency will further consider the application through the appraisal of an accompanying Flood Risk Assessment that will need to demonstrate suitable flood mitigation measures.

The main existing developed areas, amongst others, at flood risk within Omagh where re-development may be likely to take place are:-

Areas in and around the Town Centre – for example, High Street, Market Street, Drumragh Ave, Campsie Road, Mountjoy Road, Sedan Ave, Dublin Road, Irishtown Road and Bridge Street near the confluence of the Drumragh River and Camowen River with the Strule River.

#### Areas at Risk of Surface Water Flooding

For those sites outside the 1 in 100 year fluvial floodplain that are located in an area where there is evidence of a history of surface water flooding (identified by flood hardship payments), Rivers Agency will further consider the application through the appraisal of the accompanying Drainage Assessment that will need to demonstrate suitable flood mitigation measures. Where there is potential for surface water flooding as indicated in the 'purple' predicted areas on the Surface Water Maps, Rivers Agency will advise that the applicant should assess the flood risk and drainage impact to the site and construct in an appropriate manner.

The main areas identified in Omagh as being at surface water flood risk are:-

- Tamlaght Road/Dromore Road
- Dergmoney Lower
- Behind the flood defences

#### Areas at Risk of Flood Inundation from Reservoirs

For all development proposals that are located within the potential flood inundation area of a controlled reservoir Rivers Agency will further consider the application through the appraisal of the accompanying Flood Risk Assessment that will need to demonstrate suitable flood mitigation measures. If it is a new development proposal Rivers Agency will also need the applicant to demonstrate that the condition, management and maintenance regime of the reservoir is appropriate to provide sufficient assurance regarding reservoir safety.

The controlled reservoir identified in the Omagh area is Glencordial.

#### **Protection**

Structural measures are still one of the main options in providing flood protection to people and property impacted by the effects of extensive flooding. It is, therefore, important that we continue to target investment by providing flood defence, culvert alleviation schemes, and infrastructure upgrade works to those communities at greatest need.

The alleviation of surface water flooding, in particular, will require input from a number of bodies. The Flood Investment and Planning Group, FIPG, provides a coordinated approach across Government in relation to the investigation of flooding, agreeing responsibilities and identifying collaborative solutions. The group is represented by Rivers Agency, NI Water and Transport NI, amongst others, with flood risk management responsibilities.

There are a number of stages to follow when procuring a flood alleviation scheme. The potential scheme needs to be first subjected to a feasibility study that will also include an economic appraisal. From the detailed Hazard and Risk Maps a "Flood Risk Metric Tool" (FRISM) is used in urbanised flooded areas to get an estimate of the likely property damages as a result of a range of flood events. The estimated cost of a scheme is then compared to the total "damage avoidance benefits" that the scheme will provide to the property over the scheme's design life. If the benefit/cost ratio is greater than 1 (Net Present Value, NPV, figure is positive) the potential scheme will be referred to Rivers Agency's Capital Procurement Unit for a feasibility study to be undertaken.

If the flooding issue identified is not solely Rivers Agency's responsibility, or is the responsibility of NI Water or Transport NI such as a local drainage or road infrastructure issue, it will be referred either to FIPG or directly to the responsible body, for their further consideration.

If a benefit cost analysis identifies a viable scheme, a scheme will be placed on a prioritisation list for works with other competing schemes. The position on the list will depend on a set marking criteria, such as the benefit/ cost ratio and the overall scheme costs. Depending on the availability of resources it may take anything from between 2-5 years for the scheme to progress from the start of the feasibility study to construction works commencing on the ground.

Within the Omagh area the following potential schemes have been identified and will be referred to the appropriate bodies for further investigation or detailed feasibility study.

#### **Potential Schemes in Omagh SFRA**

#### **Flood Defences**

Rivers Agency designs new flood defences for a Standard of Protection (SoP) of 1 in 100 year. Defences with a SoP of 1 in 75 and 1 in 50 would be the first to be over topped in high flow conditions. The effects of bridges, in general, and the weir in the Strule downstream of Bell's Bridge would need to be investigated with a view to improving the flow characteristics of the rivers thus removing the threat of flood walls being over topped too soon (i.e. before those with a SoP of 1 in 100 year). Also, drainage behind the flood walls would need to be taken into consideration.

An inter agency study of Omagh Town has been suggested by Rivers Agency, NI Water and Transport NI. In this study each of the organisations would assesses their own infrastructure in Omagh Town. The study should consider different options, such as removing bridges, raising bridge decks, removing central piers of bridges, and also consider the removal of the weir on the River Strule. This proposed study should be referred to the Flood Investment and Planning Group in view of its cross cutting nature. In the interim the Department commissioned a Consultant in 2015 to undertake a feasibility study at Omagh to investigate the potential to deliver a flood mitigation strategy to provide improved flood protection and to allow sustainable development within the town. This flood mitigation strategy considers flood risk primarily from the main rivers, and does not consider options to specifically address flood risk from urban tributaries within the town.

River Agency's flood defences in Omagh have been structurally assessed and given Condition Grades. All of the flood defences in the urban areas have Condition Grades of 2 or 3 (Good or Fair respectively), except that for Hunter Crescent which is Condition Grade 5 (Very Poor). Thus this section of flood defence will be prioritised for the Works Study Programme.

NI Water has indicated that they have solved the flooding problem that occurred in Rodgers Villas in Omagh by carrying out works to its infrastructure. Transport NI is to assess and the potential upgrading of Abbey Bridge, Bells Bridge and Campsie Bridge in Omagh.

Given the fluvial damages calculated it is proposed that the following rivers are considered for Flood Alleviation Schemes and prioritised for the Works Study Programme:-

- Camowen;
- Drumragh;
- Fairy Water (Beltany Road); and
- Strule

#### Watercourses

Rivers Agency has carried out recent works on the Hunters Crescent to alleviate flooding. Rivers Agency also carried out works in 2014-2015 to Johnston Park Stream to address flooding in Scarffes Entry and the Kelvin Avenue link road between two car parks.

Given the fluvial damages calculated it is proposed that the following watercourses are considered for Flood Alleviation Schemes and prioritised for the Works Study Programme:-

- Killyclogher Burn;
- Killyclogher Burn Branch B;
- Killyclogher Burn Branch C; and
- Mullaghmore Burn.

As the fluvial damages for the following watercourse are not considered high enough it will not be progressed to the Works Study Programme:-

Dromore Road Stream and Dromore Road Drain Diversion

However, they will continue to be subject to routine maintenance by Rivers Agency.

Rivers Agency culvert network in Omagh town is in very good condition. 46% of the network is Structural Grade 1, 20% Structural Grade 2, 8% Structural Grade 3, 8.6% Structural Grade 4, 5% Structural Grade 5, and 12% has not yet been surveyed.

#### **Preparedness**

In Omagh it is not possible to prevent or protect against all flooding. Indeed, even where flood defences exist it is possible in an extreme event that these could be over topped and flooding could still occur.

Having recognised this fact, considerable effort in recent years has been made by emergency planners in Government Departments, Councils and the Emergency Services working together and sharing information to ensure a coordinated response.

However, despite these improvements during significant flood events the emergency response of Government Departments and the Emergency Services can become over stretched. This means that not all calls for assistance during a flood event may be responded to in a timely manner. With this in mind it is important that households and communities, subject to a known flood risk, are prepared. The detail of preparedness actions, including flood warning and informing activities planned from a regional perspective, are provided in Appendix E.

This is not Government withdrawing from any undertaking to respond in emergencies but an additional layer of support to ensure Government Departments and the public work together to reduce the overall impacts of flooding.

From the flood risk assessment there are 4 areas of Omagh which are subject to flood risk and may have flooded before. Therefore, they may benefit from the flood warning and informing proposals outlined in Appendix D.

A pilot project of community engagement to deliver flood warning and informing, held in 2014, identified basic assessment formulae to assess and score areas that could potentially be a focus for flood warning and informing actions. Based on this scoring the following area could be considered suitable for being included in a programme of community engagement to deliver flood warning and informing initiatives:-

Omagh Town centre.

Key activities that could be undertaken are:-

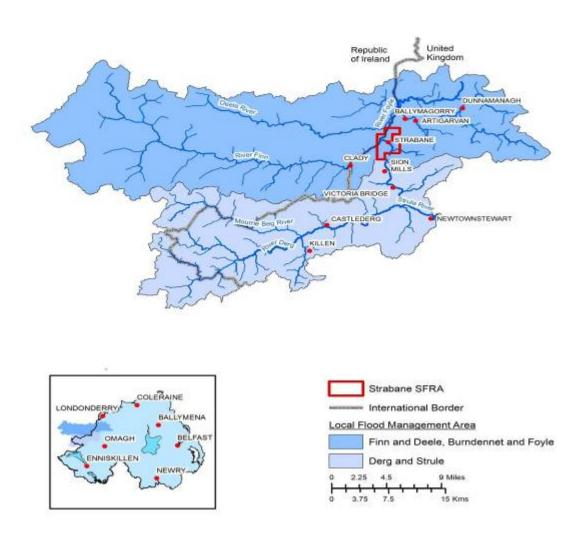
- Explaining the potential and limitations of Community Resilience;
- Briefing communities on information available, particularly from the Met Office;
- The facilitation of self-help initiatives, including remote sandbag storage; and
- Reviewing and validating all elements of the Community Engagement Plan to help the community communicate effectively in an emergency and work together.

A table in Appendix I shows how this community ranks in the overall context of the 20 FRAs in this Plan. It should be noted that this is an indicative assessment which may change subject to further information on flood risk becoming available.

The rollout of this work is dependent on funding being available.

## 5.4 Strabane Significant Flood Risk Area – Finn, Deele, Burndennet and Foyle LMA

The core boundary of the Strabane SFRA, which has been determined through the PFRA, is located within the Finn, Deele, Burndennet and Foyle Local Management Areas (LMAs) and illustrated in Figure 5.4.1 below.



102

Figure 5.4.1 – Strabane SFRA and LMAs

#### **5.4.1 Flooding History**



Photograph 5.4.1 – Mourne River Downstream of Bridge Street, Strabane

After the flooding of 27 October 1987 flood walls were constructed to protect the main built up areas of Strabane. These walls have withstood all the flood flows to date. In recent years Rivers Agency has dealt with isolated drainage problems many of which related to surface water. In order to address specific drainage issues Rivers Agency has carried out major culvert replacement works on Nancy Burn in the 1990s.

#### 5.4.2 PFRA – Identification of Potentially Significant Flood Sources

According to the Preliminary Flood Risk Assessment (Dec 2011) the town of Strabane, in terms of the potential adverse consequences of flooding, is ranked 19th of the twenty SFRA within Northern Ireland (see Figure 4.1). On the basis of this initial assessment, which was undertaken using the strategic flood maps, the predominant flood risk to the town was considered to arise from fluvial flooding.

It should be noted that the PFRA flagged up the potential for significant fluvial flooding at Strabane because this national assessment is based on strategic 'undefended' flood models which ignore the presence of existing flood defence systems such as the River Mourne Flood Walls. Therefore, the assessment is in effect based on the worst case scenario, as it assumes there is no benefit from the defences. This precautionary approach has been taken because at the time of the assessment there was a degree of uncertainty about the level of protection that each of the existing flood defence systems provides. By adopting this approach, the urban areas that are located behind existing flood defence structures were determined to be SFRA by default and as a consequence detailed Flood Hazard/Risk Maps had to be prepared in compliance with the requirements of the EU Directive. This provided the opportunity to undertake the detailed structural assessments and flood modelling necessary to remove the uncertainty and establish the actual level of protection offered by these defences. The detailed flood maps will, therefore, give a more accurate prediction of the flooded areas that may have been over estimated/under estimated or missed by the strategic flood maps.

#### 5.4.3 Catchment Description

Strabane is at the confluence of the River Mourne and the River Finn. Downstream from the confluence is the River Foyle. The Burndennet River flows west and joins the River Foyle some distance downstream of the Strabane SFRA. Both the Finn River and Deele River flow east from Donegal. The Deele River joins the River Foyle downstream of the Strabane SFRA. The catchments are mainly rural with Omagh and Strabane being the only significant urban areas.

To facilitate a more robust assessment of the level of flood risk to Strabane from rivers, Rivers Agency developed detailed predictive flood models. Details of the models and their output are described in the following sections.

#### 5.4.4 Fluvial Flood Risk Assessment

#### **Flood Model**

The model used to assess the fluvial risk to Strabane settlement is an Infoworks ICM 2D model, developed by a Rivers Agency Consultant. There has been cooperation between the Office of Public Works in the Republic of Ireland and Rivers Agency regarding the modelling in the Lifford/Strabane area.

#### **Fluvial Flooding Mechanisms**

#### **Undesignated Watercourse - Urney Road/Glenfinn Park Area**

Figure 5.4.4.1 illustrates the predicted extents of the potential flooding in the Urney Road/ Glenfinn Park area and details of the impact of the flooding on property and key infrastructure is summarised in Table 5.4.4.1. An undesignated watercourse, which was not modelled, would overflow as a result of the water level in the

River Finn. Roads would be affected at the 10% AEP (1 in 10 year) event and houses would be affected by flooding at the 2% AEP (1 in 50 year) event. At the 1% AEP (1 in 100 year) event depths of flooding would be up to 1m. There has been historical flooding in this area. From Table 5.4.4.1, flooding from the 1% AEP (1 in 100 year) event is estimated to affect 20 residential properties with a damage cost of around £43,810.

#### **Urney Road Drain and Urney Road Drain Extension**

Figure 5.4.4.1 illustrates the predicted extents of the potential flooding from the Urney Road Drain and Urney Road Drain Extension and details of the impact of the flooding on property and key infrastructure is summarised in Table 5.4.4.2. The fluvial modelling predicts that flooding would take place upstream of the culvert at Urney Road and the culvert near Finn Park. The flooding would be directly related to the water level in the River Finn. At the 10% AEP (1 in 10 year) event depths would be generally less than 300mm near houses. However, at the 1% AEP (1 in 100 year) event the depth of flooding would be up to 1m and in certain places in excess of 1m. There has been historical flooding in this area. From Table 5.4.4.2, flooding from the 1% AEP (1 in 100 year) event is estimated to affect 13 residential properties with a damage cost of around £125,383.

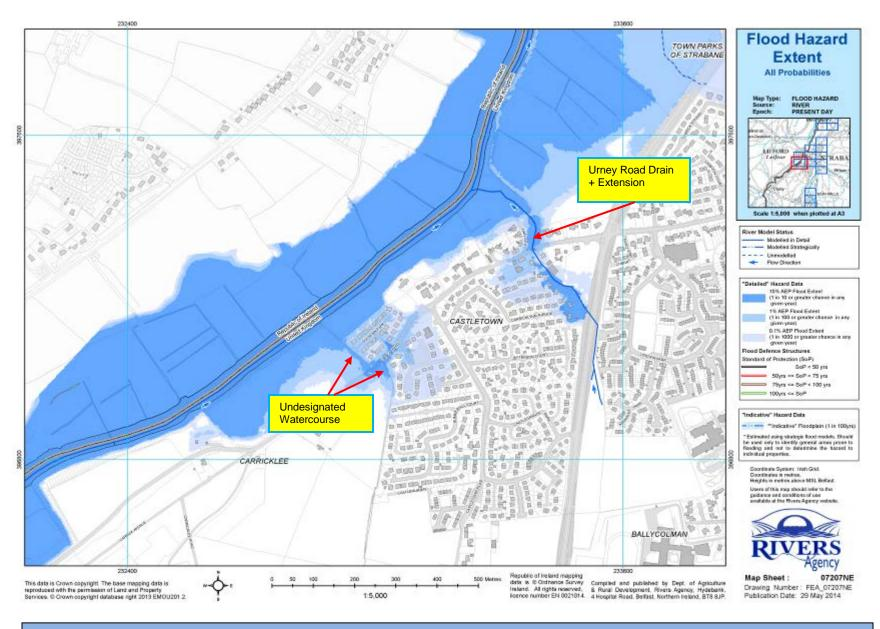


Figure 5.4.4.1 - Flood Hazard Extent Map for Urney Road Area, Strabane

Table 5.4.4.1 - Strabane SFRA			
Potential Adverse Consequences – Undesignated, Urney Road			
	Flood Event % AEP		
	10% AEP	4% AEP	1% AEP
Residential (Nr)	0	0	20
Non Residential (Nr)	0	0	0
Economic Damage (£)	0	0	£43,810
Annual Average Damage (£)		£9,956	
Present Value (£)	£298,680		
IPPC sites (Nr)	0	0	0
Community Acces (No.)			0
Community Assets (Nr)	0	0	0
Care Homes	0	0	0
GP Surgery's Fire stations	0	0	0
	0	0	0
Hospitals Police Stations	0	0	0
Schools	0	0	0
Key Infrastructure (Nr)	1	1	1
NIW Wastewater Treatment Works	0	0	0
NIW Sewage Pumping Stations	1 1	1	1
NIW Water Treatment Work	0	Ö	0
NIW Treated Water Pumping Stations	0	Ŏ	0
NIE Substation 6to11kV	0	o o	Ö
NIE Substation 33kV	o	o o	0
NIE Substation 275kV	o o	Ö	Ö
NIE Substation 110kV	0	0	0
Road Service - Trunk Road	0	0	0
Environmental Designated sites (Nr)	0	0	0
AONB	0	0	0
ASSI	O	0	0
Environmentally Sensitive Areas	0	0	0
Maritime Nature Reserve	0	0	0
Nature Reserve	0	0	0
RAMSAR	0	0	0
SAC	0	0	0
Sites of Local Nature Conservation Importance	0	0	0
SPA	0	0	0
RSPB Reserve	0	0	0
UWT Nature Reserve	0	0	0
Built Heritage sites (Nr)	0	0	0
National Trust	0	0	0
Listed Buildings	0	0	0
Sites and Monuments Records	0	0	0
Buildings of Special Architectural or Historical Interest	0	0	0
Areas of Significant Archaeological Interest	0	0	0
Historic Gardens	0	0	0

Table 5.4.4.2 - Strabane SFRA			
Potential Adverse Consequences – Urney Road Drain & Extension			
	Flood Event % AEP		
	10% AEP	4% AEP	1% AEP
Residential (Nr)	12	13	13
Non Residential (Nr)	0	0	0
Economic Damage (£)	£28,448	£37,829	£125,383
Annual Average Damage (£)	,	£16,547	2120,000
Present Value (£)		£496,410	
IPPC sites (Nr)	0	0	0
ii i o sites (Hi)			
Community Assets (Nr)	0	0	0
Care Homes	0	0	0
GP Surgery's	0	0	0
Fire stations	0	0	0
Hospitals	0	0	0
Police Stations	0	0	0
Schools	0	0	0
Key Infrastructure (Nr)	0	0	1
NIW Wastewater Treatment Works	0	0	0
NIW Sewage Pumping Stations	0	0	1
NIW Water Treatment Work	0	0	0
NIW Treated Water Pumping Stations	0	0	0
NIE Substation 6to11kV	0	0	0
NIE Substation 33kV	0	0	0
NIE Substation 275kV	0	0	0
NIE Substation 110kV	0	0	0
Road Service - Trunk Road	0	0	0
Environmental Designated sites (Nr)	0	0	0
AONB	0	0	0
ASSI	0	0	0
Environmentally Sensitive Areas	0	0	0
Maritime Nature Reserve	0	0	0
Nature Reserve	0	0	0
RAMSAR	0	0	0
SAC	0	0	0
Sites of Local Nature Conservation Importance	0	0	0
SPA	0	0	0
RSPB Reserve	0	0	0
UWT Nature Reserve	0	0	0
Built Heritage sites (Nr)	0	0	0
National Trust	0	0	0
Listed Buildings	0	0	0
Sites and Monuments Records	0	0	0
Buildings of Special Architectural or Historical Interest	0	0	0
Areas of Significant Archaeological Interest	0	0	0
Historic Gardens	0	0	0

Park Road Drain and Lifford Road

Figure 5.4.4.2 illustrates the predicted extents of the potential flooding from the River Foyle and details of the impact of the flooding on property and key infrastructure are summarised in Tables 5.4.4.3 and 5.4.4.4. The fluvial modelling predicts that flooding from the River Foyle would affect large areas. However, only a limited number of properties on the Lifford Road and one property on the Barnhill Road would be affected (from the Park Road Drain). The Lifford Road would also be affected. This flooding would take place at the 2% AEP (1 in 50 year) event and at the 1% AEP (1 in 100 year) event the depth of flooding would be up to 1m in places. There has been historical flooding in the area. For Lifford Road from Table 5.4.4.4 flooding from the 1% AEP (1 in 100 year) event is estimated to affect 1 residential and 4 non-residential properties with a damage cost of around £54,579 and for Park Road Drain from Table 5.4.4.3 flooding from the 1% AEP (1 in 100 year) event is estimated to affect 17 residential and 1 non-residential properties with a damage cost of around £326,212.

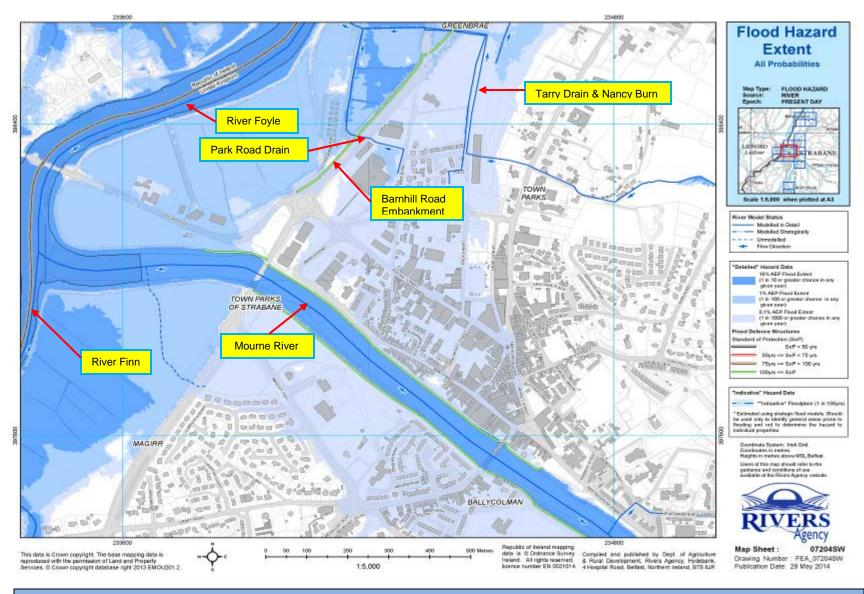


Figure 5.4.4.2 - Flood Hazard Extent Map Town Parks of Strabane

Table 5.4.4.3 - Strabane SFRA			
Potential Adverse Consequences – Park Road Drain			
	Flood Event % AEP		
	10% AEP	4% AEP	1% AEP
Residential (Nr)	0	0	17
Non Residential (Nr)	0	1	1
Economic Damage (£)	0	0	£326,212
Annual Average Damage (£)		£23,232	,
Present Value (£)		£696,960	
IPPC sites (Nr)	0	0	0
ii i O Sites (Ni)		U	U
Community Assets (Nr)	0	0	0
Care Homes	0	0	0
GP Surgery's	0	0	0
Fire stations	0	0	0
Hospitals	0	0	0
Police Stations	0	0	0
Schools	0	0	0
Key Infrastructure (Nr)	0	0	1
NIW Wastewater Treatment Works	0	0	0
NIW Sewage Pumping Stations	0	0	1
NIW Water Treatment Work	0	0	0
NIW Treated Water Pumping Stations	0	0	0
NIE Substation 6to11kV	0	0	0
NIE Substation 33kV	0	0	0
NIE Substation 275kV	0	0	0
NIE Substation 110kV	0	0	0
Road Service - Trunk Road	0	0	0
Environmental Designated sites (Nr)	0	0	0
AONB	0	0	0
ASSI	0	0	0
Environmentally Sensitive Areas	0	0	0
Maritime Nature Reserve	0	0	0
Nature Reserve	0	0	0
RAMSAR	0	0	0
SAC	0	0	0
Sites of Local Nature Conservation Importance	0	0	0
SPA	0	0	0
RSPB Reserve	0	0	0
UWT Nature Reserve	0	0	0
Built Heritage sites (Nr)	0	0	0
National Trust	0	0	0
Listed Buildings	0	0	0
Sites and Monuments Records	0	0	0
Buildings of Special Architectural or Historical Interest	0	0	0
Areas of Significant Archaeological Interest	0	0	0
Historic Gardens	0	0	0

Table 5.4.4.4 - Strabane SFRA			
Potential Adverse Consequences – Lifford Road			
	Flood Event % AEP		
	10% AEP	4% AEP	1% AEP
Residential (Nr)	0	0	1
Non Residential (Nr)	0	0	4
Economic Damage (£)	0	0	£54,579
Annual Average Damage (£)		£1,560	
Present Value (£)		£46,800	
IPPC sites (Nr)	0	0	0
IFFC Sites (NI)	U	U	U
Community Assets (Nr)	0	0	0
Care Homes	0	0	0
GP Surgery's	o o	0	o
Fire stations	o o	0	o
Hospitals	0	0	0
Police Stations	0	0	0
Schools	0	0	0
Key Infrastructure (Nr)	0	0	0
NIW Wastewater Treatment Works	0	0	0
NIW Sewage Pumping Stations	0	0	0
NIW Water Treatment Work	0	0	0
NIW Treated Water Pumping Stations	0	0	0
NIE Substation 6to11kV	0	0	0
NIE Substation 33kV	0	0	0
NIE Substation 275kV	0	0	0
NIE Substation 110kV	0	0	0
Road Service - Trunk Road	0	0	0
Environmental Designated sites (Nr)	0	0	0
AONB	0	0	0
ASSI	0	0	0
Environmentally Sensitive Areas	0	0	0
Maritime Nature Reserve	0	0	0
Nature Reserve	0	0	0
RAMSAR	0	0	0
SAC	0	0	0
Sites of Local Nature Conservation Importance	0	0	0
SPA	0	0	0
RSPB Reserve	0	0	0
UWT Nature Reserve	0	0	0
Built Heritage sites (Nr)	0	0	0
National Trust	0	0	0
Listed Buildings	0	0	0
Sites and Monuments Records	0	0	0
Buildings of Special Architectural or Historical Interest	0	0	0
Areas of Significant Archaeological Interest	0	0	0
Historic Gardens	0	0	0

#### **Roundhill Drain Extension**

Figure 5.4.4.3 illustrates the predicted extents of the potential flooding from the Roundhill Drain Extension and details of the impact of the flooding on property and key infrastructure is summarised in Table 5.4.4.5. The fluvial modelling predicts that water would overflow from 3 manholes near Tullacorr Gardens. The depth of flooding at the 1% AEP (1 in 100 year) event is less than 300mm. It is unlikely that any houses would flood given the falling contours of the land. In any case the storm water system would reduce the affect of the overflow from the manholes on the culvert. There are no flooding hot spots in the vicinity and no records to indicate that Rivers Agency has responded to localised flooding problems. From Table 5.4.4.5, flooding from the 1% AEP (1 in 100 year) event is estimated to affect 37 residential properties with a damage cost of around £37,415.

#### Main Flood Defences

The main flood defences for Strabane, namely the walls along the banks of the Mourne and the embankment alongside the Barnhill Road (see Figure 5.4.4.2), provide a Standard of Protection of 1 in 100 year, which is the normal Rivers Agency design standard. At the 1 in 100 year event certain low lying areas would be affected by flooding, in particular close to the Park Road Drain and Tarry Drain/Nancy Burn.

The flood embankment on the River Finn is predicted to overtop initially at the 1 in 5 year event and most of the area between this embankment, the embankment on the Mourne River, and the Great Northern Link would be flooded at the 1 in 50 year event. At the 1 in 50 year event significant flooding is predicted to affect the area between the River Foyle embankment and the embankment alongside the Barnhill Road. None of the embankments close to rivers provide adequate flood protection.

The main flood defences for Strabane have the Condition Grade of 3 (Fair). The flood embankments on the Mourne and Finn near their confluence have Condition Grades of 4 (Poor) and 3 (Fair) respectively. The flood embankment on the River Foyle, downstream of the Lifford Road Bridge, has a condition Grade of 3 (Fair). A short section of floodwall on right hand bank of the River Mourne downstream of the Bradley Way Bridge has a Condition Grade of 4 (Poor).

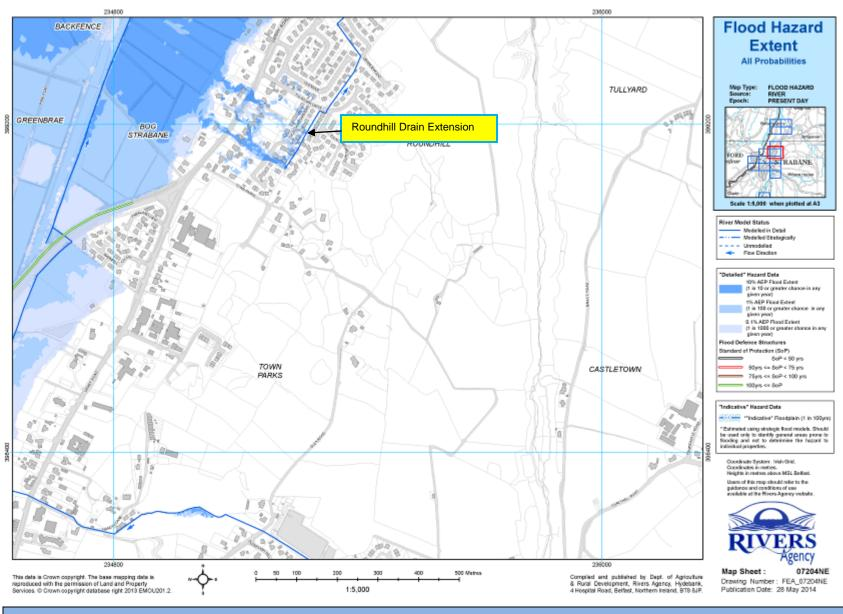


Figure 5.4.4.3 - Flood Hazard Extent Map for Roundhill Drain Extension, Strabane

Table 5.4.4.5 - Strabane	SFRA		
Potential Adverse Consequences – Roundhill Drain Extension			
	Flood Event % AEP		
	10% AEP	4% AEP	1% AEP
Residential (Nr)	25	30	37
Non Residential (Nr)	0	0	0
Economic Damage (£)	£15,547	£22,487	£37,415
Annual Average Damage (£)	210,011	£6,614	201,110
Present Value (£)		£198,420	
` '	1 -	·	_
IPPC sites (Nr)	0	0	0
Community Acces (No)		•	
Community Assets (Nr)	0	0	0
Care Homes	0	0	0
GP Surgery's	0	0	0
Fire stations	0	0	0
Hospitals	0	0	0
Police Stations	0	0	0
Schools	0	0	0
Key Infrastructure (Nr)	0	0	0
NIW Wastewater Treatment Works	0	0	0
NIW Sewage Pumping Stations	0	0	0
NIW Water Treatment Work	0	0	0
NIW Treated Water Pumping Stations	0	0	0
NIE Substation 6to11kV	0	0	0
NIE Substation 33kV	0	0	0
NIE Substation 275kV	0	0	0
NIE Substation 110kV	0	0	0
Road Service - Trunk Road	0	0	0
Environmental Designated sites (Nr)	0	0	0
AONB	0	0	0
ASSI	0	0	0
Environmentally Sensitive Areas	0	0	0
Maritime Nature Reserve	0	0	0
Nature Reserve	0	0	0
RAMSAR	0	0	0
SAC	0	0	0
Sites of Local Nature Conservation Importance	0	0	0
SPA	0	0	0
RSPB Reserve	0	0	0
UWT Nature Reserve	0	0	0
Built Heritage sites (Nr)	0	0	0
National Trust	0	0	0
Listed Buildings	0	0	0
Sites and Monuments Records	0	0	0
Buildings of Special Architectural or Historical Interest	0	0	0
Areas of Significant Archaeological Interest	0	0	0
Historic Gardens	0	0	0

# 5.4.5 Proposed Fluvial Flood Mitigation Measures

## **Prevention**

As well as managing the existing flood risk to people and properties in Strabane it is important that the flood risk is not increased by new development in areas of known flood risk. Northern Ireland's planning policies adopt a precautionary approach to development that aim to prevent future development that may be at risk of flooding or that may increase the risk of flooding elsewhere.

Reference should be made to Section 4.4 under the headings Planning NI and Local Government regarding the reform and restructuring of the planning system in Northern Ireland. Rivers Agency's Planning Advisory Unit provides advice to Planning NI and Local Councils in relation to the prevention of flooding. In particular Local Councils are advised on Development Plans and at the Planning Application stage. Flood mapping information is used to inform the local Development Plans to ensure, where possible, that new zonings are located outside the identified flood risk areas. In the determination of planning applications any proposed development within a flood risk area will either be advised against or will be further considered if it meets one of the "Exception" rules and is accompanied by a suitable Flood Risk/Drainage Assessment. Applications that relate to "Greenfield" built development in fluvial floodplains are unlikely to be accepted, whereas applications for recreation purposes and amenity open space will usually be accepted.

# **Development Plans**

In the preparation of new Development Plans for Strabane, Rivers Agency advises against bringing forward sites or the zoning of any land, particularly for built development, that has been identified from the flood maps as being within the 1 in 100 year fluvial floodplain or is susceptible elsewhere to surface water flooding. Rivers Agency shall also review the existing Development Plan for Strabane with a view to addressing flood risk issues which have only recently been identified as a result of the new flood maps.

The main (undeveloped) flooded areas, amongst others, within the Strabane Significant Flood Risk Area are:-

 Areas behind river flood embankments – for example, between the River Foyle and the Barnhill Road/Derry Road and between the River Finn/Mourne River and the Great Northern Link.

## **Planning Applications**

Fluvial Areas at Risk

Rivers Agency shall advise against the development of all sites that are located within the 1% AEP fluvial floodplain, irrespective of whether they are located within a current development plan or as a single site application outside the plan area. For those sites within the 1 in 100 year fluvial floodplain where the principle of development has been accepted by the Local Council as meeting the "Exception Test", Rivers

Agency will further consider the application through the appraisal of an accompanying Flood Risk Assessment that will need to demonstrate suitable flood mitigation measures.

The main existing developed areas, amongst others, at flood risk within Strabane where re-development may be likely to take place are:-

 Areas in and around the town centre – for example, Bradley Way, Bridge Street, Main Street, Branch Road, Railway Street, Barnhill Road and Dock Street.

## Areas at Risk of Surface Water Flooding

For those sites outside the 1 in 100 year fluvial floodplain that are located in an area where there is evidence of a history of surface water flooding (identified by flood hardship payments), Rivers Agency will further consider the application through the appraisal of the accompanying Drainage Assessment that will need to demonstrate suitable flood mitigation measures. Where there is potential for surface water flooding as indicated in the 'purple' predicted areas on the Surface Water Maps, Rivers Agency will advise that the applicant should assess the flood risk and drainage impact to the site and construct in an appropriate manner.

The main areas identified in Strabane as being at surface water flood risk are behind the flood defences.

#### Areas at Risk of Flood Inundation from Reservoirs

For all development proposals that are located within the potential flood inundation area of a controlled reservoir Rivers Agency will further consider the application through the appraisal of the accompanying Flood Risk Assessment that will need to demonstrate suitable flood mitigation measures. If it is a new development proposal River Agency will also need the applicant to demonstrate that the condition, management and maintenance regime of the reservoir is appropriate to provide sufficient assurance regarding reservoir safety.

There are no controlled reservoirs identified in the Strabane area.

# **Protection**

Structural measures are still one of the main options in providing flood protection to people and property impacted by the effects of extensive flooding. It is, therefore, important that we continue to target investment by providing flood defence, culvert alleviation schemes, and infrastructure upgrade works to those communities at greatest need.

The alleviation of surface water flooding, in particular, will require input from a number of bodies. The Flood Investment and Planning Group, FIPG, provides a coordinated approach across Government in relation to the investigation of flooding, agreeing responsibilities and identifying collaborative solutions. The group is represented by Rivers Agency, NI Water and Transport NI, amongst others, with flood risk management responsibilities.

There are a number of stages to follow when procuring a flood alleviation scheme. The potential scheme needs to be first subjected to a feasibility study that will also include an economic appraisal. From the detailed Hazard and Risk Maps a "Flood Risk Metric Tool" (FRISM) is used in urbanised flooded areas to get an estimate of the likely property damages as a result of a range of flood events. The estimated cost of a scheme is then compared to the total "damage avoidance benefits" that the scheme will provide to the property over the scheme's design life. If the benefit/cost ratio is greater than 1 (Net Present Value, NPV, figure is positive) the potential scheme will be referred to Rivers Agency's Capital Procurement Unit for a feasibility study to be undertaken.

If the flooding issue identified is not solely Rivers Agency's responsibility, or is the responsibility of NI Water or Transport NI such as a local drainage or road infrastructure issue, it will be referred either to FIPG or directly to the responsible body, for their further consideration.

If a benefit cost analysis identifies a viable scheme, a scheme will then be placed on a prioritisation list for works with other competing schemes. The position on the list will depend on a set marking criteria, such as the benefit/ cost ratio and the overall scheme costs. Depending on the availability of resources it may take anything from between 2-5 years for the scheme to progress from the start of the feasibility study to construction works commencing on the ground.

Within the Strabane area the following potential schemes have been identified and will be referred to the appropriate bodies for further investigation or detailed feasibility study.

## **Potential Schemes in Strabane SFRA**

Given the fluvial damages calculated it is proposed that the following watercourses are considered for Flood Alleviation Schemes and they are prioritised for the Works Study Programme:-

Urney Road/Glenfinn Park (undesignated watercourse);

- Urney Road Drain and Urney Road Drain Extension;
- Park Road Drain; and
- Roundhill Drain.

As the fluvial damages for the following area are not considered high enough it will not be progressed to the Works Study Programme:-

Lifford Road.

However, the rivers and flood banks will continue to be subject to routine maintenance by Rivers Agency.

# **Preparedness**

In Strabane it is not possible to prevent or protect against all flooding. Indeed, even where flood defences exist it is possible in an extreme event that these could be over topped and flooding could still occur.

Having recognised this fact considerable effort in recent years has been made by emergency planners in Government Departments, Councils, and the Emergency Services working together and sharing information to ensure a coordinated response.

However, despite these improvements during significant flood events the emergency response of Government Departments and the Emergency Services can become over stretched. This means that not all calls for assistance during a flood event may be responded to in a timely manner. With this in mind it is important that households and communities, subject to a known flood risk, are prepared. The detail of preparedness actions including flood warning and informing activities planned from a regional perspective are provided in Appendix E.

This is not Government withdrawing from any undertaking to respond in emergencies but an additional layer of support to ensure Government Departments and the public work together to reduce the overall impacts of flooding.

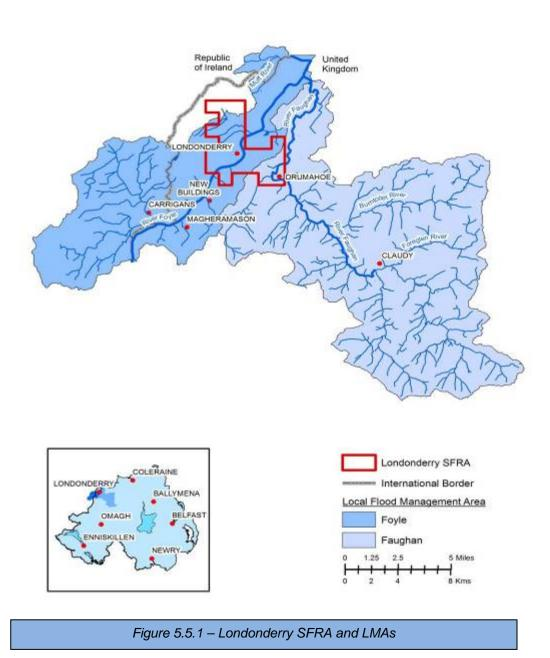
From the flood risk assessment there are 3 areas of Strabane which are subject to flood risk and may have flooded before. Therefore, they may benefit from the flood warning and informing proposals outlined in Appendix D.

A pilot project of community engagement to deliver flood warning and informing, held in 2014, identified basic assessment formulae to assess and score areas that could potentially be a focus for flood warning and informing actions. Based on this scoring these areas did not score high enough to be placed within the top 20 communities to be offered a programme of community engagement during the period of this Plan. However, if communities want to become more resilient, the Department is committed to providing assistance

were possible to develop the consistent approach to resilience. The NI Direct website <a href="www.nidirect.gov.uk/">www.nidirect.gov.uk/</a> will host further information and advice on what to do in advance of flooding, what to do during flooding and how to recover after flooding. The website will also contain templates for communities wishing to develop their own plan.

# 5.5 Londonderry Significant Flood Risk Area – River Foyle and River Faughan LMAs

The core boundary of the Londonderry SFRA, which has been determined through the PFRA, is located within River Foyle and River Faughan Local Management Areas (LMAs) and illustrated in Figure 5.5.1 below.



# 5.5.1 Flooding History

## 17 August 2004

The weather during August 2004 was unsettled with a number of heavy rainfall events affecting various parts of Northern Ireland. On the 17th a line of intense storms developed over Co. Tyrone during the day and became slow moving over the Derry City area during the late afternoon. It is estimated that 30mm of rain fell in the city centre area in less than an hour. The extreme rainfall overwhelmed drainage systems causing widespread flooding of the city centre. The floodwater inundated many commercial properties and homes, mainly in the Dunluce Road, Strand Road and Shantallow area. It also trapped a number of motorists who had to be rescued from their cars by the emergency services.

#### Recent Years

In recent years Rivers Agency has dealt mainly with isolated drainage problems many of which relate to surface water.

A number of major Schemes have been undertaken by Rivers Agency to address specific drainage and flood defence issues. They include culvert works at Shantallow, for the Springtown Tributary Extension and Coshquin Burn Extension, and flood defence works on the River Faughan at Drumahoe. There was also a major Scheme to divert some of the flow in the Skeoge River to the River Foyle. This Scheme enabled extensive development to take place on the west bank of the River Foyle.

# 5.5.2 PFRA – Identification of Potentially Significant Flood Sources

According to the Preliminary Flood Risk Assessment (Dec 2011) the City of Londonderry, in terms of the potential adverse consequences of flooding, is ranked 4th of the twenty SFRA within Northern Ireland (see Figure 4.1). On the basis of this initial assessment, which was undertaken using the strategic flood maps, the predominant flood risk to the City was considered to arise from fluvial flooding.

It should be noted that the PFRA flagged up the potential for significant fluvial flooding at Londonderry because this national assessment is based on strategic 'undefended' flood models which ignore the presence of existing flood defences. Therefore, the assessment is in effect based on the worst case scenario, as it assumes there is no benefit from the defences. This precautionary approach has been taken because at the time of the assessment there was a degree of uncertainty about the level of protection that each of the existing flood defence systems provides. By adopting this approach, the urban areas that are located behind existing flood defence structures were determined to be SFRA by default and as a consequence detailed Flood Hazard/Risk Maps had to be prepared in compliance with the requirements of the EU Directive. This provided the opportunity to undertake the detailed structural assessments and flood modelling necessary to remove the uncertainty and establish the actual level of protection offered by these

defences. The detailed flood maps will, therefore, give a more accurate prediction of the flooded areas that may have been over estimated/under estimated or missed by the strategic flood maps.

# 5.5.3 Catchment Description

The Foyle System is located in Northern Ireland and accounts for a significant portion of the country west of Lough Neagh. There are a large number of tributaries and some of the headwaters are located in the Republic of Ireland.

Only downstream of Strabane to its tidal outfall at Londonderry is the watercourse known as the River Foyle. Upstream of this point various tributaries combine to form the channel, some of which were represented by hydraulic models in a study. The main channel, from its headwaters near Fintona, has a variety of different names discussed below.

At its upstream extent, the main channel which eventually becomes the Foyle is known as the Quiggery River; this has its headwaters around the town of Fintona in County Tyrone, flowing for 16 km until it reaches the town of Omagh. Before reaching Omagh it is briefly known as the Drumragh River. At this point it is joined by the Camowen River (also modelled); this watercourse rises near Six Mile Cross. Downstream of the confluence the watercourse is known as the Strule River and flows for a further 20 km until it is joined by the Owenkillew River at Newtownstewart. Downstream of the town the watercourse is the River Mourne until its confluence with the Finn River at Strabane, after which it is the River Foyle. From Strabane the river is tidal. The catchment at Strabane is shown in Figure 5.1.1. Another tributary which was modelled as part of the study is the River Derg, which joins the River Mourne near Newtownstewart.

As stated previously, the Foyle study area includes three smaller watercourses which drain the coastal land to the east of Londonderry, all of which discharge to the tidal Lough Foyle. None of these are hydraulically linked with the Foyle catchment. The most easterly of these is the River Roe, flowing through the towns of Dungiven and Limavady. Muff River drains a much smaller catchment (29 km2), flowing through Eglinton. To the west is the River Faughan, a larger system draining 296 km2 of land around Claudy and Drumahoe. These catchments are also shown in Figure 5.5.3.1.

#### Foyle System

The Foyle is one of the fastest flowing rivers in Europe for its size, and is tidal for its entire length (where the Mourne River joins the Finn at Strabane). Londonderry was developed around the river as a trading port. The Foyle is navigable for much of its length.

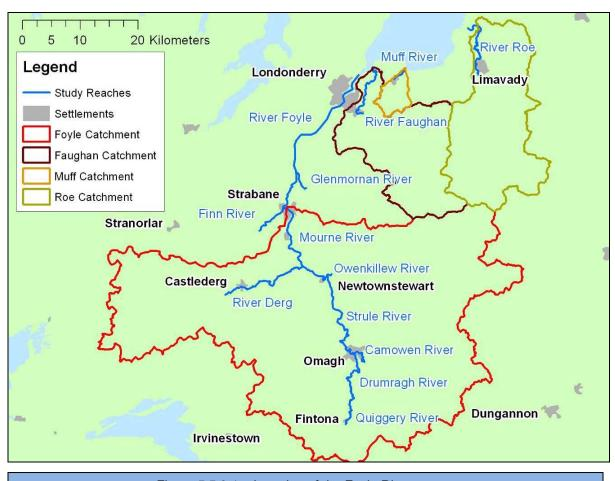


Figure 5.5.3.1 – Location of the Foyle River system

In addition to the main channel and tributaries, there are also a number of surface water bodies in the Foyle catchment. Most of these features are small, spread across the large catchment and are likely to have little impact on the attenuation of flood flows. The most significant surface water feature is Lough Derg, in the River Derg tributary catchment. This lake is located across the border in the Republic of Ireland.

Northern Ireland has a temperate climate with relatively mild winters and cool summers. Rainfall in the country is generally associated with Atlantic depressions or with convectional storms. The wetter areas of the country are generally the western counties, including Londonderry and Tyrone (which account for much of the Foyle System). Highest average annual rainfalls in the country of 1950 mm occur near Killeter Forest in Country Tyrone (in the River Derg catchment) and the Derg is the wettest catchment.

The majority of the Foyle catchment is underlain by Ordovician-Silurian shale tills with acidic brown soils. In the upper catchment around Omagh there are areas of gleys and sandstone tills. Headwaters of the tributaries contain a variety of soil types and geologies; the western catchments have areas of peat and the eastern catchments have areas of peaty gleys. None of the Foyle catchment is particularly permeable.

Land use in the catchment is predominantly rural. There are a number of large settlements upstream of Strabane including Omagh, Newtownstewart, Sion Mills and Castlederg, but these are small in comparison to the overall catchment area.

To facilitate a more robust assessment of the level of flood risk to Londonderry from rivers, Rivers Agency developed detailed predictive flood models for this source. Details of the models and their output are described in following sections.

## 5.5.4 Coastal Flood Risk Assessment

#### **Coastal Model**

Lough Foyle is a complex tidal estuary with a narrow entrance and many irregular features, including numerous drying shoals. There were numerous channels and fluvial inputs which were accounted for in the model as was the tidal prism of the River Foyle.

The tidal simulations for Lough Foyle were undertaken using the MIKE 21 HD model, which is the basic module in the MIKE 21 package and is a sub-model driven by the Irish Surge and Tidal Model that is used to determine extreme sea levels around the non-estuarine coastline of Ireland. The HD Module is a 2-dimensional, depth averaged hydrodynamic model which simulates the water level variations and flows in response to a variety of forcing functions in lakes, estuaries and coastal areas. The water levels and flows were resolved on a rectangular grid covering the area of interest when provided with the bathymetry, bed resistance coefficient, wind field, hydrographic boundary conditions, etc.

# **Coastal Flooding Mechanisms**

Figures 5.5.4.1 and 5.5.4.2 illustrate the predicted extents and depths of the potential flooding from the River Foyle and details of the impact of the flooding on property and key infrastructure is summarised in Table 5.5.4.2. Londonderry has no formal sea defences, however, the banks/quays act as a form of coastal defence that provides limited protection to the low lying areas of the City. The coastal modelling predicts that at the 10% AEP tidal event flooding would take place due to overtopping of the quay at the Foyle Embankment and the banks at or near the Pennyburn Stream outlet to the Foyle. At the 2% AEP event overtopping of banks/quays would also take place near the Craigavon Bridge, at Queen's Quay and the McFarland Quay. At the other modelled events 1 in 75, 1 in 100, 1 in 200 and 1 in 200 climate change, the extent of the flooded areas increases but the overtopping of the quays/banks would continue in these five areas. Flooding could be up to 1m at the more extreme events. The water levels for various return periods are shown below. There are no flooding hot spots in the vicinity and no records to indicate that Rivers Agency has responded to localised flooding problems. From Table 5.5.4.2, flooding from the 0.5% AEP

event is estimated to affect 94 residential and 237 non-residential properties with a damage cost of around £13,339,440. The total water levels for various return periods are shown below in Table 5.5.4.1.

Return Period (Year)	Total Water Level (OD Belfast)
2	2.056m
10	2.296m
50	2.531m
75	2.593m
100	2.635m
200	2.735m
1000	2.971m

Table 5.5.4.1 – Return Period/Total Water Level

# Coolkeeragh

The Coolkeeragh Power Station is in an area of further study rather than a significant flood risk area. Nevertheless, this area is considered as the Power Station is key infrastructure. The modelling predicts flooding of the Power Station site as the railway embankment is not a designated sea defense and is, therefore, ignored in the modelling. In practice the railway embankment acts as a form of sea defense and the Power Station site is unlikely to flood from the sea. However, there is always a risk that the railway embankment could fail with catastrophic consequences. There are no flooding hot spots in the vicinity and no records to indicate that Rivers Agency has responded to localised flooding problems.

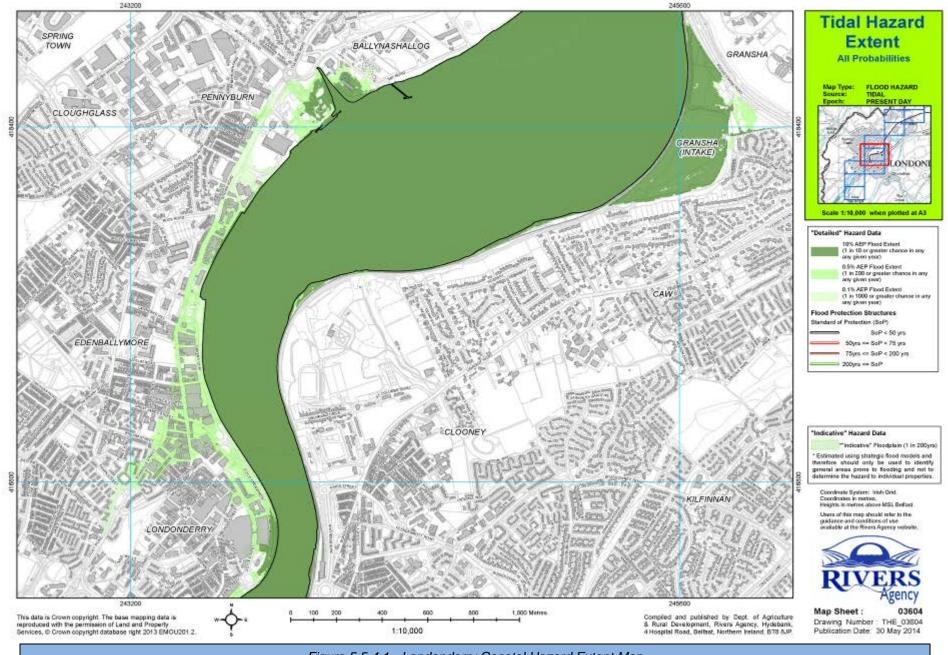


Figure 5.5.4.1 - Londonderry Coastal Hazard Extent Map

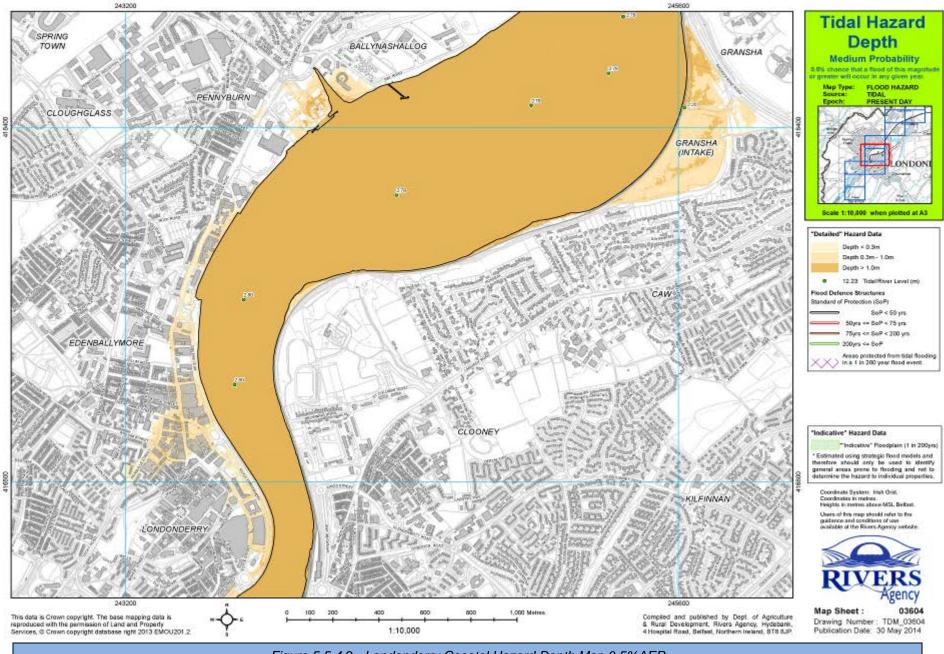


Figure 5.5.4.2 - Londonderry Coastal Hazard Depth Map 0.5%AEP

Table 5.5.4.2 - Londonderry SFRA				
Potential Adverse Consequences – Coastal Flooding				
'	Flood Event % AEP			
	10% AEP	0.5% AEP	0.1% AEP	
Residential (Nr)	2	94	147	
Non Residential (Nr)	8	237	281	
Economic Damage (£)	£103,555	£13,339,440		
Annual Average Damage (£)		£254,504		
Present Value (£)		£7,635,120		
Tresent value (L)		27,000,120	,	
IPPC sites (Nr)	0	0	0	
Community Assets (Nr)	0	3	3	
Care Homes	0	0	0	
GP Surgery's	0	2	2	
Fire stations	0	0	0	
Hospitals	0	0	0	
Police Stations	0	1	1	
Schools	0	0	0	
Key Infrastructure (Nr)	0	45	51	
NIW Wastewater Treatment Works	0	0	0	
NIW Sewage Pumping Stations	0	3	3	
NIW Water Treatment Work	0	0	0	
NIW Treated Water Pumping Stations	0	0	0	
NIE Substation 6to11kV	0	19	22	
NIE Substation 33kV	0	0	1	
NIE Substation 275kV	0	0	0	
NIE Substation 110kV	0	0	0	
Road Service - Trunk Road	0	23	25	
Environmental Designated sites (Nr)	0	0	0	
AONB ASSI	0	0	0 0	
Environmentally Sensitive Areas	0	0	0	
Maritime Nature Reserve	0	o l	0	
Nature Reserve	0	0	0	
RAMSAR	0	0	0	
SAC	0	o l	0	
Sites of Local Nature Conservation Importance	0	0	0	
SPA	0	0	0	
RSPB Reserve	0	0	0	
UWT Nature Reserve	0	0	0	
Built Heritage sites (Nr)	0	15	31	
National Trust	0	0	0	
Listed Buildings	0	15	27	
Sites and Monuments Records	0	0	4	
Buildings of Special Architectural or Historical Interest	0	0	0	
Areas of Significant Archaeological Interest	0	0	0	
Historic Gardens	0	0	0	

# 5.5.5 Fluvial Flood Risk Assessment

## **Flood Model**

The model used to assess the fluvial risk to Londonderry settlement is an Infoworks ICM 2D model, developed by a Rivers Agency Consultant. There has been cooperation between the Office of Public Works in the Republic of Ireland and Rivers Agency regarding the sharing of information on the Skeoge which has its source in Donegal.

# **Fluvial Flooding Mechanisms**

# **Londonderry – East Side of River Foyle**

## **Ardnabrocky Drain**

Figure 5.5.5.1 illustrates the predicted extents of the potential flooding from the Ardnabrocky Drain and details of the impact of the flooding on property and key infrastructure is summarised in Table 5.5.5.1. The fluvial modelling predicts that flooding would first take place at the 50% AEP (1 in 2 year) event. There is little change in the extent or depth (less than 300mm) of flooding up to and including the 1% AEP (1 in 100 year) event. This may be due to the topography of the site. Storm drainage would have to be taken into consideration (it may significantly reduce the affect of flooding). There is a change in pipe diameter from 250mm to 600mm diameter which may exacerbate the situation. There are no flooding reports. From Table 5.5.5.1, flooding from the 1% AEP event is estimated to affect 4 residential and 6 non-residential properties with a damage cost of around £39,570.

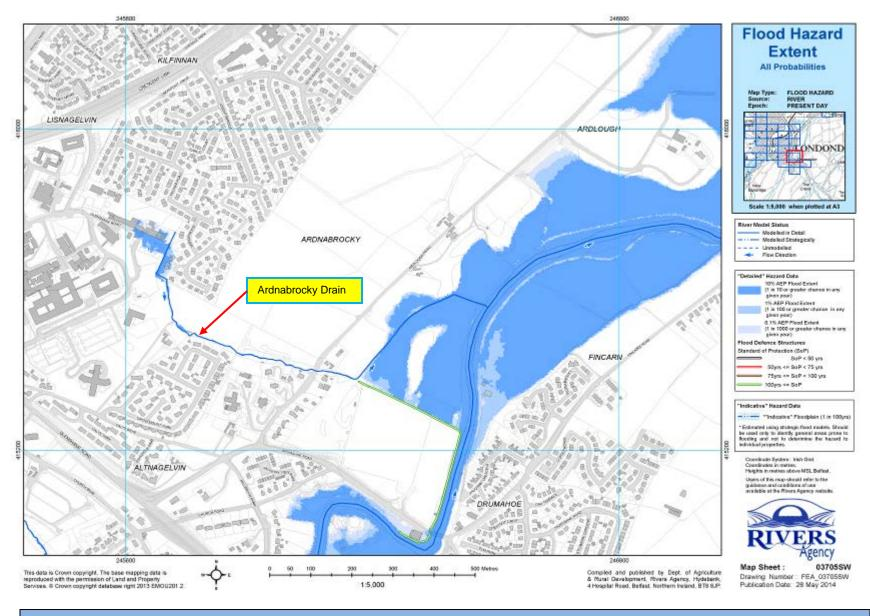


Figure 5.5.5.1 - Flood Hazard Extent Map for Ardnabrocky Drain, Londonderry

Table 5.5.5.1 - Londonderry SFRA -	- Ardnabro	cky Drain	
Potential Adverse Consequences – Fluvial Flooding			
	Flood Event % AEP		
	10% AEP	4% AEP	1% AEP
Residential (Nr)	4	4	4
Non Residential (Nr)	6	6	6
Economic Damage (£)	£31,142	£32,902	£39,570
Annual Average Damage (£)	,	£20,980	
Present Value (£)		£629,400	
IPPC sites (Nr)	0	0	0
IFFC Sites (NI)		U	U
Community Assets (Nr)	0	0	0
Care Homes	0	0	0
GP Surgery's	0	0	0
Fire stations	0	0	0
Hospitals	0	0	0
Police Stations	0	0	0
Schools	0	0	0
Key Infrastructure (Nr)	0	0	0
NIW Wastewater Treatment Works	0	0	0
NIW Sewage Pumping Stations	0	o	0
NIW Water Treatment Work	0	Ö	0
NIW Treated Water Pumping Stations	0	o	0
NIE Substation 6to11kV	o	o	0
NIE Substation 33kV	o	o	0
NIE Substation 275kV	o	Ö	Ö
NIE Substation 110kV	0	o	0
Road Service - Trunk Road	o	0	0
Environmental Designated sites (Nr)	0	0	0
AONB	0	0	0
ASSI	0	0	0
Environmentally Sensitive Areas	0	ő	0
Maritime Nature Reserve	0	0	0
Nature Reserve	0	Ö	0
RAMSAR	0	0	0
SAC	0	0	0
Sites of Local Nature Conservation Importance	0	0	0
SPA	0	Ö	0
RSPB Reserve	0	ő	0
UWT Nature Reserve	0	Ö	0
Built Heritage sites (Nr)	0	0	0
National Trust	0	0	0
Listed Buildings	o	0	0
Sites and Monuments Records	o	o	Ö
Buildings of Special Architectural or Historical Interest	ő	Ö	0
Areas of Significant Archaeological Interest	ő	Ö	Ö
Historic Gardens	o	o	0
riiotorio Garactio			

# Burnagibbagh

Figure 5.5.5.2 illustrates the predicted extent of the potential flooding from the Burnagibbagh and details of the impact of the flooding on property and key infrastructure is summarised in Table 5.5.5.2. The fluvial modelling predicts that there would be flooding just upstream of the confluence of the Burnagibbagh with the River Faughan. At the 50% AEP (1 in 2 year) event the Burnagibbagh would overflow and at the 4% AEP (1 in 25 year) event, flooding of houses would take place. The 1% AEP (1 in 100 year) event would affect many houses with depths up to 1m. Culverts at Church Brae and Ivy Mead may restrict flows and thus contribute to the flooding. There are no flooding hot spots in the vicinity though records indicate that Rivers Agency has responded to localised flooding problems. From Table 5.5.5.2, flooding from the 1% AEP event is estimated to affect 76 residential and 13 non-residential properties with a damage cost of around £409,788.

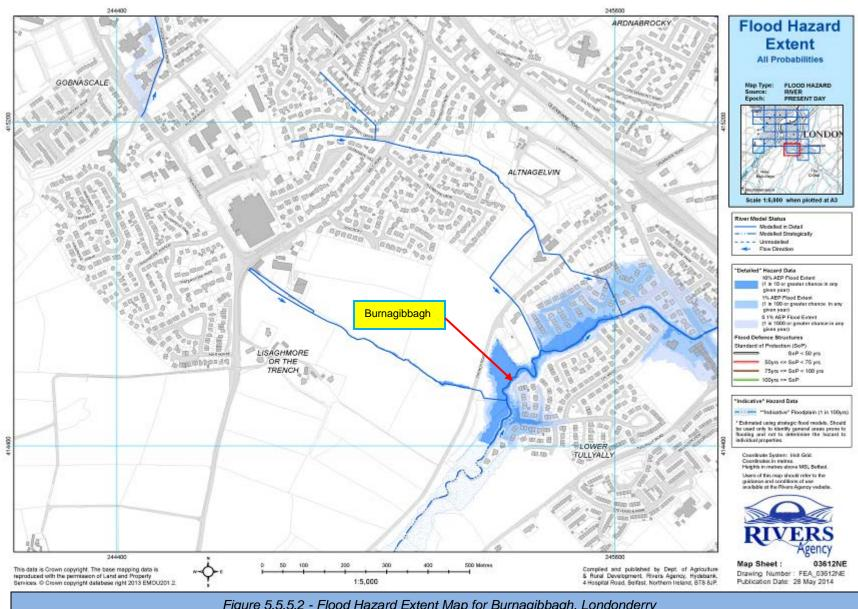


Figure 5.5.5.2 - Flood Hazard Extent Map for Burnagibbagh, Londonderry

Table 5.5.5.2 - Londonderry SFRA – Burnagibbagh			
Potential Adverse Consequences – Fluvial Flooding			
	Flood Event % AEP		
	10% AEP	4% AEP	1% AEP
Residential (Nr)	1	17	76
Non Residential (Nr)	0	0	13
Economic Damage (£)	0	£14,064	£409,788
Annual Average Damage (£)		£27,194	,
Present Value (£)		£815,820	
IPPC sites (Nr)	0	0	0
11 1 0 Sites (NI)			J
Community Assets (Nr)	0	0	0
Care Homes	0	0	0
GP Surgery's	0	0	0
Fire stations	0	0	0
Hospitals	0	0	0
Police Stations	0	0	0
Schools	0	0	0
Key Infrastructure (Nr)	0	0	2
NIW Wastewater Treatment Works	0	0	0
NIW Sewage Pumping Stations	0	0	0
NIW Water Treatment Work	0	0	0
NIW Treated Water Pumping Stations	0	0	0
NIE Substation 6to11kV	0	0	2
NIE Substation 33kV	0	0	0
NIE Substation 275kV	0	0	0
NIE Substation 110kV	0	0	0
Road Service - Trunk Road	0	0	0
Environmental Designated sites (Nr)	0	0	0
AONB	0	0	0
ASSI	0	0	0
Environmentally Sensitive Areas	0	0	0
Maritime Nature Reserve	0	0	0
Nature Reserve	0	0	0
RAMSAR	0	0	0
SAC	0	0	0
Sites of Local Nature Conservation Importance	0	0	0
SPA	0	0	0
RSPB Reserve	0	0	0
UWT Nature Reserve	0	0	0
Built Heritage sites (Nr)	0	0	0
National Trust	0	0	0
Listed Buildings	0	0	0
Sites and Monuments Records	0	0	0
Buildings of Special Architectural or Historical Interest	0	0	0
Areas of Significant Archaeological Interest	0	0	0
Historic Gardens	0	0	0

# **Woodburn Park Stream**

Figure 5.5.5.3 illustrates the predicted extent of the potential flooding from the Woodburn Park Stream and details of the impact of the flooding on property and key infrastructure is summarised in Table 5.5.5.3. The fluvial modelling predicts that water would spill from a manhole in Glenshane Road and 3 manholes immediately downstream at the 1% AEP (1 in 100 year) event. In this event properties and roads would be affected but generally the flow would be shallow, less than 300mm. There are no hot spots associated with the flooding and there is no evidence of property flooding. The culvert has Structural Grades of 1 or 2 in the immediate vicinity of the manholes that would overflow, so there are no structural problems nearby. From Table 5.5.5.3, flooding from the 1% AEP event is estimated to affect 74 residential and 41 non-residential properties with a damage cost of around £115,324.

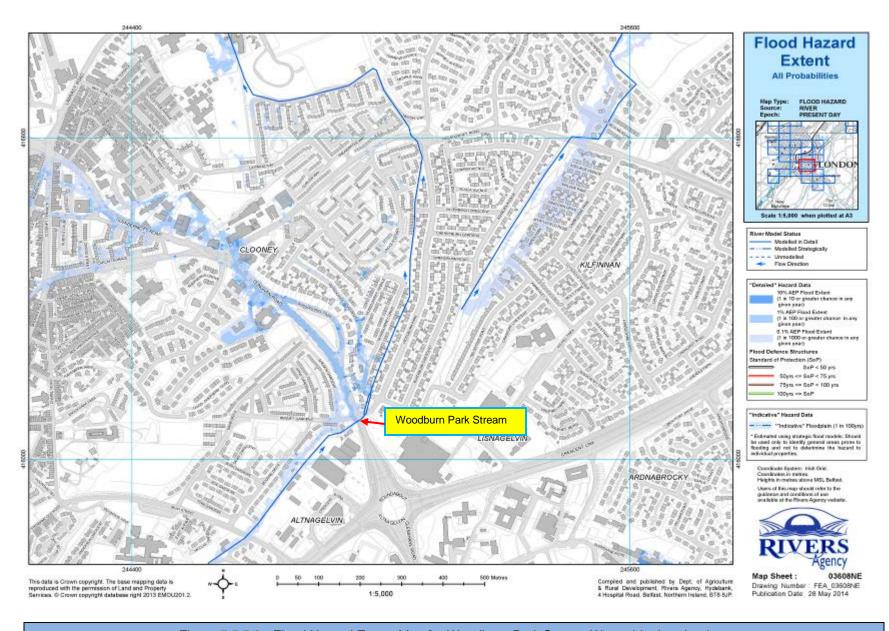


Figure 5.5.5.3 - Flood Hazard Extent Map for Woodburn Park Stream Waterside, Londonderry

Table 5.5.5.3 - Londonderry SFRA – Woodburn Park Stream			
Potential Adverse Consequences – Fluvial Flooding			
•	Flood Event % AEP		
	10% AEP	4% AEP	1% AEP
Residential (Nr)	8	34	74
Non Residential (Nr)	6	27	41
Economic Damage (£)	£1,067	£40,079	£115,324
Annual Average Damage (£)	,,,,,,,,,,,,,,,,,,,,,,,,,,,,,,,,,,,,,,,	£5,994	
Present Value (£)		£179,820	
· · ·			
IPPC sites (Nr)	0	0	0
Community Assets (Nr)	0	0	0
Care Homes	0	0	0
GP Surgery's	0	0	0
Fire stations	0	0	0
Hospitals	0	0	0
Police Stations	0	0	0
Schools	0	Ö	ő
Key Infrastructure (Nr)	0	4	5
NIW Wastewater Treatment Works	0	0	0
NIW Sewage Pumping Stations	0	Ö	0
NIW Water Treatment Work	Ö	Ö	ő
NIW Treated Water Pumping Stations	o	0	o
NIE Substation 6to11kV	0	2	2
NIE Substation 33kV	o	0	0
NIE Substation 275kV	o	0	Ö
NIE Substation 110kV	0	0	0
Road Service - Trunk Road	0	2	3
Environmental Designated sites (Nr)	0	0	0
AONB	0	0	0
ASSI	0	0	0
Environmentally Sensitive Areas	0	0	0
Maritime Nature Reserve	0	0	0
Nature Reserve	0	0	0
RAMSAR	0	0	0
SAC	0	0	0
Sites of Local Nature Conservation Importance	0	0	0
SPA	0	0	0
RSPB Reserve	0	0	0
UWT Nature Reserve	0	0	0
Built Heritage sites (Nr)		1	1
National Trust	0	0	0
Listed Buildings	0	1	1
Sites and Monuments Records	0	0	0
Buildings of Special Architectural or Historical Interest	0	0	0
Areas of Significant Archaeological Interest	0	0	0
Historic Gardens	0	0	0

# Londonderry - West Side of River Foyle

Watercourses flow into the either the River Foyle or the Skeoge watercourse which enters the Republic of Ireland after a short distance. The Ballymagroarty Headwater Diversion watercourse may be diverted to either the River Foyle or the Skeoge. In the 1990s the Skeoge Diversion Scheme diverted some of the flow which would have passed into the Rol via the Skeoge to the River Foyle. This Scheme enabled extensive development to take place.

# Pennyburn Stream

Figure 5.5.5.4 illustrates the predicted extents of the potential flooding from the Pennyburn Stream and details of the impact of the flooding on property and key infrastructure is summarised in Table 5.5.5.4. The fluvial modelling predicts that water would spill from manholes near the junction of the Buncrana and Balliniska Road with flooding first appearing at the 20% AEP (1 in 5 year) event. At the 1% AEP (1 in 100) event, large parts of the Balliniska Business Park and a section of the Springtown Industrial Estate would be affected by flooding with depths of up to 1m. There are no flooding hot spots in the vicinity and no records to indicate that Rivers Agency has responded to localised flooding problems. From Table 5.5.5.4, flooding from the 1% AEP event is estimated to affect 55 non-residential properties with a damage cost of around £592,714.

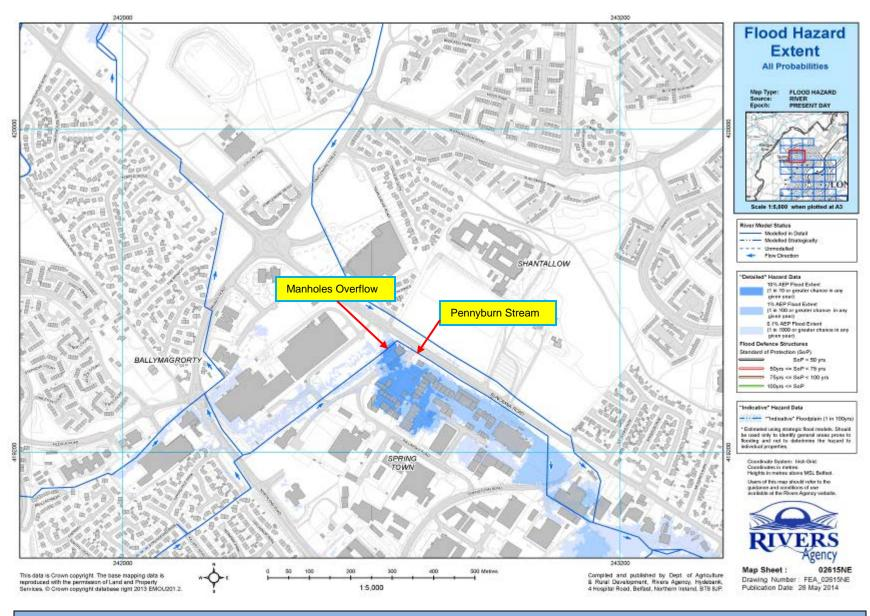


Figure 5.5.5.4 - Flood Hazard Extent Map for Pennyburn Stream, Londonderry

Table 5.5.5.4 - Londonderry SFRA -	- Pennybur	n Stream	
Potential Adverse Consequences – Fluvial Flooding			
·	Flood Event % AEP		
	10% AEP	4% AEP	1% AEP
Residential (Nr)	0	0	0
Non Residential (Nr)	22	45	55
Economic Damage (£)	£37,064	£133,699	£592,714
Annual Average Damage (£)	,	£27,799	,
Present Value (£)		£833,970	
` '		· I	
IPPC sites (Nr)	0	0	0
Community Assets (Nr)	0	0	0
Care Homes	0	0	0
GP Surgery's	0	0	0
Fire stations	0	0	0
Hospitals	0	0	0
Police Stations	0	0	0
Schools	0	0	0
Key Infrastructure (Nr)	3	4	7
NIW Wastewater Treatment Works	0	0	0
NIW Sewage Pumping Stations	0	0	0
NIW Water Treatment Work	0	0	0
NIW Treated Water Pumping Stations	0	0	0
NIE Substation 6to11kV	2	3	6
NIE Substation 33kV	1	1	1
NIE Substation 275kV	0	0	0
NIE Substation 110kV	0	0	0
Road Service - Trunk Road	0	0	0
Environmental Designated sites (Nr)	0	0	0
AONB	0	0	0
ASSI	0	0	0
Environmentally Sensitive Areas	0	0	0
Maritime Nature Reserve	0	0	0
Nature Reserve	0	0	0
RAMSAR	0	0	0
SAC	0	0	0
Sites of Local Nature Conservation Importance	0	0	0
SPA	0	0	0
RSPB Reserve	0	0	0
UWT Nature Reserve	0	0	0
Built Heritage sites (Nr)		_	-
National Trust	0	0	0
Listed Buildings	0	0	0
Sites and Monuments Records	0	0	0
Buildings of Special Architectural or Historical Interest	0	0	0
Areas of Significant Archaeological Interest	_	•	_
Historic Gardens	0	0	0

## Creggan Burn

Figure 5.5.5.5 illustrates the predicted extents of the potential flooding from the Creggan Burn and details of the impact of the flooding on property and key infrastructure is summarised in Table 5.5.5.5. The fluvial modeling predicts that flooding would take place in the vicinity of the Glen Road and Northland Road. Initially the roads would be affected at the 50% AEP (1 in 2 year) event. At the 4% AEP (1 in 25) event, houses and other buildings would begin to be affected and at the 1% AEP (1 in 100 year) event the depth of the flood water would be generally less than 300mm but on the Glen Road the depth of water would be up to 1m. Shallow flooding (generally less than 300mm) would also occur in the valley between Glen Road and Creggan Lower Reservoir. The modelling would suggest inadequate capacity in the culvert. It should be noted that the reservoirs may provide some flood attenuation in certain conditions. With respect to the structural condition, most of the culvert between Creggan Lower Reservoir and Northland Road is either Structural Grade 1 or 2. However, a section of culvert near the Creggan Lower Reservoir is Structural Grade 4 and a section at Glen Road is Structural Grade 3. There are no flooding hot spots in the vicinity and no records to indicate that Rivers Agency has responded to localised flooding problems. From Table 5.5 5.5, flooding from the 1% AEP event is estimated to affect 13 residential and 4 non-residential properties with a damage cost of around £24,412.

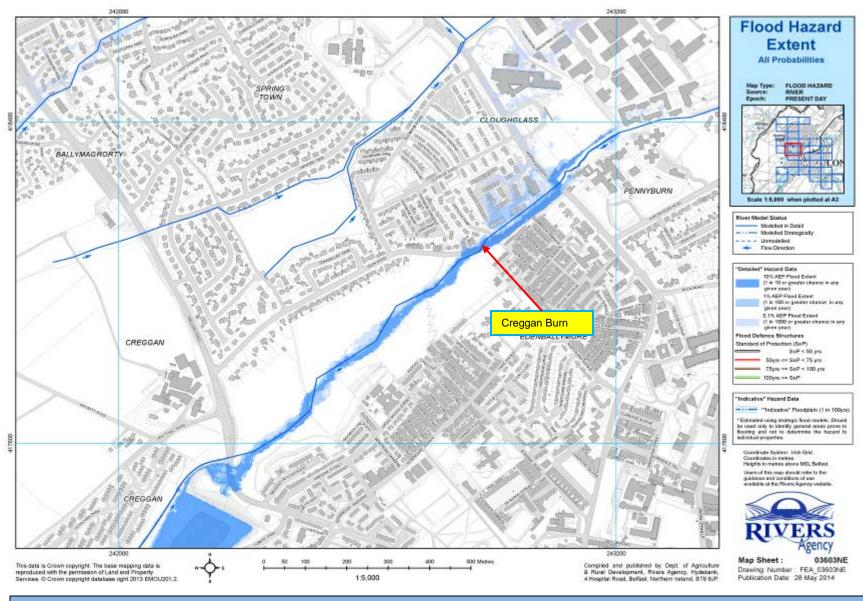


Figure 5.5.5.5 - Flood Hazard Extent Map for Creggan Burn, Londonderry

Table 5.5.5.5 - Londonderry SFRA – Creggan Burn			
Potential Adverse Consequences – Fluvial Flooding			
	Flood Event % AEP		
	10% AEP	4% AEP	1% AEP
Residential (Nr)	1	5	13
Non Residential (Nr)	1	2	4
Economic Damage (£)	£679	£2,962	£24,412
Annual Average Damage (£)		£1,116	
Present Value (£)		£33,480	
IPPC sites (Nr)	0	0	0
Community Assets (Nr)	0	0	0
Care Homes	0	0	0
GP Surgery's	0	0	0
Fire stations	0	0	0
Hospitals	0	0	0
Police Stations	0	0	0
Schools	0	0	0
Key Infrastructure (Nr)	1	1	1
NIW Wastewater Treatment Works	0	0	0
NIW Sewage Pumping Stations	0	0	0
NIW Water Treatment Work	0	0	0
NIW Treated Water Pumping Stations	0	0	0
NIE Substation 6to11kV	1	1	1
NIE Substation 33kV	0	0	0
NIE Substation 275kV	0	0	0
NIE Substation 110kV	0	0	0
Road Service - Trunk Road	0	0	0
Environmental Designated sites (Nr)	0	0	0
AONB	0	0	0
ASSI	0	0	0
Environmentally Sensitive Areas	0	0	0
Maritime Nature Reserve	0	0	0
Nature Reserve	0	0	0
RAMSAR	0	0	0
SAC Sites of Legal Nature Conservation Importance	0	0	0
Sites of Local Nature Conservation Importance SPA	0	0	0
	0	0	0
RSPB Reserve UWT Nature Reserve	0	0 0	0
Built Heritage sites (Nr)	0	0	0
National Trust	0	0	0
Listed Buildings	0	0	0
Sites and Monuments Records	0	0	0
Buildings of Special Architectural or Historical Interest	0	0	0
Areas of Significant Archaeological Interest	0	0	0
Historic Gardens	0	0	0
riistorio Garuelis	_ U	U	U

#### **5.5.6** Proposed Flood Mitigation Measures

#### **Prevention**

As well as managing the existing flood risk to people and properties in Londonderry it is important that the flood risk is not increased by new development in areas of known flood risk. Northern Ireland's planning policies adopt a precautionary approach to development that aim to prevent future development that may be at risk of flooding or that may increase the risk of flooding elsewhere.

Reference should be made to Section 4.4 under the headings Planning NI and Local Government regarding the reform and restructuring of the planning system in Northern Ireland. Rivers Agency's Planning Advisory Unit provides advice to Planning NI and Local Councils in relation to the prevention of flooding. In particular Local Councils are advised on Development Plans and at the Planning Application stage. Flood mapping information is used to inform the local Development Plans to ensure, where possible, that new zonings are located outside the identified flood risk areas. In the determination of planning applications any proposed development within a flood risk area will either be advised against or will be further considered if it meets one of the "Exception" rules and is accompanied by a suitable Flood Risk/Drainage Assessment. Applications that relate to "Greenfield" built development in fluvial floodplains are unlikely to be accepted, whereas applications for recreation purposes and amenity open space will usually be accepted.

#### **Development Plans**

In the preparation of new Development Plans for Londonderry, Rivers Agency advises against bringing forward sites or the zoning of any land, particularly for built development, that has been identified from the flood maps as being within the 1 in 100 year fluvial floodplain/1 in 200 year coastal floodplain/reservoir inundation area or is susceptible elsewhere to surface water flooding. Rivers Agency shall also review the existing Development Plan for Londonderry with a view to addressing flood risk issues which have only recently been identified as a result of the new flood maps.

The main (undeveloped) flooded areas, amongst others, within the Londonderry Significant Flood Risk Area are:-

Areas within the floodplain of the River Faughan – for example near Ardlough Road.

#### **Planning Applications**

Fluvial/Coastal Areas at Risk

Rivers Agency shall advise against the development of all sites that are located within the 1 in 100 year fluvial floodplain/1 in 200 year coastal floodplain, irrespective of whether they are located within a current development plan or as a single site application outside the plan area. For those sites within the 100 year fluvial floodplain/1 in 200 year coastal floodplain where the principle of development has been accepted by the Local Council as meeting the "Exception Test", Rivers Agency will further consider the application through the appraisal of an accompanying Flood Risk Assessment that will need to demonstrate suitable flood mitigation measures.

The main existing developed areas, amongst others, at flood risk within Londonderry where re-development may be likely to take place are:-

The low lying areas behind the quays on the west side of the Foyle – for example, Foyle Street,
 Water Street, Foyle Embankment, Queens Quay, Strand Road and Rossville Street.

#### Areas at Risk of Surface Water Flooding

For those sites outside the 1 in 100 year AEP fluvial floodplain/1 in 200 year coastal floodplain that are located in an area where there is evidence of a history of surface water flooding (identified by flood hardship payments), Rivers Agency will further consider the application through the appraisal of the accompanying Drainage Assessment that will need to demonstrate suitable flood mitigation measures. Where there is potential for surface water flooding as indicated in the 'purple' predicted areas on the Surface Water Maps, Rivers Agency will advise that the applicant should assess the flood risk and drainage impact to the site and construct in an appropriate manner.

The main areas identified in Londonderry as being at surface water flood risk are:-

The low lying areas behind the quays on the west bank of the Foyle – for example, Foyle Street,
 Strand Road and Rossville Street.

#### Areas at Risk of Flood Inundation from Reservoirs

For all development proposals that are located within the potential flood inundation area of a controlled reservoir we will further consider the application through the appraisal of the accompanying Flood Risk Assessment that will need to demonstrate suitable flood mitigation measures. If it is a new development proposal we will also need the applicant to demonstrate that the condition, management and maintenance regime of the reservoir is appropriate to provide sufficient assurance regarding reservoir safety.

The controlled reservoirs identified in the Londonderry area are:-

- Creggan Lower; and
- Creggan Upper.

#### **Protection**

Structural measures are still one of the main options in providing flood protection to people and property impacted by the effects of extensive flooding. It is, therefore, important that we continue to target investment by providing flood defence, culvert alleviation schemes, and infrastructure upgrade works to those communities at greatest need.

The alleviation of surface water flooding, in particular, will require input from a number of bodies. The Flood Investment and Planning Group, FIPG, provides a coordinated approach across Government in relation to the investigation of flooding, agreeing responsibilities and identifying collaborative solutions. The group is represented by Rivers Agency, NI Water and Transport NI, amongst others, with flood risk management responsibilities.

There are a number of stages to follow when procuring a flood alleviation scheme. The potential scheme needs to be first subjected to a feasibility study that will also include an economic appraisal. From the detailed Hazard and Risk Maps a "Flood Risk Metric Tool" (FRISM) is used in urbanised flooded areas to get an estimate of the likely property damages as a result of a range of flood events. The estimated cost of a scheme is then compared to the total "damage avoidance benefits" that the scheme will provide to the property over the scheme's design life. If the benefit/cost ratio is greater than 1 (Net Present Value, NPV, figure is positive) the potential scheme will be referred to Rivers Agency's Capital Procurement Unit for a feasibility study to be undertaken.

If the flooding issue identified is not solely Rivers Agency's responsibility, or is the responsibility of NI Water or Transport NI such as a local drainage or road infrastructure issue, it will be referred either to FIPG or directly to the responsible body, for their further consideration.

If a benefit cost analysis identifies a viable scheme, a scheme will then be placed on a prioritisation list for works with other competing schemes. The position on the list will depend on a set marking criteria, such as the benefit/ cost ratio and the overall scheme costs. Depending on the availability of resources it may take anything from between 2-5 years for the scheme to progress from the start of the feasibility study to construction works commencing on the ground.

Within the Londonderry area the following potential schemes have been identified and will be referred to the appropriate bodies for further investigation or detailed feasibility study.

#### Potential Schemes in Londonderry SFRA

#### Coastal

Given the coastal damages calculated it is proposed that the City is considered for a Flood Alleviation Scheme and it should be prioritised for the Works Study Programme.

#### Fluvial

Given the fluvial damages calculated it is proposed that the following watercourses are considered for Flood Alleviation Schemes and prioritised for the Works Study Programme:-

- · Ardnabrocky Drain;
- · Burnagibbagh;
- Woodburn Park Stream; and
- Pennyburn Stream.

As the fluvial damages for the following watercourse is not considered high enough it will not be progressed to the Works Study Programme:-

· Creggan Burn.

However, it will continue to be subject to routine maintenance by Rivers Agency.

#### Coolkeeragh (Power Station)

There has been ongoing liaison between Rivers Agency and Electricity Supply Board (ESB) regarding the tidal flood risk at this site.

#### **Preparedness**

#### **Fluvial**

In Londonderry it is not possible to prevent or protect against all flooding. Indeed, even where flood defences exist it is possible in an extreme event that these could be over topped and flooding could still occur.

Having recognised this fact considerable effort in recent years has been made by emergency planners in Government Departments, Councils, and the Emergency Services working together and sharing information to ensure a coordinated response.

However, despite these improvements during significant flood events the emergency response of Government Departments and the Emergency Services can become over stretched. This means that not all calls for assistance during a flood event may be responded to in a timely manner. With this in mind it is important that households and communities, subject to a known flood risk, are prepared. The detail of preparedness actions including flood warning and informing activities planned from a regional perspective are provided in Appendix E.

This is not Government withdrawing from any undertaking to respond in emergencies but an additional layer of support to ensure Government Departments and the public work together to reduce the overall impacts of flooding.

From the flood risk assessment there are 4 areas of Londonderry subject to flood risk and may have flooded before. Therefore, they may benefit from the flood warning and informing proposals outlined in Appendix D.

A pilot project of community engagement to deliver flood warning and informing, held in 2014, identified basic assessment formulae to assess and score areas that could potentially be a focus for flood warning and informing actions. Based on this scoring these areas did not score high enough to be placed within the top 20 communities to be offered a programme of community engagement during the period of this Plan. However, if communities want to become more resilient, the Department is committed to providing assistance were possible to develop the consistent approach to resilience. The NI Direct website <a href="www.nidirect.gov.uk/">www.nidirect.gov.uk/</a> will host further information and advice on what to do in advance of flooding, what to do during flooding and how to recover after flooding. The website will also contain templates for communities wishing to develop their own plan.

#### **Coastal Flood Response Plans**

Coastal flooding has the potential to have a significant impact in terms of risk to life. This is mainly due to the rate of inundation from the sea at the height of the tidal cycle. In light of this the emergency response to significant coastal flooding with a risk to life will be led by PSNI and evacuation of potentially affected areas will be a real consideration.

To ensure a co-ordinated approach local, tactical Coastal Flooding Emergency Response Plans are being developed for Londonderry. This will link to a strategic Coastal Flooding Emergency Response Plan. The Coastal Flood Response Plan aims to provide a pre-planned response to a warning of coastal flooding and outline the graduated incident and co-ordinated inter-agency response to a potential or actual coastal flooding event.

The objectives of the plan are to:-

- Identify activation triggers for responding to a coastal flood warning or incident;
- Document the actions to be taken on receipt of a coastal flood warning;
- Set out the process for a co-ordinated response including the graduated incident management of a potential or actual coastal flooding event; and
- Ensure a common understanding of the potential impacts of a coastal flooding event in each area and act as a reference document for all the agencies involved to provide a pre-planned response at various levels of coastal flood risk.

# Section 6

### 6. Implementation

This section details how the measures to manage flood risk for each Significant Flood Risk Area (SFRA) will be implemented. It also explains how they will influence future actions and highlights the benefits of their implementation.

The measures (Prevention, Protection and Preparedness) are identified for each SFRA in Sections 5 of this document.

The detail on specific protection measures, that is, the appraisal and development of flood alleviation schemes, including natural flood risk management options if feasible, will be developed throughout the cycle of these FRMPs.

#### 6.1 Prevention

#### 6.1.1 Prevention – Implementation

The Prevention measure will be implemented through Rivers Agency's Planning and Advisory Unit providing advice to Planning NI and Local Councils in relation to the prevention of flooding. In particular, Local Councils are advised at the Development Planning and Planning Application stages of the planning process, concerning proposed development in floodplains that it considers to be inappropriate.

The role of Rivers Agency's Planning Advisory Unit (PAU) will be key in implementing this measure.

The detail of the approaches that underpin *Prevention* are expanded upon in the text for each SFRA in Section 5. The implementation of this measure will continue throughout the cycle of these FRMPs.

#### 6.1.2 Prevention – Drivers for future actions

The implementation of this measure will drive the following:-

- The need to review, as necessary, Planning Policies in relation to flood risk.
- The need to have up to date flood risk and hazard mapping.
- The need to further engage with critical infrastructure providers on the appropriate location and resilience of their installations.
- The need to link development emergency response plans, compiled as part of a flood risk assessment, with broader community emergency plans taken forward in implementing the preparedness measure.

#### 6.1.3 Prevention – Key Benefits of Implementation

In Northern Ireland the application of a robust planning policy in relation to land use planning, has already been beneficial in ensuring that the overall numbers of properties and critical infrastructure at risk of flooding do not increase and that any re-development is built with suitable flood resistance/resilience measures.

In Northern Ireland, the number of properties at risk of flooding is around 1 in 18, compared to 1 in 6 in England.

The critical factor in keeping this figure so low in Northern Ireland has been the strict application of a sustainable land-use policy (particularly PPS15). It is vital, therefore, that planning policy relating to flood risk is strictly adhered to throughout the duration of these FRMPs and beyond.

#### 6.2 Protection

#### 6.2.1 Protection - Implementation

Protection measures will be implemented by the completion of already identified and programmed flood alleviation schemes, infrastructure upgrading works and routine maintenance activities, as well as carrying out studies to identify further works to be taken forward.

This will involve Transport NI, NI Water and Rivers Agency both individually and, where necessary, collectively, working together particularly through the auspices of the Flood Investment and Planning Group (FIPG). At an early stage in this first Plan cycle, these organisations will be moving together into a new department which should benefit the implementation process.

The detailed analysis of each of the SFRAs identifies, as appropriate, the need for further studies to determine approaches in implementing protection measures. In some locations this will build upon the investment in flood alleviation schemes already made in these areas.

These FRMPs do not deal with the detail of individual schemes or definite scheme proposals, as this is not possible for all the SFRAs at this stage. The focus, in the first instance, is on assessing the potential benefit, in terms of damage avoided, for each of the SFRAs.

This strategic approach, at this stage, is reasonable as the FRMPs are intended to consider a proactive approach to protection measures, as opposed to a post flood event reactive approach. It also allows for a broader approach in the development of flood protection infrastructure, in terms of funding, partners and the implementation of natural flood risk management techniques.

A Homeowner Flood Protection Grant Scheme, will be introduced in early 2016 This will improve the ability of householders and communities to enhance their property's resistence to flooding through the provision of individual property protection measures.

Details of flood protection measures for any of the SFRAs already underway, or at an advance stage of development will be presented at Local Flood Forum meetings in 2016.

#### 6.2.1 Protection – Drivers for future actions

The implementation of this measure will drive the following:-

- The need for continued inspection and maintenance of drainage and flood protection infrastructure including designated watercourses, culverts, sewerage systems and road drainage systems.
- A proactive, strategic approach, in the development of flood protection measures and work programmes.
- The development of Natural Flood Risk Management techniques in co-operation with partner organisations and the necessary underpinning policies to allow for a wider range of options to be used in developing flood protection measures.
- Greater integration with all flood protection, drainage and watercourse infrastructure providers in developing joint schemes with multiple benefits.
- The opportunity to review investment and financing options from a wider catchment based perspective.

#### 6.2.1 Protection – Key Benefits of Implementation

The key benefits in providing and maintaining flood protection and drainage infrastructure over the duration of these FRMPs is:

- The avoidance of risk to life and damage to property and infrastructure, which would otherwise be unprotected from flood risk.
- Opportunities for 'joined up' working with other infrastructure providers in terms of scheme development and investment efficiency.
- Opportunities to look at flood risk from a catchment-wide perspective with other water resource interested organisations and explore 'multiple benefits' that could be realised.

Other benefits include improved quality of life for those currently anxious about their property's vulnerability to flooding. Less pressure on emergency response resources, in protected areas, will mean improved efficiency in responding to those still exposed to a greater level of flood risk.

### 6.3 Preparedness

#### 6.3.1 Preparedness – Implementation

Preparedness measures will be implemented by a range of approaches. These include continuing to work together with co-responders, voluntary sector groups and communities to ensure a co-ordinated and timely emergency response when flooding occurs. The role of Local Government Emergency Planning Co-ordination Officers (EPCOs) is essential in implementing this element of preparedness activities. In addition, lessons learnt from post flood event debrief reports will inform improvements for the future.

Emergency planning exercises will, as resources permit, be held to add clarity to roles and responsibilities and share knowledge.

Flood Warning and Informing activities will also be key to ensuring responders and the public are able to put the necessary preparations in place in the event of flooding. The activities include development of the Community Resilience programme along with installation of new text alert stations to better inform communities at risk.

Enhancement of the 'Flooding Incident Line' will also take place. This will not only improve the reporting of flooding by the public but also communication between co-responders and better information during flooding events.

#### 6.3.2 Preparedness – Drivers for future actions

The implementation of this measure will drive the following:-

- The need for further emergency planning exercises.
- A review of 'Flood Warning and Informing' activities to inform further development in this area.
- Development of the Flooding Incident Line to improve this service for the public and provide real time data to co-responders during a flooding event.

#### 6.3.3 Preparedness – Key Benefits of Implementation

The key benefits in implementing the preparedness measures in this Plan are:-

- Improved emergency response from 'Government' during a flooding event.
- Better integration with co-responders in relation to information sharing before and during a flooding event
- Communities at known risk more resilient in dealing with flooding.
- Improved communications in relation to reporting a flooding event.

# Section 7

### 7. Overview of Measures and Costs of Implementation

### 7.1 Regional Measures – An Overview

# 7.1.1 Regional Measure 1 - Rivers Agency Drainage and Flood Defence Infrastructure Management

There are approximately 15,500 properties protected from flooding by above and below ground flood defence and drainage infrastructure which is inspected and maintained by the Department. Properties protected include homes, businesses, key networks of national infrastructure and many important historic buildings.

The Department adopts a sustainable approach to managing the risk of flooding by inspecting and maintaining its flood defence and drainage infrastructure. It also provides new infrastructure to reduce flood risk.

The Department's appraisal of drainage and flood defence infrastructure performance is based on routine visual assessments of infrastructure condition, risk assessments and risk analysis, supported by in-built asset redundancy (e.g. surcharge, free-board, etc). Change in performance can occur due to factors such as structural deterioration over time, physical damage, climatic change, increased development, poor maintenance, lack of resource/funding allocation etc. Thus there are many reasons to periodically undertake performance appraisals.

As an integral part of the management of its infrastructure, the Department considers six core priorities when establishing annual programmes for maintenance and capital expenditure: -

- Fulfil statutory responsibilities;
- Maintain infrastructure networks in a safe and satisfactory condition;
- Have full regard for safety, health and welfare of the public and employees;
- Support economic growth by reducing the risks of flooding;
- Provide the optimum standard of service to customers;
- Comply with the principles of sustainable development.

Achievement of the above priorities is considered when ranking programmes of maintenance works and individual schemes. Furthermore, maintenance and capital programmes are evaluated by taking account of environmental obligations, contractual commitments and cost-benefit criteria prior to inclusion in the annual works programme.

The Department delivers an annual infrastructure maintenance and capital programme aligned to the Department's objectives, annual budget allocations and infrastructure performance targets. In order to

maximise the use of available fiunding, it is necessary to prioritise investment on those elements of the network that provide the greatest drainage and flood risk benefit for the lowest whole-life cost.

### 7.1.2 Regional Measure 2 - Rivers Agency Watercourse Inspection and Maintenance

DARD Rivers Agency is responsible, on a permissive basis, for the maintenance of designated watercourses in Northern Ireland. This is necessary to alleviate flooding and to assist land drainage. In open watercourses, this work includes clearance of silt and gravel deposits in an environmentally acceptable manner; these build up naturally in river channels and can restrict the flow of water. Debris such as fallen trees, which can lead to blockages in watercourse channels, at bridges or at other channel constrictions, is also removed.

In the urban areas of towns and cities, watercourses may be culverted below ground and there is a substantial network of watercourse culverts in Northern Ireland. A comprehensive inspection and survey programme to assess their structural condition is undertaken on a cyclical basis. The Agency carries out maintenance work along the lengths of these culverts and at their inlets where metal screens, known as grilles, are often located to prevent debris entering and causing blockage which may result in flooding. Grilles are regularly inspected and debris is removed as necessary.

The Department adopts a standardised inspection and maintenance rolling programme to define standards, inspection frequencies and priorities depending on flood risk, land use drainage requirements and watercourse characteristics. Systematic inspection systems provide an objective approach to the need for, and quantification of, maintenance and form a defensible basis for the maintenance programmes. The Department's Maintenance Manual and Policy & Guidance documents provide a framework for the maintenance of Designated Watercourses. All such works are subject to the availability of resources.

Inspections and/or maintenance can be undertaken by Departmental staff or by contract depending on the particular circumstances. Rivers Agency's maintenance programme is published annually and is scrutinised by a variety of bodies with diverse interests.

Culvert inspection is undertaken to determine any obvious structural or serviceability defects that may result in increased flood risk. Inspection and repair of culverts is co-ordinated between operational and Headquarters staff to ensure efficiency and accuracy of records. Culvert inspections take the form of manhole inspections to check for standing water and obvious defects, walkthrough inspections in suitable systems using an underground team of trained personnel or, through surveying by CCTV camera.

#### **Inspection Frequency**

Watercourses can flow over considerable distances and have changing characteristics as they move from source to the sea. Due to differing channel characteristics, flood risk and drainage considerations, it is usually unnecessary to maintain the entire length of a watercourse under the same frequency of inspection.

Therefore, watercourses may be divided into defined "reaches", to be inspected in different years and at different frequencies if required.

Minimum inspection frequencies for open watercourses: -

**Rural Areas -** In general, an inspection frequency of 6 years is adequate although this may be extended to up to 10 years.

**Urban Areas -** In general, an annual inspection is undertaken.

#### **Maintenance**

Each year the Department carries out routine maintenance work on designated main, minor and urban watercourses. Watercourse maintenance is mainly required to reduce flood risk and to maintain the agricultural production potential of land. Minor works of repair and refurbishment to ancillary structures and installations are also carried out.

Consideration is given to whether any obstructions to flow or reduction in channel dimensions will have a significant impact on drainage and flood defence standards. Land use in the vicinity of a watercourse is taken into account when considering the degree of maintenance required and the methods to be employed. Where works have been identified that may impact on areas with environmental designations or other environmental features, careful consideration is given to the extent and methods used in consultation with the Department's Environmental staff.

Urban watercourses may require more frequent maintenance. These are generally defined as being within current urban development limits and/or where flooding, if it occurs, is likely to significantly affect built property or major infrastructure. Ad-hoc inspection and maintenance may be undertaken in advance of a storm, in response to complaints, interference by third parties, flooding incidents etc.

#### 7.1.3 Regional Measure 3 - Rivers Agency Planning Advice

Rivers Agency's Planning Advisory Unit (PAU) plays a key role under the heading of 'Prevention' in providing advice to Planning NI and local Councils on all drainage and flood related matters in regard to proposed development. In particular, local Councils are advised on the Development Plans and Planning Application stages. The recent transfer of planning functions from Planning NI to the 11 new Councils in April 2015 has resulted in significant changes for the parties involved in Planning.

Planning Advisory Unit's responsibilities are as follows:

- Providing expert engineering advice to Planning NI and Councils on proposed Area Development Plans and on individual Planning Applications and providing written representation and attendance at Public Examinations / Planning Appeals when required to do so;
- Providing advice to Planning NI and Councils on Environmental Impact Assessments and Statements relating to developments;

- Minimising flood risk to people, property and the environment through adherence and application of Planning policy relating to Flood Risk;
- Appraising Flood Risk Assessments and Drainage Assessments submitted by developers and their agents in accordance with the requirements of Planning policy;
- Providing internal advice to Rivers Agency staff on complex development issues and strategic infrastructure projects.

# 7.1.4 Regional Measure 4 - Rivers Agency Capital Works Programme in all areas including the 20 SFRAs

The Department is responsible in the Province for the maintenance of river drainage infrastructure and the execution of works to protect people and property against flooding from watercourses where need has been identified and where intervention can be justified on economic grounds. This is for <u>all</u> areas and not just within the 20 SFRAs. A formal and robust procedure for prioritising works schemes is necessary to ensure the Department addresses the areas of greatest need and facilitates proper management of limited budgets. This procedure also fulfills the requirement for accountability by the Department and reassures the Accounting Officer concerning the expedient use of public funds.

### 7.1.4.1 Prioritisation - General Principles

The need to carry out Capital Works is identified on a proactive basis, through the Flood Risk Management Plans (FRMPs) which identify Significant Flood Risk Areas (SFRAs) where there is potential for future flooding and, on a reactive basis, where there is a history of previous flooding or where Asset Management Plans (AMPs) identify assets that are in poor condition and need replacing or upgrading.

The Department's Capital Works Programme addresses these needs through the delivery of three main types of works:-

- River Flood Protection
- Coastal Flood Protection
- Repair / Replacement (Urban Culverts)

Each scheme is assessed against the following four criteria which are relevant in the decision making process and enable comparisons to be made on a consistent basis. The criteria listed in order of importance are:

- Degree of protection / Risk of failure
- Economics
- Special Consideration
- Financial Control

A score is assigned to each scheme for each criterion. The criteria are then weighted and scored to determine the final priority score of each individual scheme.

Assessment of Scheme Priority is carried out at an early stage in the life of a potential scheme, once the need for a scheme has been identified. As better information becomes available about the scheme, its priority may be reassessed; this may be undertaken, for example, during completion of the scheme feasibility study or scheme design. Priority may also be reassessed as a result of further flooding or as a result of other changes which may occur which impact on the scheme.

#### 7.1.4.2 Programme Information on the Internet

The Department publishes information on its larger flood risk management projects on the Investment Strategy for Northern Ireland's (ISNI's) website <a href="http://isni.gov.uk/">http://isni.gov.uk/</a> in the form of an 'Investment Activity Report'.

The Department posts information on:

- Construction Projects of value greater than £0.5m and,
- Services Projects e.g. Consultant Feasibility Studies or Reports, of value greater than £100k.

A current list of these flood risk management projects is available on an ISNI Project Report page via the following web-link:-

http://isni.gov.uk/projects\_rslt.aspx?p=135

Anyone accessing this Project Report can click on each project to access more detailed information.

Anyone requiring information about flood risk management projects, whether mentioned on the ISNI website or not, they should contact the Department via the contact details included within these FRMP documents.

#### 7.1.5 Regional Measure 5 - DRD Transport NI - Road Drainage

Transport NI is the sole Roads Authority in Northern Ireland. It has responsibility for over 25,000 km of public roads, together with 9,000 km of footpaths and a substantial number of bridges, street lights and public car parks.

Along with DARD Rivers Agency and NI Water, DRD Transport NI is one of the 3 government drainage asset owners in Northern Ireland. Transport NI operates a network of road drainage systems essentially to provide effective drainage of surface water from road carriageways.

Transport NI deals with the impacts of roads-related flooding. They maintain road drainage systems, organise road closures and traffic diversions, clear blockages during flooding and remove debris once flooding has receded. They will also take action to protect property that may be affected by road flooding.

Transport NI applies Sustainable Drainage Systems (SuDS) solutions, where appropriate, in their major road schemes.

Transport NI does not have a capital budget specifically allocated to flooding but in order to prevent as far as possible the occurrence of standing water or flooding of roadways, drainage systems are maintained as and

when required. Gullies in urban and rural areas are cleaned by Transport NI on a programmed basis, generally twice per year in urban situations and once per year in rural areas, and if necessary in an emergency.

In relation to major capital road improvements, an element of the work undertaken will include improved drainage; however, the associated costs attributable to any reduction in flooding are not readily identifiable. To improve drainage, capital funding is allocated through the structural maintenance budget. In 2015-16 year, £3.5m was allocated. The purpose of the allocation is for roads purposes only and it is not utilised for other local drainage or flood alleviation purposes.

Future budget allocations for structural maintenance are not known at this time. Therefore, for the purposes of the FRMP it is assumed that the element of Transport NI's budget which contributes to reduced flooding may be smaller and consequently an annual expenditure of £1m is included against Transport NI in the assessment of Costs for the Plans.

This work and its associated expenditure is considered to be spread throughout the Region and is therefore not specific to Significant Flood Risk Areas or Areas for further Study.

# 7.1.6 Regional Measure 6 - DRD Water Policy Division— Living with Water Programme

DRD Water Policy considers that significant capital investment is necessary in Belfast's drainage infrastructure to address the following issues:

- Increasing instances of serious flooding;
- Pollution risks: In 2014 the EU Water Framework Directive (WFD) water quality classification of the Belfast Harbour was classified as 'bad', and the inner part of Belfast Lough classified as 'moderate' status. NIEA assessed that this was due to continued diffused and point source pollution, such as from combined sewer overflows and WwTW discharges;
- Wasterwater Treatment Works working above capacity: The main Wastewater Treatment Works serving Belfast (Belfast WwTW at Duncrue) has to operate well above its theoretical design capacity, receiving more sewage than it was designed to treat.

In response to this requirement, in July 2014, the NI Executive agreed that the Department for Regional Development (DRD) should set up an interdepartmental group to develop a 'Strategic Drainage Infrastructure Programme' to determine the capital investment necessary to protect against flood risk (excluding flooding from the sea), enhance the environment and support economic growth.

To facilitate the development of this Programme, DRD has established the 'Living With Water Programme' (LWWP), the Board of which includes representatives from DRD, NI Water, Rivers Agency, TransportNI, Belfast City Council, DOE, NIEA, DFP and the Strategic Investment Board. In order to take a holistic, integrated approach to planning future drainage provision in 2015 the LWWP initiated 15 inter-linked work

packages. The focus of these work packages is to develop the detailed capital investment plan which will, when implemented, achieve the objectives at reduced cost and disruption, whilst also securing the necessary community and stakeholder support.

The main outputs of the Belfast Strategic Infrastructure Programme are expected to be:

- a) Private drainage infrastructure ownership defined, brought up to standard
- b) Storm separation progressed across areas of Belfast
- c) Sewers capacity increased and maintained
- d) Watercourses capacity increased if necessary, maintained, amenity value increased
- e) Drainage infrastructure designed for exceedance
- f) Combined Storm Overflows some closed, others improved
- g) Sewage pumping stations upgraded or replaced
- h) Increased storm storage within the sewerage network and WwTW
- 1) Belfast WwTW upgraded (increased capacity & new discharge standard)

#### Other activity will include:

- Catchment management measures to reduce diffused pollution
- Increased used of sustainable drainage systems (SuDS)

The LWWP will also drive close working between a number of organisations which are to become part of the new Department for Infrastructure from May 2016. As such, it will be at the forefront of establishing new ways of integrated working to deliver improved services and essential infrastructure across Northern Ireland.

In late 2015 the development of the Programme is being funded through existing resources from the members of the Programme Board. Early estimates for the project delivery stage range from £350m to £750m for Belfast alone, and the various elements of the Programme need to be fully costed. It is envisaged that construction works will commence in 2020 and be completed in 2026. The projected capital expenditure in 2020/21 is £11m.

In relation to the flooding elements of the LWWP, it is projected that these will comprise around 25% of the associated costs. This will include a cost overhead for staff time and consultancy expertise in developing the Programme, generating feasibility studies and design & supervision of capital works.

From the information above, within the period of the Flood Risk Management Plans, the LWWP will be scheduled to commence in the final year of this cycle, so within this Plan period, £11m is projected to be spent of which approx £3m will be on flood alleviation. The main elements of the LWWP will be undertaken during the 2nd FRMP cycle, from 2021-2026 which could entail expenditure on flood alleviation of the order of £90m- £190m. An amount of £1m per annum has been included for fees associated with the development of flood alleviation proposals.

# 7.1.7 Regional Measure 7 - Northern Ireland Water - Proposed schemes to alleviate flooding

Northern Ireland Water (NIW) is responsible for the provision of 625 million litres of clean water a day for almost 1.7 million people as well as the treatment of 134 million m<sup>3</sup> of wastewater every year. It is responsible for the following drainage assets:-

- 26,500 km of water-mains;
- 14,500 km of sewerage mains;
- 47 water treatment works and
- 918 wastewater treatment works.

During the 6 year period of the Flood Risk Management Plans, from 2015 – 21, NIW plans to undertake works to alleviate flooding related to their infrastructure, through the following three programme elements in their PC15 business plan:

**DG5** (Internal Flooding) Work Programme – these schemes are undertaken to directly address out-of-sewer internal flooding at specific properties;

**Stormwater Separation** – these schemes aim to keep rainwater out of NI Water's sewers and enhance sewer network capacity by disconnecting impermeable areas and thereby alleviating flooding across the Province. NI Water has a target of removing 190,000m<sup>2</sup> of impermeable surface by the end of the PC15 funding period (i.e. by 2020/21).

**SCAMP** - Sustainable Catchment Area Management Planning Northern Ireland (SCaMP NI) was initiated in 2013 and aims to improve the quality and reliability of the raw water received at NI Water's raw water abstraction points. The SCaMP improvements are to be achieved through sustainable catchment based solutions that focus on protecting the natural environment delivering favourable condition and habitat improvements and there can also be beneficial effects for downstream water flows (and flooding) as the project includes activities to retain groundwater in upland peat restorations.

### 7.2 Costs of implementing Flood Risk Management Plans

#### 7.2.1 General

This section gives an overview of the costs of implementing the measures to manage flood risk identified in the 20 SFRAs along with costs of Regional measures which will be undertaken throughout the Northern Ireland region.

The Floods Directive Article 7.3 requires FRMPs to take into account relevant costs. It is to be acknowledged the costs included in this section are high level and strategic in nature and represent an overall order of costs to manage flood risk. The costs in the assessment have been compiled under the broad headings of Prevention, Preparedness, and Protection.

More detailed estimates will be produced over the lifetime of these Plans as more information, particularly in relation to flood 'protection' activities, is known and Regional infrastructure plans and programmes are developed.

#### 7.2.2 Costs included in the PEDU Report 2012

The PEDU report, published in 2012, recommended "that Rivers Agency, Roads Service (now Transport NI) and NI Water work with their parent Departments to review current flood defence expenditure priorities and report to the Executive on their adequacy to meet the potential threats over the next 10 years". This 10 year period encompasses the duration of these Flood Risk Management Plans.

It was estimated that a combined figure of approximately £24 million of resource expenditure and £36 million of capital investment per year for all the Drainage Agencies, was needed to maintain drainage infrastructure and execute a programme of flood alleviation projects, to reduce flood risk. These estimates were based on plans and a broad estimate of necessary works at the time the PEDU report was compiled. The findings of this report were presented to the NI Executive in April 2013.

The measures identified in these FRMPs would require this level of investment as a minimum to reduce flood risk. These minimum estimates in PEDU did not include operational costs in relation to emergency planning and the administration of Planning Policy. Costs of other organisations, such as Local Councils, PSNI, NIFRS and Consumer Council, who play a significant role in the emergency response to flooding were also not included.

The PEDU report also included estimates of costs to accelerate implementation and the costs of undertaking 'new activities' to address issues of exceedance and infrastructure which was not part of the public network. As part of the PEDU spending review it was recognised that investment could be

increased annually (should funding be made available), to accelerate programmes of capital investment and improve maintenance of infrastructure, a critical aspect in the management of flood risk. An additional combined figure of £4 million resource expenditure and £36.5 million of capital investment, per year for all the Drainage Agencies was identified. It was also estimated, that in order to address vulnerabilities in infrastructure which was not part of the public network, approximately £12 million per year, of mainly capital investment, would be required.

Whilst the PEDU estimates do not directly read across to all the activities to implement the measures in these Plans, they provide broad indicative costs of managing flood risk in Northern Ireland.

Working through investment needs, particularly where more than one organisation is involved will require a strategic targeted approach. These Plans give the overall regional strategic approach to collectively managing flood risk. Cross-Departmental Groups will have a key role to play in facilitating appropriately targeted investment in areas of joint responsibility.

#### 7.2.2.1 Impacts of Resourcing Pressures

It should however be noted that the resourcing pressures on all Departments, particularly in terms of resource funding, will impact directly on the maintenance of critical drainage infrastructure and the risk of flooding could increase as a result.

The pace of delivery of flood alleviation schemes will be linked to levels of capital investment available and this will mean that priorities for funding will need to be kept under review and reprofiling of programmes may be necessary.

The advances made in relation to flood emergency response with co-responders outside of the Drainage Agencies, particularly PSNI, NIFRS and Local Councils could regress if they also are faced with significant resourcing pressures. The effect of any stalling or regression in progressing this measure would be magnified by the fact that public expectation will not reduce.

### 7.2.3 Costs of Regional and River Basin District Measures

#### 7.2.3.1 Costs associated with Drainage and Flood Risk Management Measures

The Department has prepared costs to be incurred by the Department and other organisational partners in relation to measures to address flooding. These cover both costs of measures within the 20 Significant Flood Risk Areas and costs associated with measures in areas outside SFRAs e.g. in Areas of Further Study or in other areas of Northern Ireland to address local flood risk issues, or more broadly associated with flood risk at a regional level.

It is not possible to relate these costs directly to those broad strategic costs provided within the PEDU but they do add additional detail to some of the elements. The related text also provides information as to which organisation will be responsible for the expenditure. The costs in the assessment have been compiled under the broad headings of Prevention, Protection and Preparedness.

Where possible, costs have been estimated for the measures to be undertaken to address flood risks within the 20 SFRAs during the first Plan cycle 2015-21. Where it has not been possible to allocate costs of measures directly against the 20 SFRAs, costs have been compiled on 'regional' basis..

Costs have also been estimated for:

- Measures which may be undertaken in the 2<sup>nd</sup> Plan cycle within the 20 SFRAs and;
- Measures to be undertaken during the first Plan cycle 2015-21, in <u>other areas</u> of flood risk which are outside the 20 SFRAs.

#### 7.2.3.2 Prevention

# Costs of Rivers Agency's liaison with planning authorities regarding new development

These are estimated running costs under the heading of 'Prevention' associated with the Department's provision of flood risk management advice to DoE Planning NI and local Councils. This advice, regarding developments and flood risk, is provided strategically during the preparation of development area plans and, in relation to individual planning applications.

Expenditure	2015-16	2016-17	2017-18	2018-19	2019-20	2020-21	TOTAL
(£k)							(£k)
Prevention	£500	£500	£500	£500	£500	£500	£3,000

#### 7.2.3.3 Protection

# Costs of measures in Rivers Agency's Capital Works Programme within the 20 significant flood risk areas during first Plan cycle

This table is a summary of costs associated with Rivers Agency's programme of Capital Works in relation to measures identified within the SFRAs during the first Plan cycle.

Expenditure (£k)	2015-16	2016-17	2017-18	2018-19	2019-20	2020-21	TOTAL (£k)
Protection	£6,005	£6,000	£4,815	£6,675	£6,025	£5,180	£34,700

## Costs associated with Rivers Agency's proposed operation of the Homeowner Flood Protection Grant Scheme

Within the first year of the Flood Risk Management Plans, the Department proposes to commence the first Grant Scheme for Property Level Flood Protection in Northern Ireland. Funding for the Scheme over the first 3 financial years spanning 2015-18, is estimated to be of the order of £960k. Costs are under the heading of 'Protection'.

Expenditure	2015-16	2016-17	2017-18	2018-19	2019-20	2020-21	TOTAL
(£k)							(£k)
Protection	£0	£480	£480	tbc	tbc	tbc	£960

# Costs associated with Stakeholder Groups formed to address the requirements of the Floods Directive

In order to implement the requirements of the Floods Directive in Northern Ireland, under Communication and Engagement (see Section 4.3), a number of groups were formed to provide opportunities for public bodies and the general public to participate in discussion and the exchange of views and information relating to the preparation of the FRMPs and related documents. Following the completion of the FRMPs, these groups will continue to meet regarding, implementation of measures in the FRMPs, development of new measures for future Plan cycles and to be informed and give views on flood-related matters. Costs associated with these groups are allocated under the 'Protection' heading since they deal predominantly with flood mitigation.

Expenditure	2015-16	2016-17	2017-18	2018-19	2019-20	2020-21	TOTAL
(£k)							(£k)
Protection	£30	£30	£30	£30	£30	£30	£180

#### **Costs associated with drainage maintenance**

These are costs associated with the routine maintenance by Rivers Agency of designated open and culverted watercourses, and by the DRD agencies of their storm drainage and road drainage systems throughout Northern Ireland. While these costs would include routine maintenance within the 20 SFRAs, much of this work is undertaken outside the 20 SFRAs. It is difficult to specifically attribute costs to SFRAs and therefore this has not been done.

Expenditure (£k)	2015-16	2016-17	2017-18	2018-19	2019-20	2020-21	TOTAL
Protection							(£k)
River	£8,000	£8,000	£8,000	£8,000	£8,000	£8,000	£48,000
Maintenance							

Rivers Agency expends approximately £8m per annum on river maintenance. DRD NI Water and Transport NI have routine maintenance responsibilities for major storm drainage and for road drainage networks throughout Northern Ireland. A cost estimate of £21m per annum has been obtained from NIW for base maintenance of both storm and foul systems; the proportion of cost attributable to storm drainage is not known and so is not included in the table above. Transport NI have not provided costs for their routine maintenance of road drainage but it thought to be substantial.

# Costs associated with drainage and flood risk management activities by DRD Transport NI

Transport NI's capital funding is allocated through the structural maintenance budget, mainly linked to resurfacing work to renew existing drainage systems. In 2015-16 year, £3.5m was allocated and for the FRMPs it has been assumed that this level of expenditure will continue for the duration of this Plan cycle. It has been assumed that a proportion of approximately 30% will be expended on upgrading of road drainage systems to reduce susceptibility to surface-water flooding. These costs are included in the FRMPs under the heading of 'Protection'.

Structural	2015-16	2016-17	2017-18	2018-19	2019-20	2020-21	TOTALS
maintenance(£k)							(£k)
Protection							
Structural	£2,500	£2,500	£2,500	£2,500	£2,500	£2,500	£15,000
Maintenance							
Upgrading	£1,000	£1,000	£1,000	£1,000	£1,000	£1,000	£6,000
TOTALS (K)	£3,500	£3,500	£3,500	£3,500	£3,500	£3,500	£21,000

## Costs associated with drainage and flood risk management activities by Northern Ireland Water

In NI Water's PC15 business plan, the following costs have been included during the first cycle of the FRMPs associated with works to address DG5 (Internal Flooding), Storm-water Separation and SCAMP (Sustainable Catchment Area Management Planning Northern Ireland). These cost estimates are under the heading of 'Protection'. It is estimated that 100% of DG5 and Stormwater Separation costs, and 3% of SCAMP costs will contribute towards the alleviation of flooding.

Element of programme (£k) Protection	2015/16	2016/17	2017/18	2018/19	2019/20	2020/21	TOTALS (£k)
DG5 (Internal Flooding)	£5,200	£5,000	£2,960	£1,960	£1,960	£1,960	£19,040
Storm-water Separation	-	£1,173	£1,000	£1,000	£1,000	£1,000	£5,173
Sustainable Catchment Area Management Planning Northern Ireland (SCaMP NI) – 3% Costs attributable to flood alleviation	£6	£6	£6	£6	£6	£6	£36
TOTALS (K)	£5,206	£6,179	£3,966	£2,966	£2,966	£2,966	£24,249

# Costs associated with drainage and flood risk management activities in the DRD 'Living with Water' Programme (LWWP)

The LWWP will be developed over the next 5 years. Estimated costs of fees for feasibility & design are included (based on the potential costs of flood alleviation elements of £90 - £190m). Essentially, alleviation works associated with LWWP may be not scheduled to commence until the final year of this FRMP cycle. Cost estimates fall under the heading of 'Protection'.

Expenditure (£k)	2015/16	2016/17	2017/18	2018/19	2019/20	2020/21	TOTALS
Protection							(£k)
Plan Development	£1,000	£1,000	£1,000	£1,000	£1,000	-	£5,000
Works	-	-	-	-	-	£3,500	£3,500
TOTALS	£1,000	£1,000	£1,000	£1,000	£1,000	£3,500	£8,500

#### 7.2.3.4 Preparedness

Costs associated with Rivers Agency's provision of Emergency Planning Expertise, Flood Warning, Informing and Awareness activities

These are estimated costs incurred under the heading of 'Preparedness' for provision of Emergency Planning and Hydrometric services. Costs include the following:-

Expenditure (£k)	2015-16	2016-17	2017-18	2018-19	2019-20	2020-21	TOTALS (£k)
Preparedness	£350	£350	£350	£350	£350	£350	£2,100
(Flood Data							
Acquisition, Warning							
& Informing)							
New Alert Stations	£215	£200	£200	£200	£200	£200	£1,215
Preparedness	£100	£100	£100	£100	£100	£100	£600
(Emergency							
Planning)							
TOTALS (K)	£665	£650	£650	£650	£650	£650	£3,915

### **Community Resilience costs**

The following are estimated costs incurred by both the Department and other organisations under the heading of 'Preparedness' associated with Community Resilience. Costs include the following:-

Expenditure (£k)	2015-16	2016-17	2017-18	2018-19	2019-20	2020-21	TOTAL (£k)
Preparedness (Regional Community Resilience Group)	£15	£15	£15	£15	£15	£15	£90
Preparedness (Community Resilience Programme – 10 existing + 20 new communities)	£40	£40	£40	£40	£40	£40	£240
TOTALS (K)	£55	£55	£55	£55	£55	£55	£330

### 7.2.3.5 Additional Protection Costs (for more detail, see Appendix J)

Costs associated with measures identified in the 20 Significant Flood Risk Areas in 2<sup>nd</sup> Plan Cycle.

Expenditure	2021-22	2022-23	2023-24	2024-25	2025-26	2026-27	TOTAL
(£k)							(£k)
Protection							
	£400	£2,600	£1,800	-	-	-	£4,800

Costs associated with measures in other areas outside SFRAs in 1st Plan Cycle.

Expenditure (£k) Protection	2015-16	2016-17	2017-18	2018-19	2019-20	2020-21	TOTAL (£k)
	£1,075	£1,500	£1,935	£900	£1,350	£2,520	£9,280

Regional Measures Cost Summary							
	2015-16	2016-17	2017-18	2018-19	2019-20	2020-21	Total (k)
Prevention							
Rivers Agency - PAU	£500	£500	£500	£500	£500	£500	£3,000
Protection							
Rivers Agency - Flood Alleviation Schemes	£6,005	£6,000	£4,815	£6,675	£6,025	£5,180	
Rivers Agency - Homeowner Flood Protection Grant Scheme	£10	£480	£480	TBC	TBC	TBC	
Rivers Agency - Stakeholder Groups	£30	£30	£30	£30	£30	£30	
Rivers Agency - Maintenance	£8,000	£8,000	£8,000	£8,000	£8,000	£8,000	£137,599
Transport NI - Structural Maintenance	£2,500	£2,500	£2,500	£2,500	£2,500	£2,500	
Transport NI - Upgrading	£1,000	£1,000	£1,000	£1,000	£1,000	£1,000	
NI Water - DG5 (Internal Flooding)	£5,200	£5,000	£2,960	£1,960	£1,960	£1,960	
NI Water - Storm-water Separation	-	£1,173	£1,000	£1,000	£1,000	£1,000	
NI Water- Sustainable Catchment Area Management Planning Northern Ireland (SCaMP NI) – 3% Costs attributable to flood alleviation	£6	£6	£6	£6	£6	£6	
DRD (LWWP) - Plan Development	£1,000	£1,000	£1,000	£1,000	£1,000	_	
DRD (LWWP) - Protection (Works)	_	_	_	_	_	£3,500	
Preparedness							
Rivers Agency - Warning & Informing	£665	£650	£650	£650	£650	£650	£4,245
Rivers Agency - Community Resilience	£55	£55	£55	£55	£55	£55	24,240
Total Per Year (k)	£24,971	£26,394	£22,996	£23,376	£22,726	£24,381	£144,844
Cost of measures in Significant Flood Risk Areas in the Next Plan Cycle							
	2012-22	2022-23	2023-24	2024-25	2025-26	2026-27	Total (k)
Protection							
Rivers Agency - Flood Alleviation Schemes	£400	£2,600	£1,800	-	-	-	£4,800
Cost of Measures outside the Significant Flood Risk Areas							
	2015-16	2016-17	2017-18	2018-19	2019-20	2020-21	Total (k)
Protection  Pivers Agency Flood Alleviation Schemes	04	04	04	0000	04.6==	00	00.000
Rivers Agency - Flood Alleviation Schemes	£1,075	£1,500	£1,935	£900	£1,350	£2,520	£9,280

# **Section 8**

This Section details the monitoring and review arrangements for the implementation of these FRMPs.

### 8.1 Monitoring

Progress on the implementation of these FRMPs will be reported on an annual basis to the European Commission (EC) through the normal reporting processes. Any reports presented to the EC will be made publicly available by publication on the Department's website.

### 8.2 Reviewing

The EU Floods Directive requires that the FRMPs are reviewed on a 6 year cycle. The time line of the next (2<sup>nd</sup>) cycle is:-

- Further Preliminary Flood Risk Assessment 22 December 2018
- Flood Hazard and Risk Maps update 22 December 2019
- The Flood Risk Management Plans update 22 December 2021

The Significant Flood Risk Areas identified during the first Planning cycle were based on the coarse Strategic Flood Map information. They are already under review due to the availability of the detailed Flood Hazard and Risk Maps produced in 2014. Further reviews of the SFRAs will be ongoing as new and updated information, such as recent flood history and changes in levels of protection, becomes available.

Regular reviewing and updating of the flood maps is an ongoing process. This will include the validation of existing mapping information and updating the maps based on new hydrometric information, tide level data, historical flood events and climate change factors. Based on new information, the effectiveness of existing defences and the likelihood of overtopping for predicted design events will also be reviewed.

# Section 9

#### 9.1 Next Steps

The next step is to commence the Flood Risk Management Planning cycle over again beginning with the 2<sup>nd</sup> Preliminary Flood Risk Assessment to be undertaken by 22 December 2018.

#### 9.2 Conclusion

These FRMPs will seek to build on past successes and provide a more coordinated approach to managing flood risk at the River Basin District level.

Using the Flood Hazard and Risk Maps it is now possible to identify, not only historical flooding, but also future flooding which can be predicted with more accuracy. This has facilitated the development of a range of measures to mitigate flooding in the Significant Flood Risk Areas. Rivers Agency will continue to build on relationships with others with a role in flood risk management. The forming of inter-departmental groups on flood risk management, such as the Flood Investment and Planning Group, (FIPG) and the Strategic Drainage Infrastructure Programme Board means that roles and responsibilities can be agreed, as well as funding arrangements and approaches to joint solutions and responses. There have been significant developments in improving collaboration between agencies and other organisations in relation to flooding emergency response, and this is welcome. The amalgamation of the agencies with drainage and flood risk management responsibilities into the new Department for Infrastructure will assist in this collaborative process. The recent changes in Planning and the new 2-tier Planning process will also play a key role in managing development and flood risk. Development of the Living with Water Programme will unfold during this Plan cycle and will highlight the capital investment needs particularly in Belfast to deliver not only flood risk objectives but also an improved water and economic environment.

These FRMPs will now be recognised as being a key source of information in taking forward the business of flood risk management in Northern Ireland and driving the activities necessary to manage the risk. It will also help provide focus in bidding for resources and setting targets.

During the 6 year life of these Plans our knowledge and understanding of flood risk will continue to change and improve as new information emerges and new technologies are embraced. This will inform the development and delivery of the associates measures and objectives of these FRMPs and will help us to start to repeat the process towards the delivery of the 2nd 6 year cycle of Flood Risk Management Plans by 2027.

# **Appendices**

### **Appendix A**

# List of consultees

#### General

Association of British Insurers
Ballinderry Fish Hatchery
Bann Systems Ltd

Bann Systems Ltd

Belfast City Centre Management Belfast Harbours Commission Canoe Association of NI

Chartered Institution of Water and Environmental

Management(CIWEM)

Coleraine Harbour Commissioners Council for Nature Conservation and the

Countryside

Countryside Alliance DCAL Inland Fisheries

DOE NI Ireland Environment Agency

Drainage Council DRD Water Policy Unit DSD Weir Manager

Federation of Lough Neagh and Lough Beg

Wildfowlers Engineers Ireland Freshwater Taskforce GMB (Trade Union)

**HSENI** 

Inland Waterways Association Institution of Civil Engineers

Invest NI

Irish Amateur Rowing Union

Irish Water Ski and Wakeboard Association

Kilrea Angling Club Lands Tribunal

Lough Neagh Fisheries Co-operative Society

Lough Neagh Rescue

Lough Neagh Sand Traders Association

Loughs Agency Met Office National Trust

NI Authority for Utility Regulation

NI Chamber of Trade NI Environment Link NI Fire and Rescue NI Tourist Board NIPSA Trade Union

Northern Ireland Agriculture Producers

Association

Northern Ireland Housing Executive

Northern Ireland Water

**OFMDFM Civil Contingencies Policy** 

**PSNI** 

Public Health Agency

River Bann and Lough Neagh Association

**Royal Yacht Association** 

**RSPB** 

Rural Development Council

Rural Support

Shaftesbury Estate of Lough Neagh

Sports Council NI

Strangford Lough Wildfowlers and Conservation

Association

The Honourable The Irish Society

Ulster Angling Federation

Ulster Coarse Fishing Federation

Ulster Farmers Union Ulster Wildlife Trust Waterways Ireland World Wildlife Trust

#### **OFMDFM GUIDANCE**

**Belfast Solicitors Association** 

CBI

Citizens Advice Bureau
Civil Law Reform Division
Departmental Library

District Judge (Magistrates Court)

**Equality Commission** 

Federation of Small Businesses General Consumer Council

**HM Council of County Court Judges** 

**Human Rights Commission** 

Law Centre Law Society

Legal Deposit Libraries National Library of Ireland

NI Chamber of Commerce and Industry

NI Council for Voluntary Action

NI Court Service (2)

NI Local Government Association Northern Ireland Law Commission Northern Ireland Ombudsman Northern Ireland Publications Resource (NIPR).

Queen's University, School of Law University of Ulster, School of Law

The British Library.

The Executive Council of the Inn of Court of NI The Library, Queen's University Belfast.

TSO Bibliographic Department.

Food Standards Agency NIC/ICTU (Trade Union)

Society of Local Authority Chief Executives

HM Revenue & Customs Ministry of Defence

Northern Ireland Judicial Appointments

Commission

Catholic Bishops of Northern Ireland Community Relations Council

Participation and the Practice of Rights Project

#### **District Councils (26)**

#### **NI Executive**

OFMDFM

Dept of Social Development

Dept of Enterprise Trade and Investment

Dept of Education

Dept of Regional Development

Dept of Employment and Learning

Dept of Environment

Dept of Health, Public Safety and Social Services

Dept of Agriculture and Rural Development

Dept of Culture, Arts & Leisure

Dept of Finance and Personnel

Dept of Justice

The Speaker of the Assembly Assembly Departmental Committee

Assembly Business Office

Members of the Northern Ireland Assembly

Assembly Bill Office

Northern Ireland Assembly Library Office of the Legislative Counsel Northern Ireland Affairs Committee

Northern Ireland Office

Central Management Unit (CMU) Legislative Programme Secretariat Machinery of Government Division

All Political Parties in NI Assembly
All Political Parties not represented in NI Assembly
All Northern Ireland MPs and MEPs who are not MLAs
All Political Parties Spokespersons
All MLAs

Section 75 Groups
Floods Directive Steering Group Members
Local Flood Forum Members

# **Appendix B**

	Changes to draft FRMP & SEA arising from the Public Consultation Exercise			
	Issue Raised	Change to FRMP		
1	It is unclear from the stated Plan objectives regarding the reduction of economic losses if this includes the cost of flood damage to infrastructure.	Plan objectives revised to make it clear the cost of flood damage to infrastructure is included in the objective to reduce economic losses.		
2	The Plans do not reflect the recently introduced changes to the development planning system in Northern Ireland	Plan substantively revised to reflect the fundamental reforms to the planning system which were introduced on 1 April 2015. The new two-tier planning system saw the vast majority of the planning functions (including individual applications and Local Development Plans)transfer from DOE to the 11 Councils with DoE retaining responsibility for planning legislation, oversight and guidance, regional planning policy and regionally significant applications.		
3	Lack of clarity around the purpose of Sustainable Drainage Infrastructure Programme, the Strategic Investment Infrastructure Programme and the Flood Investment Planning Group and the linkages.	Plan revised to ensure that the linkages between the various flood management groups and programmes are more clearly defined.		
3	The Plan does not contain adequate reference to the use of SuDS.	Plan revised to clearly describe the current position with SuDS and outline the ongoing work to promote and support their wider use.		
4	It was suggested that the Plan would benefit from the inclusion of a single table that summarises the key flood risk data and mitigation measures proposed for each of the SFRA.	Plan includes an Appendix within each plan that contains a summary table as suggested.		
5.	Para 2.3.1. on Page 11 of draft Plan incorrectly states that Natural Flood Management is 'key feature' of the Directive.	The Floods Directive does not state that <i>'Promoting the use of natural measures'</i> should be a <i>'key feature'</i> of the Flood Risk Management Plans (FRMPs). The actual wording in Article 7.3. of the Floods Directive (which is reflected in the NI Regulations) is that <i>'Flood Risk Management Plans shall address all aspects of flood risk management</i>		

	Changes to draft FRMP & SEA arising from the Public Consultation Exercise			
	Issue Raised	Change to FRMP		
		focusing on prevention, protection and preparedness and may include the promotion of sustainable land practices, improvement of water retention as well as the controlled flooding of certain areas in the case of a flood event.' As there is no specific reference to, or requirement to promote natural flood management. This misleading statement on page 11 has been revised to reflect the actual requirements of the Directive.		
6.	Plan does not contain enough detail in regard to Natural Flood Management (NFM).	Plan updated to include details of the current position in relation to potential contribution that NFM measures could make within the sustainable catchment based approach to flood risk management.		
7.	Plan refers to role of the Local Government Emergency Management Group which apparently no longer exists.	Plan revised to ensure that it accurately reflects the current position in relation to Government's emergency planning structures and any changes that flow from the ongoing review of the local government civil contingencies arrangements.		
8.	Plan infers that work to develop community emergency plans relates only to warning and informing. This description is insufficient and doesn't adequately reflect other important aspects this work including education and awareness.	Plan revised to ensure that all of the important elements and benefits of community emergency planning are more fully described within the Plan.		
9.	Plan does not contain sufficient detail or commitments in relation to flood warning and informing.	Plan revised to include commitments in relation to publishing contemporaneous water-level data on Rivers Agency's website and exploring options for extending text alert services to additional at risk communities where appropriate.		
10.	Public should be able to access capital works and flood study programmes so that they can have some appreciation of the time it takes to develop and implement solutions and the prioritisation	Revise Plan to commit to the publication of Rivers Agency's Capital Works and Flood Study Programmes on the website. Text inserted to describe how projects are developed and prioritised and a web-link to the Programmes provided.		

	Changes to draft FRMP & SEA arising from the Public Consultation Exercise				
	Issue Raised	Change to FRMP			
	process.				
11.	Plan should identify and explain the rational for the 49 Areas for Further Study.	Plan changed to identify the locations of the 49 Areas for Further Study (AFS) and explain how they were selected and have been modelled and mapped to the same standards as the SFRA. Plans commit to reassess the level of risk within these areas on the basis of the new mapping and, where it can be justified and resources permit, flood studies will be undertaken to determine if flood mitigation measures (including flood defences) are appropriate. Where appropriate, some AFS may be elevated to SFRA status in the next plan cycle.			
12.	Due to the time that has lapsed since the publication of the draft Plan, it doesn't reflect fully reflect the progress of the Connswater Community Greenway Project. The benefits of the scheme and in particular the reduction in flood risk to residential housing should be more explicit.	Plan details in respect of the ongoing Connswater Community Greenway Project have been revised to reflect progress at the time of its publication and the planned outcomes/benefits more clearly described.			
13.	Due to the time that has lapsed since the publication of the draft Plan, it does not record details of flooding that occurred in 2014/15	Plan updated to include details of any significant flooding that occurred in 2014/15			
14.	Plan does not make it clear that the Lagan Weir was not constructed as a flood control structure.	Plan revised to describe the reason for the construction of the Lagan Weir and highlight the limited role that it plays in reducing fluvial flooding through its current operating regime.			
15.	Difficult to navigate document without page numbers	Insert page numbers – review and update index			
16.	Plan doesn't make it clear if and when, the Homeowner Flood Protection Grant Scheme will be introduced and the level of funding that will be	Provide greater detail on Grant Scheme, date it will be introduced, funding levels and annual targets.			

	Changes to draft FRMP & SEA arising from the Public Consultation Exercise			
	Issue Raised Change to FRMP			
	available.			
	STRATEGIC ENVIRONMENTAL ASSESSMENT COMMENTS AND REVISIONS			
17.	Table 5 in Clause 4.2 does not list the significant sources of information on baseline fishery data (i.e. DCAL, Loughs Agency and AFBI)	Table 5 updated to identify significant sources for baseline fishery data.		
18.	The pages which relate to the Republic of Ireland are blank	Information for ROI is included in SEA.		

# **Appendix C**

# **Department of Agriculture and Rural Development**

# **Equality** and **Human Rights**Screening Template

December 2014

DARD Equality and Human Rights



# **Screening Template**

DARD has a statutory duty to screen. This includes our strategies and plans, policies, legislative developments; and new ways of working such as – the introduction, change or end of an existing service, grant funding arrangement or facility. This screening template is designed to help business areas consider the likely equality and human rights impacts of their proposed decisions on different groups of customers, service users, staff and visitors.

Before carrying out an equality screening exercise it is important that you have received the necessary training first. To find out about the training needed, contact - <a href="mailto:equalitybranch@dardni.gov.uk">equalitybranch@dardni.gov.uk</a>. All screening exercises must be supported by evidence and cleared at Grade 3 level.

The accompanying <u>Screening Guidance</u> note provides straightforward advice on how to carry out equality screening exercises. Detailed information about the Section 75 equality duties and what they mean in practice is available on the Equality Commission's website.

The screening template has 4 sections to complete. These are:

- **Section A** asks you to provide details about the policy / decision that is being screened.
- **Section B** has 4 key questions that require you to outline the likely impacts on equality groups, and all supporting evidence.
- **Section C** has 4 key questions in relation to obligations under the Disability Discrimination Order and the Human Rights Act.
- **Section D** is the formal record of the screening decision.

<sup>&</sup>lt;sup>1</sup> ECNI 'Section 75 of the NI Act 1998: A Guide for Public Authorities' April 2010. www.equalityni.org

### **Section A**

#### Details about the policy / decision to be screened

**Title of policy / decision to be screened:-** Draft Flood Risk Management Plans

These policy proposals will help meet the Programme for Government, Priority3: Protecting our People, Environment and Creating Safer Communities by contributing to the Floods

Directive building block supporting this priority.

#### Brief description of policy / decision to be screened:-

The Draft Flood Risk Management Plans are part of the process towards the implementation of the European Directive on the Assessment and Management of Flood Risks (2007/60/EC). The Draft Plans apply only to areas within NI that have been identified as being at significant flood risk. The Draft Plans set objectives for the purpose of managing flood risk and then identify a range of measures/actions that can be taken to achieve these objectives.

#### Aims and objectives of the policy / decision to be screened:-

The Draft Plans objectives are aimed at reducing the risk to human health, the environment, cultural heritage and economic activity. The Draft Plans measures fall into 3 main headings, Flood Prevention through the implementation of appropriate land use planning policies; Flood Protection by structural and non-structural measures and Flood Preparedness through flood forecasting, flood warning and emergency response procedures. Coordination with the Water Framework Directive and engagement with interested parties and the public is also a requirement of the Directive.



# Are there linkages to other NI Departments / NDPBs?

Yes. There are a number of other NI Departments and public bodies that have flood risk management interests and responsibilities. These include DRD – NI Water, Transport NI; DOE – Northern Ireland Environment Agency, Planning NI; DHSSPS – Blue Light Services, OFMDFM – Civil Contingencies Planning and Local Councils.

Thoughout the implementation of the Directive, these bodies have attended informal stakeholder group meetings with their views/information reflected in the Draft plans proposals.

# **Section B**

1. What is the likely impact on <u>equality of opportunity</u> for those affected by this policy, for each of the Section 75 equality categories? What is the level of impact?

Section 75 category	Details of likely impact	Level of impact? Minor/Major/None
Religious belief	Flooding is indiscriminate. The plans provide flood mitigation measures to predicted flooding from the 4 main sources of flooding, rivers, seas, surface water and reservoirs. The measures undertaken will reduce the flood risk to people and property, irrespective of the Section 75 category, living or working in the flooded area. The plans therefore do not make any distinction between the different Groups.	None
Political opinion	As above	None
Racial group	As above	None
Age	As above	None
Marital status	As above	None
Sexual	As above	None
orientation		
Men and women	As above	None
generally		
Disability	As above	None
Dependants	As above	None

2. Are there opportunities to better promote <u>equality of opportunity</u> for people within the Section 75 equalities categories?

Section 75	If Yes, provide details	If No, provide
category		reasons
Religious belief		There is no opportunity in the Draft Plans proposals to better promote equality of opportunity.
Political opinion		As above

Racial group	As above
Age	As above
Marital status	As above
Sexual	As above
orientation	
Men and	As above
women	
generally	
Disability	As above
Dependants	As above

3. To what extent is the policy likely to impact on good relations between people of different religious belief, political opinion or racial group? What is the level of impact?

Good relations	Likely impact?	Level of impact?
category		Minor/Major/None
Religious	None	None
belief		
Political	As above	As above
opinion		
Racial group	As above	As above

4. Are there opportunities to better promote good relations between people of different religious belief, political opinion or racial group?

Good relations	If Yes, provide details	If No, provide
category		reasons
Religious belief	The plans may have a positive impact on good relations through the reduction in flooding by recommending flood protection measures and the opportunity for people to work together through community engagement and planning to manage the threat of flooding.	
Political opinion	As above	
Racial group	As above	

#### Available evidence

What evidence / information (both qualitative and quantitative) have you gathered to inform this policy? Set out all evidence below along with details of the different groups you have met and / or consulted with to help inform your screening assessment.

Section 75 category	Details of evidence / information and engagement
Religious belief	None. The Plan measures are applied to all people and properties at flood risk and take no account of any or all of the Section 75 Groups.
Political	As above
opinion	
Racial group	As above
Age	As above
Marital status	As above
Sexual orientation	As above
Men & women generally	As above
Disability	As above
Dependants	As above

#### No evidence held? Outline how you will obtain it:

The Draft Plan proposals and this initial screening document will be subject to the public consultation process. All Section 75 groups will have the opportunity to make comment and to influence the proposed measures outlined. The consultation will be take place over a 6 month period in the first half of 2015.

# **Section C**

DARD also has legislative obligations to meet under the <u>Disability</u> <u>Discrimination Order</u> and <u>Human Rights Act</u> (insert links) Questions 5 -9 relate to these two areas.

#### **Consideration of Disability Duties**

5. Does this proposed policy / decision provide an opportunity for DARD to better **promote positive attitudes** towards disabled people?

#### Explain your assessment in full Yes

The measures on preparedness in regard to flood resilience to property and emergency access and egress will give designers and community planners the opportunity to consider suitable arrangements for disabled people.

The policy should indirectly increase the safety of all Section 75 Groups including disabled people.

6. Does this proposed policy / decision provide an opportunity to actively **increase the participation** by disabled people in public life?

#### Explain your assessment in full Yes

The plans measures when implemented should give disabled people the opportunity to participate in community engagement and contribute to local emergency flood plans and resilient construction measures. The policy should increase the safety of all Section 75 Groups.

#### **Consideration of Human Rights**

7. The Human Rights Act (HRA) 1998 brings the European Convention on Human Rights (ECHR) into UK law and it applies in N Ireland. Indicate below (place an X in the appropriate box) any potential adverse impacts that the policy / decision may have in relation to human rights issues.

Right to Life	Article 2	
Prohibition of torture, inhuman or degrading treatment	Article 3	
Prohibition of slavery and forced labour	Article 4	
Right to liberty and security	Article 5	
Right to a fair and public trial	Article 6	
Right to no punishment without law	Article 7	
Right to respect for private and family life, home and correspondence	Article 8	
Right to freedom of thought, conscience and religion	Article 9	
Right to freedom of expression	Article 10	
Right to freedom of peaceful assembly and association	Article 11	
Right to marry and to found a family	Article 12	
The prohibition of discrimination	Article 14	
Protection of property and enjoyment of possessions	Protocol 1 Article 1	
Right to education	Protocol 1 Article 2	

Righ	t to free and secret elections	Protocol 1 Article 3	
Con	sideration of Human Rights (cont)		
8. I	Please explain any adverse impacts on human righ	nts that you have	
i	dentified.		
None	e		

# 9. Please indicate any ways which you consider the policy positively promotes human rights

The plan positively promotes human rights. Protocal1, Article 1 and Article2; Protection of property and the enjoyment of possessions and the Right to Life will be enhanced through the reduction in the flooding impact. Implementation of the Draft Plans will ultimately protect people and property from the risk of flooding through Prevention, Protection and Preparedness measures.

# **Monitoring Arrangements**

Section 75 places a requirement on DARD to have equality monitoring arrangements in place in order to assess the impact of policies and services etc; and to help identify barriers to fair participation and to better promote equality of opportunity.

Outline what data you will collect in the future in order to monitor the impact of this policy / decision on equality, good relations and disability duties.

Equality	Good Relations	Disability Duties			
No specific data will be collected	No specific data will be collected	No specific data will be collected			

# **Section D**

# **Formal Record of Screening Decision**

Title of Proposed Policy / Decision being screened – Floods Directive Draft Flood							
Risk Mar	Risk Management Plans.						
I can co	nfirm that the proposed policy / decision has been screened for -						
	equality of opportunity and good relations						
	disabilities duties; and						
	human rights issues						
On the b	pasis of the answers to the screening questions, I recommend						
that this	policy / decision is –						
*place an X in	n the appropriate box below						
	*Screened In - Necessary to conduct a full EQIA						
	*Screened Out - No EQIA necessary (no impacts)						
	The Draft Flood Risk Management Plans identify a range of measures,						
	namely Prevention, Protection and Preparedness that aim to remove or						
	reduce the impact of flooding to people and property. All these measures						
	would be considered as having a positive effect on people and are applied						
	indiscriminatingly to all areas that are at significant flood risk across NI, and						
irrespective of what Section 75 equality group that people belong to.							
	* Screened Out - Mitigating Actions (minor impacts)						

#### Formal Record of Screening Decision (cont)

#### Screening assessment completed by (Staff Officer level or above) -

Name: Alan Reddick Grade: 7

Date: 24<sup>th</sup> November 14

Branch: Rivers Agency

Signature:

Screening decision approved by (must be Grade 3 or above) -

Name: Gerry Lavery Grade: 3

Date: 25 November 2014

Branch: Central Services Group

Alan Reddick.

Signature: please insert a scanned image of your signature below

Please save the <u>final version</u> of the completed screening form in the TRIM container below as soon as possible after completion and forward the TRIM link to Equality Branch at <u>equalitybranch@dardni.gov.uk</u>. The screening form will be placed on the DARD website and a link provided to the Department's Section 75 consultees.



Strategic Management DARD - Equality Promotion & Implementation - Equality Schemes - Equality Screening of Departmental Policies.tr5

For more information about equality screening, go to http://dardintranet/coord\_intranet/EqualityBranch/index.shtml

Or contact -

DARD Equality Branch
Room 509
Dundonald House
Upper Newtownards Road
Belfast BT4 3SB
Telephone 028 9052 4435
Textphone 028 9052 4420

equalitybranch@dardni.gov.uk.



AN ROINN

Talmhaíochta agus Forbartha Tuaithe

MĀNNYSTRIE O

Fairms an Kintra Fordèrin

### **Appendix D**

#### Flood Warning and Informing initiatives for Northern Ireland

Flood warning and informing activities suitable for Northern Ireland commenced in 2013. Northern Ireland does not have a flood forecasting centre, unlike the rest of the UK. The reason for this is that catchments here are smaller and any warning time would be much shorter. This would greatly reduce the benefit of such a centre in Northern Ireland. However there are improvements in this area that have been made.

Flood Warning and Informing provision suitable for Northern Ireland is being progressed via 4 stage strategy summarised as follows:-

- I. Formal engagement with the Met Office in a 'partnering' approach to better inform the impact assessment of National Severe Weather Warnings for heavy rainfall.
  - An MOU between Rivers Agency and Met Office has been established. This MOU allows for contact between the Met Office and Rivers Agency at the consideration stage of a severe weather warning for heavy rainfall. Consideration is given to river levels and ground saturation conditions which enables a better assessment of the potential flood impacts of a significant rainfall event and informs the level and detail of the heavy rain warning. This allows communities and responders to tailor their responses.
- II. <u>Ensuring adequate 'Informing' in relation to flood risk to enable responders and the public to be</u> effective in dealing with flooding.

In order to ensure that the 'Informing' aspect of this initiative is delivered effectively, a standardised, regional strategy is necessary. This involves input from a wide range of public and voluntary sector organisations and, to this end, the Regional Community Resilience Group (RCRG) has been formed. This Group is co-chaired by Local Government and Rivers Agency. Detail on the work of the RCRG is found in Appendix E.

Through the auspices of the RCRG, work is now complete in relation to:-

- Identification of communities, using pre- agreed criteria, to be initially engaged in relation to flood warning and informing;
- Preparation of standard community resilience plans and household pack templates;
- Agreement on information to be communicated e.g. sharing of weather warning and river level information, assistance in relation to Individual Property Protection initiatives, and education on the limitations of any flood warning capability, response provision and infrastructure capacity.

III. <u>Public dissemination of water level information. This includes the use of River level text warnings,</u> where these are likely to be beneficial.

Following the successful pilot with community groups, the third stage will be to provide flood alert station and gauging station data as close to real time as possible on the Rivers Agency website.

#### IV. Review and Development

Stage 4 will involve a review of progress and the effectiveness of the 3 previous stages and will also consider the need for further refinement, taking into account national advances in this area and feedback from community groups and the wider public.

These staged improvements will be of benefit mainly in terms of <u>river</u> flood warning and informing to both responders and the public. The limitations of any flood warning needs to be recognised. Effective warning for heavy thundery downpours, which often result in surface water flooding, is not yet possible.

### **Appendix E**

# Regional Community Resilience Group and Outline of Group Activities

Despite the improvements made in developing emergency plans and in providing improved levels of response during significant flood events, because of finite resources, the emergency response of Government and the emergency services can become over-stretched. This means that not all calls for assistance during a major flood event may be responded to in a timely manner. With this in mind it is important that households and communities, that are subject to known flood risk, are better prepared to deal with flooding.

To facilitate this, a pilot Regional Community Resilience project was carried out during 2014 to engage with flood risk communities to help them be better prepared for flooding. A review of the pilot project was carried out by the Consumer Council and Red Cross which recommended that the work of the RCRG to should continue. The RCRG is preparing to engage with a further 6 of the communities identified in Appendix I during 2016, and the Group plans to engage with the remaining communities on the list over the period of the Flood Risk Management Plans. This Community Resilience work is not Government withdrawing from any undertaking to respond in emergencies but an additional layer of support to ensure Government Departments and the public work together to reduce the overall impacts of flooding.

The detail of preparedness actions including flood warning and informing activities planned from a regional perspective are in Appendix D.

#### **Regional Community Resilience Group**

The Regional Community Resilience Group (RCRG) was formed in January 2013 under the Joint Chairmanship of Rivers Agency and Local Government to bring partner organisations together to develop a Community Resilience Delivery Programme across the region. The membership of the Group includes Rivers Agency and Sub Regional Civil Emergency Preparedness Group (SCEP) (Joint Chairs); Belfast City Council; the four district council groupings responsible for civil contingencies matters at a sub-regional level (EPCOs); Belfast Resilience; PSNI; NIFRS; NI Water; the Met Office; Transport NI; Red Cross, the Consumer Council, MoD and NIE.

The purpose of the RCRG is to work on a multi-agency basis to facilitate consistent, prioritised and focussed planning and preparation for community response and recovery activities that will help pre-identified

communities deal with emergency incidents. The Group has adopted flood risk as the initial topic on which to engage communities but will look to address a broader range of risks as their work develops.

Experience shows that the benefits of this type of initiative are to help individuals and communities to be better prepared and more self-reliant during emergencies. In that context, enhanced community resilience has the potential to contribute significantly to the overall effectiveness of the response and to wider resilience to the impacts of civil emergencies.

A four stage Community Engagement Plan has been developed with the objectives of:-

- o explaining the potential and limitations of Community Resilience to communities;
- raising awareness in communities on available information such as Met Office warnings or watercourse level text alerting and the facilitation of self-help initiatives.
- o reviewing and validating all elements of the community engagement activities.

### **Appendix F**

# Reservoirs Bill - Background and Legislative Development

#### **Background**

- 1. The Floods Directive requires member states to identify, manage and assess potential flood risks. The resulting preliminary flood risk assessment for Northern Ireland estimated that 66,000 people would be at risk from total dam failure of the 156 impounding reservoirs capable of holding 10,000m<sup>3</sup> or more of water. The number of reservoirs has since been revised downwards to 132.
- 2. The Northern Ireland Executive at its meeting on 11 November 2011 agreed that the Minister for the Department of Agriculture and Rural Development should bring forward primary legislation to regulate reservoir safety in Northern Ireland. This primary legislation completed the Northern Ireland Assembly legislative process on 24<sup>th</sup> June 2015, received Royal Assent one month later on 24<sup>th</sup> July, and is known as the Reservoirs Act (Northern Ireland) 2015.

#### **Reservoirs Bill - Main Components**

3. The main components of the Reservoirs Act are as follows:

#### Controlled Reservoirs

The Act will introduce the term 'controlled reservoirs'. The definition of a 'controlled reservoir' will include structures or areas designed or used for collecting and storing water, artificial or partly artificial lakes, or other artificial areas which are capable of holding 10,000 cubic metres or more of water above the natural level of any part of the surrounding land.

#### Reservoir Managers

Responsibility for managing or operating a controlled reservoir will be placed on persons or organisations referred to as 'the reservoir manager'. Controlled reservoirs may be managed by one or more reservoir managers.

#### Registration

Reservoir managers will be required to register a controlled reservoir with the Department. The Department will maintain this register and make it available for public inspection. The register will include the name and location of the reservoir, its maximum capacity, the name and address of the reservoir manager as well as copies of any reports or certificates relating to the reservoir.

#### > Reservoir Designation

The Department will be required to give a controlled reservoir a designation as soon as reasonably practicable after the reservoir is registered. The Department will also be required to undertake a periodic re-assessment of the reservoir's designation. Controlled reservoirs will be designated as High Consequence, Medium Consequence, or Low Consequence depending on the impact that an uncontrolled release of water from the reservoir would have on people, economic activity, the environment, or cultural heritage.

#### > Reservoir Supervision

The Act provides for controlled reservoirs that are designated as either High or Medium Consequence to be supervised by a reservoirs engineer. The engineer will be required to give the reservoir manager an annual written statement of the steps that they have taken together with any measure taken by the reservoir manager, in the interests of safety.

#### > Reservoir Inspection

A High Consequence reservoir will be inspected within one year of the date on which its designation takes effect and every 10 years thereafter unless an earlier inspection is recommended by a supervising or inspecting engineer.

A Medium Consequence reservoir will be inspected within one year of the date on which its designation takes effect. Further inspections will only take place if recommended by the supervising or inspecting engineer.

Inspection of reservoirs designated as Low Consequence is not required.

#### Reservoir Construction

The construction or alteration of controlled reservoirs will be regulated by a requirement on the reservoir manager to appoint a construction engineer to supervise any works carried out on a controlled reservoir and by imposing a system of reporting and certification in respect of the works. This will apply to all controlled reservoirs regardless of their reservoir designation.

#### Incident Reporting

The Department will make provision in regulations for reporting incidents which may affect the safety of controlled reservoirs. The Act provides an indicative list of the contents of the Incident Report.

#### Flood Plans

The Department will make provision in regulations for the preparation of flood plans for controlled reservoirs. These plans will set out the action which the reservoir manager will take to

control or mitigate the effects of flooding likely to result from any escape of water from the reservoir. The Act provides an indicative list of the contents of Flood Plans.

#### Emergency Powers

The Act contains provision that allows the Department to take emergency action to protect people or property against an escape of water from a controlled reservoir that may cause harm. When required the Department will commission a reservoirs engineer to make recommendations regarding actions to be taken and to supervise the required works.

#### Stop Notices

The Act contains provision that allows the Department, by regulations, to permit the serving of a stop notice on a reservoir manager. A stop notice is a notice prohibiting the carrying on of an activity, or permitting the carrying on of an activity by another until such steps as specified in the notice have been taken. The Act lists the conditions the Department must meet before exercising its power under the regulations.

#### Powers of Entry

The Act contains provision that allows the Department to authorise any person to enter land for the purposes of carrying out its functions under the legislation.

# **Appendix G**

# **Civil Contingencies Multi-Agency Preparedness Structures** with a role in Flooding Emergencies

The Civil Contingencies Group (NI) is the principal strategic emergency preparedness group for the public sector and provides strategic leadership in relation to civil contingencies policy and strategy on cross cutting issues on a multi-agency basis.

The Group has a corporate governance function, identifying and agreeing civil contingencies priorities for action.

In addition there are five Sub-Regional Civil Emergency Preparedness Groups (EPGs). These multi-agency groups agree a joint approach to emergency preparedness and response for their respective areas.

Taken together these groups consider a wide range of civil contingencies issues including flooding.

When necessary, the EPGs will cooperate with neighboring emergency planners in the Republic of Ireland in preparing for and responding to emergencies of a cross-border nature.

# **Appendix H**

Flood Risk Management Plans – Objectives and Measures Template

Objectives	Objectives Activities	Measures	Measures Type	Measures Activities
Economic	Reduce economic damages to properties.     Reduce economic costs on business caused by the disruption to essential		Keep new development outside Flood Risk Areas.	Try to ensure that new zonings are located outside flood risk areas. Try to ensure that individual applications are located outside flood risk areas.
	<ul> <li>infrastructure and services.</li> <li>Optimise economic return on Flood Risk Management investment.</li> </ul>	Flood Prevention	Ensure new development within Flood Risk Areas is suitably constructed.	<ul> <li>In accordance with PPS 15 try to ensure that any development which is located "by exception" in flood risk areas is appropriately built with flood resistance/resilience measures.</li> <li>All proposed development applications are accompanied by a Flood Risk or Drainage Assessment.</li> </ul>
Activity			Surface Water Management.	Promote the application of SuDS to all new developments.
			Maintenance of the Existing Drainage and Flood Defence Network.	<ul> <li>Continue to inspect and maintain designated watercourse grilles as appropriate and as funding allows.</li> <li>Continue to regularly inspect the condition of all drainage and Flood Defence Assets.</li> <li>Continue to implement a prioritised programme of works for the maintenance of all Drainage and Flood Defence Assets.</li> <li>Continue to implement a prioritised programme of works for the maintenance of public sewers schemes.</li> </ul>
Human Health and Social	Reduce the risk to life.     Raise awareness of the consequences of flood risk.     Reduce risk to health and wellbeing.     Reduce the impact on people caused by the disruption to	Flood Protection	New Flood Alleviation Schemes	<ul> <li>Continue to carry out feasibility studies to identify viable solutions.</li> <li>Continue to implement a prioritised programme of works of flood defence and culvert alleviation schemes.</li> <li>Continue to implement a prioritised programme of works of integrated surface water drainage schemes.</li> <li>Continue to implement a prioritised programme of works to separate surface water systems from combined sewer systems.</li> </ul>
	essential Infrastructure and services.  Improve recreation and public		Catchment Based Management	Look for opportunities to work with others through partnership arrangements.
	amenities.	Flood Preparedness	Flood Emergency Response	<ul> <li>We will continue to engage with other responsible bodies on identifying local flooding hotspots and co ordination of response procedures along with Blue Light responders.</li> <li>We will continue to prepare and engage with other responders on multi Agency flood emergency response plans to those areas at known flood risk, eg coastal flood response plans.</li> <li>We will continue to test emergency response plans through Multi Agency</li> </ul>

	T			T				
				'Exercising'.We will continue to work with Co responders in line with Flood Emergency Response "Best Practice Guidelines".				
				4 Stage Approach				
			Flood Warning and Forming suitable for NI	<ul> <li>Formal engagement with the Met Office in a 'partnering' approach to better inform the impact assessment of National Severe Weather Warnings for heavy rainfall. Ensuring adequate 'Informing' in relation to flood risk to enable responders and the public to be effective in dealing with flooding. Public dissemination of water level information. This includes the use of River level text warnings, where these are likely to be beneficial.</li> <li>Review and Development.</li> </ul>				
	Consider the impact of Climate Change	1		Rivers Agency is working with the other drainage agencies, the emergency services, local government, NIHE, Red Cross, Consumer Council, Met Office, etc,				
	<ul> <li>Under the Water Framework Directive, support the achievement of good ecological potential/status for water bodies.</li> <li>Reduce the risk of pollution.</li> <li>Avoid or mitigate impact on priority species and habitats.</li> <li>Avoid or mitigate impact on designated environmental areas, including those of cultural heritage importance.</li> </ul>		Community Engagement	to develop and establish a consistent approach to flood warning and informing activities across Northern Ireland.				
			Communication of Flood Risk	We will continue to engage with communities to facilitate the informing aspect of 'Flood Warning and Information' proposals.				
Environmen tal (including cultural				We will continue to update and improve flood risk information on the Flood Maps (NI).				
				We will continue to improve information on flooding on the NI Direct Website.     We will continue to work with NI Direct in the development of the Flooding Incident				
				Line (FIL).  Continue to consult and hold flood forums with stakeholders and others to make				
				them aware of their role and responsibilities in assessing and managing flood risk.  Seek to issue timely media messages to inform the Public of significant flooding				
				events.				
heritage)				A proposed scheme for grant aiding Individual Property Protection is currently being progressed. Eligibility will be assessed on the likelihood of future flooding and the				
			Individual Property Protection	frequency of past flooding events.  The introduction of such a scheme would be a significant step forward and be a key				
			Fiotection	'building block' in enhancing community resilience to flooding.				
				We will continue to carry out and contribute to post flood investigations to gather information and improve knowledge and action on future flood events.				
			Flood Recovery,	We will continue to work with Councils and local communities at flood risk in providing advice and information to aid recovery after a flood event.				
			Welfare and Insurance Issues	We will continue to engage and work with voluntary section organisations such as				
				the Red Cross in providing Welfare Support.  • We will continue to work with the insurance industry to assist them in introducing				
				"FloodRe" to NI to help address long term flood insurance affordability issues.				

# Appendix I

# Areas considered suitable for a programme of community engagement to deliver Flood Warning and Informing

	River Basin	Significant		
	District	Flood Risk Area	Description	Engagement
1	North East	Belfast	Clarawood Park area	
2	North East	Belfast	Stockmans Lane	
3	North East	Belfast	Finaghy Road North area	Ongoing
4	North East	Belfast	Gilnahirk Road / Kingsway Park area	
5	North East	Belfast	Greystown Avenue / Finton Gardens area	
6	North East	Newcastle	Bryansford Avenue / Shimna Road	
7	Neagh Bann	Antrim	Abbeyview and Alexandra Park	Ongoing
8	North East	Belfast	York Park / Pittsburg Street area	
9	North East	Belfast	Loopland Park area	
10	North East	Belfast	Montgomery Road	
11	Neagh Bann	Antrim	Riverside & Masserene Street	Ongoing
12	Neagh Bann	Lurgan	Westwood / Sperrin Drive	
13	Neagh Bann	Newry	Bridge Street / Cleary Crescent area	Ongoing
14	North West	Omagh	Town Centre	Ongoing
15	North East	Dundonald	Dunlady Park / Canberra Park area	
16	Neagh Bann	Lurgan	Knockramer Meadows / Silverwood Leaves	
17	Neagh Bann	Portadown	Park Road area	
18	Neagh Bann	Ballymena	Ballymoney Road	
19	Neagh Bann	Ballymena	Leighinmohr Avenue / Phoenix Fields	Ongoing
	Neagh Bann	Glengormley &		
20		Mallusk	Sandholme Park / Sandyknowes Park	

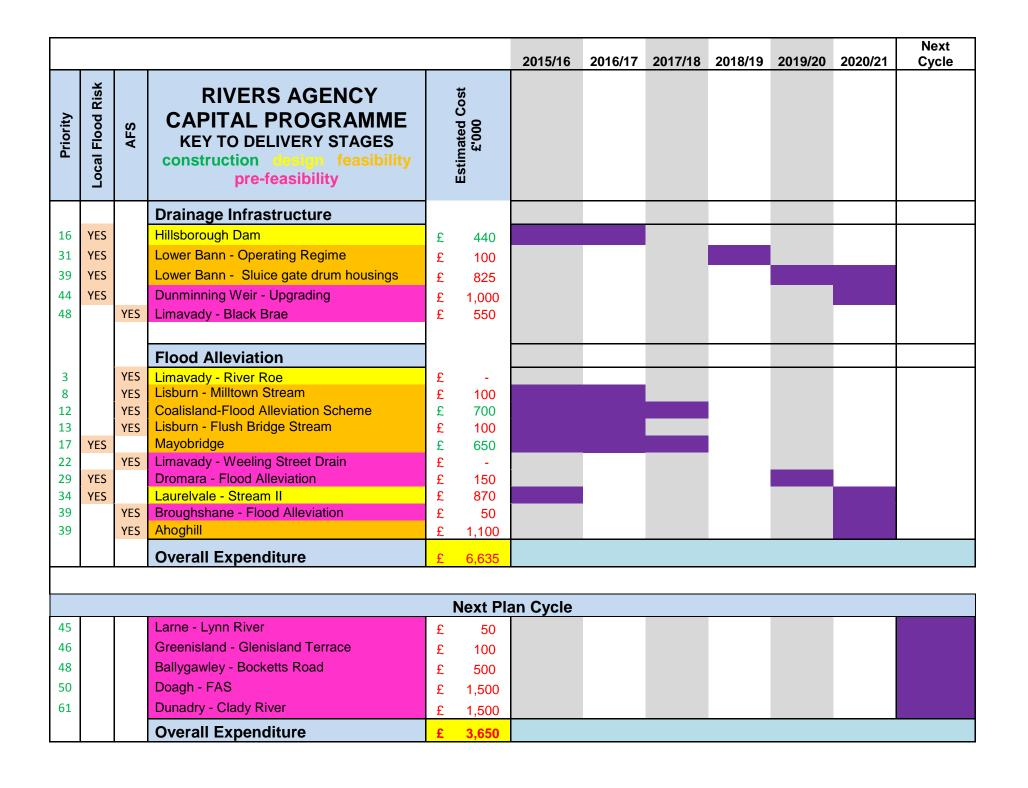
#### Existing RCRG Pilot Project Communities – 2014

	River Basin District	Flood Risk Area
1	North East	Sydenham
2	North East	Sicily Park
3	North West	Fintona
4	North West	Beragh
5	North East	Braniel / Whincroft
6	North East	Cregagh
7	Neagh Bann	Broughshane
8	Neagh Bann	Ahoghill
9	Neagh Bann	Coalisland
10	Neagh Bann	Banbridge

# Rivers Agency Capital Works Programme for Significant Flood Risk Areas 2015-2021

											Next
					2015/16	2016/17	2017/18	2018/19	2019/20	2020/21	Cycle
Priority	SFRA	RIVERS AGENCY CAPITAL PROGRAMME KEY TO DELIVERY STAGES construction design feasibility pre-feasibility		Estimated Cost £'000							
					£'000	£'000	£'000	£'000	£'000	£'000	
		Drainage Infrastructure									
		Small Capital Schemes	£	3,030							
1	NEDDD	Culvert Upgrading									
2	NERBD	Culvert Upgrading Kinnegar & Locksley Park	£	590							
3 6	NERBD NWRBD	Culvert Upgrading Taughmonagh Stream	£	1,400							
6	NBRBD	Omagh Hunter Crescent  Newry - Greenbank Upgrading	£	650 1,600							
10	NERBD			200							
38	NBRBD	Belfast - Shangarry Stream Lower Bann - Cutts Sluices	£	200 1,100							
		Flood Alleviation	~	1,100							
		Small Capital Schemes	£	1,800							
С	NERBD	Belfast - Culvert upgrading on the Knock & Loop	£	246							
С	NERBD	Rivers - Project Management  Belfast - Culvert upgrading on the Knock & Loop Rivers - Construction	£	4,393							
С	NERBD	Belfast - Flood Alleviation Works integrated with the Greenway Project - PHASE II	£	6,500							
3	NERBD	EBFAS - Glenbrook River	£	550							
9	NBRBD	Newry - Review of flood protection	£	3,000							
11	NERBD	Belfast - La Salle Stream Riverdale Park East	£	50							
13	NBRBD	Antrim - Holywell Burn - Tesco	£	150							
13	NERBD	Whiteabbey-Concrete Row	£	1,200							
17	NBRBD	Mallusk - Rogan Manor Belfast - Tidal	£	550							
21 22	NERBD NERBD	Belfast - Blackstaff Study	£	1,000							
22	NWRBD	Omagh - Review of flood protection	£	2,000 2,150							
25	NBRBD	Galgorm - Gallaghers Back Drainage	~	£							
		Newcastle - Shimna River Flood Alleviation		150							
27 29	NERBD NBRBD	Newry - Greenan Road	£	2,500 150							
32	NBRBD	Portadown Significant Flood Risk Area	£	100							
32	NBRBD	Bannbridge-Showgrounds Stream II	£	600							
34	NBRBD	Lurgan Significant Flood Risk Area	£	100							
36	NBRBD	Ballymena Significant Flood Risk Area	£	100							
36	NERBD	Carrickfergus & Kilroot Significant Flood Risk	£	100							
42	NWRBD	Londonderry Significant Flood Risk Area	£	100							
42	NBRBD	Antrim - Riverside	£	2,550							
	C	overall Expenditure 2015-2021	£	35,579							
			Nov	kt Plan Cycle 2	021-2027						
46	NWRBD	Strabane Significant Flood Risk Area		100	221-2021						
50	NERBD	Dundonald Significant Flood Risk Area	£	100 100							
50	NERBD	Banbridge Significant Flood Risk Area	£	100							
50	NERBD	Bangor Significant Flood Risk Area		100							
54	NBRBD	Muckamore	£								
50	NERBD	Newtownabby Significant Flood Risk Area	£	550							
50	NBRBD	Warrenpoint Significant Flood Risk Area	£	100							
50	NERBD	Downpatrick Significant Flood Risk Area	£	100							
59	NERBD	Carrickfergus - Sullatober Phase III	£	100							
59	NERBD	Belfast - Ashton Park	£	500							
60	NERBD	Newtownards Significant Flood Risk Area	£	500 100							
62	NBRBD	Antrim - Meadowside	£								
63	NERBD	Jordanstown - Greenisland Stream	£	500 1,000							
63	NERBD	Whiteabbey-Threemile water	£	500							
			£								
	Overall Expenditure 2015-2021			4,350							

# Rivers Agency Capital Works Programme for Areas of Further Study and Local Flooding Problems











ISBN 978-1-84807-589-4





